

+NOTICE!!

These documents have been scanned!

Do not place un-scanned documents beneath this notice!

Do not remove this notice from this file!

GPO Jacket No. 560-102
Print Order 61540
Rise Business Services, LLC
Job=AZ15 8/2/2019



Box Number= AZ15199



Claim Begin-End: AMC289500-AMC289528

1 Initial Receipt



AZ15199-5

AMC288506-AMC289500

UNITED STATES
DEPARTMENT OF THE INTERIOR
BUREAU OF LAND MANAGEMENT

RECEIPT AND ACCOUNTING ADVICE

NO. 2061962

WG/AZ

07/26/94

Subject: CLAIM MAINTENANCE FEE 1995 (368)

2 17 13

36,800.00

Applicant:

PHELPS DODGE MORENCI INC.
ATTN: GARY L. JONES ADM.
4521 U.S. HWY. 191
MORENCI, AZ. 85540-9795

SAME CK. # 30228596
Remitter: 602-865-4521

Assignor:

LEASE MANAGEMENT DATA									
<input type="checkbox"/> NEW <input type="checkbox"/> UPDATE <input type="checkbox"/> PAYMENT									
ORIGINAL SERIAL NO.	ASG.	TYPE	ST.	CTY.	FUND SYMBOL			ACRES/UNITS	RATE
AMC 67596, ET AL									
AMOUNT	ANV. DATE	EXP. DATE	BILL CYC.	S/C	DISTRICT	NEXT BILL	MISC. DATA	U of M	ACTUAL UNITS
ASSIGNMENT SERIAL NO.	ASG.	TYPE	ST.	CTY.	FUND SYMBOL			ACRES/UNITS	RATE
AMOUNT	ANV. DATE	EXP. DATE	BILL CYC.	S/C	DISTRICT	NEXT BILL	MISC. DATA	U of M	ACTUAL UNITS

APPLY REMITTANCE			
ACTION	FUND SYMBOL	CTY.	AMOUNT
FILING FEE			
RENTAL			
UNEARNED			
REFUND			
TOTAL			
AMOUNT DUE			

Remarks:

67544-51 67866-7 290501-5
 67553-62 67869 293492-8
 67596-7 67871 294346-50
 67600-19 67877-87 296318-25
 67623-34 67893-903 298849-60
 67637-42 101235-88 309596
 67654-6 101290-6 329087-63
 67738-51 267894
 67755-76 283327-46
 67778-81 289500-11
 67819-42 289512-22
 BY: 67844-61 DATE:

FOR MMS USE ONLY

Lease in Escrow?
 KGS?
 Auto Escalates?
 Auto Renew?
 Of Interest?
 Operating Rights?
 Operator
 Bond Filed?

BILLEE	FOREST REFUGE
NUMBER	
OCS SECTION	
CODE	

UNITED STATES
DEPARTMENT OF THE INTERIOR
BUREAU OF LAND MANAGEMENT

RECEIPT AND ACCOUNTING ADVICE

NO. 1479806

Subject: MINING CLAIMS (29)

MG/AZ OCT 13 88 0 5 12 1450

Applicant:

PHELPS DODGE CORP
BOX 187
MORENCI AZ 85540

*Entered in Comp 10/21/88
SR*

Remitter: SAME

Assignor:

LEASE MANAGEMENT DATA									
<input type="checkbox"/> NEW <input type="checkbox"/> UPDATE <input type="checkbox"/> PAYMENT									
ORIGINAL SERIAL NO.	ASG.	TYPE	ST.	CTY.	FUND SYMBOL			ACRES/UNITS	RATE
AMC 289500 THR 289528,					SEE ATTACHED				

AMOUNT	ANV. DATE	EXP. DATE	BILL CYC.	S/C	DISTRICT	NEXT BILL	MISC. DATA	U of M	ACTUAL UNITS

ASSIGNMENT SERIAL NO.	ASG.	TYPE	ST.	CTY.	FUND SYMBOL			ACRES/UNITS	RATE

AMOUNT	ANV. DATE	EXP. DATE	BILL CYC.	S/C	DISTRICT	NEXT BILL	MISC. DATA	U of M	ACTUAL UNITS

APPLY REMITTANCE			
ACTION	FUND SYMBOL	CTY.	AMOUNT
FILING FEE			
RENTAL			
UNEARNED			
REFUND			95.00
TOTAL			
AMOUNT DUE			

Remarks: *Some are relocations*
65-26E 24 claims void
65-27E
75-26E 19 Because of the PI

Watch For Range Changes throughout

BY: *[Signature]* DATE: 10-14-88

Lease in Escrow?
 KGS? Of Interest?
 Auto Escalates? Operating Rights?
 Auto Relief? Operator
 Bond Filed?

FOR MMS USE ONLY

BILLEE		<input checked="" type="checkbox"/> FOREST REFUGE
NUMBER		
OCS SECTION		
CODE		

NOTICE!!

These documents have been scanned!

Do not place un-scanned documents beneath this notice!

Do not remove this notice from this file!

GPO Jacket No. 560-102
Print Order 61540
Rise Business Services, LLC
Job=AZ15 8/2/2019



Box Number= AZ15199



Claim Begin-End: AMC289500-AMC289528

2 Correspondence



AZ15199-5

AMC288506-AMC289500

**NO
DOCUMENTS
FOUND**

**NO DOCUMENTS FOUND
NO DOCUMENTS FOUND**

NOTICE!!

These documents have been scanned!

Do not place un-scanned documents beneath this notice!

Do not remove this notice from this file!

GPO Jacket No. 560-102
Print Order 61540
Rise Business Services, LLC
Job=AZ15 8/2/2019



Box Number= AZ15199



Claim Begin-End: AMC289500-AMC289528

3 Transfers



AZ15199-5

AMC288506-AMC289500

**NO
DOCUMENTS
FOUND**

NO DOCUMENTS FOUND
NO DOCUMENTS FOUND

NOTICE!!

These documents have been scanned!

Do not place un-scanned documents beneath this notice!

Do not remove this notice from this file!

GPO Jacket No. 560-102
Print Order 61540
Rise Business Services, LLC
Job=AZ15 8/2/2019



Box Number= AZ15199



Claim Begin-End: AMC289500-AMC289528

4 Annual Filings



AZ15199-5

AMC288506-AMC289500

EXHIBIT A
LONE STAR MINING DISTRICT
 Graham County

RECEIVED
 BUREAU OF
 LAND MANAGEMENT
 JUN 15 9 20 AM '98
 STATE OF TEXAS
 PRODUCTION

[LODE (368)]

CLAIM NAME	BOOK & PAGE	Sec.	T	R	AMC NUMBER
A-1A	410 469	12	6S	26E	67596
Ace 1A	415 311	31	5S	27E	101235
Ace 2A	415 287	31	5S	27E	101236
Ace 3A	415 285	31	5S	27E	101237
Ace 4A	415 313	31	5S	27E	101238
Ace 5A	416 918	9	6S	27E	101239
Ace 6A	416 920	9	6S	27E	101240
Ace 7A	416 922	9	6S	27E	101241
Ace 8A	416 924	9	6S	27E	101242
Ace 9A	416 926	9	6S	27E	101243
Ace 10A	416 928	9	6S	27E	101244
Ace 11A	416 930	9	6S	27E	101245
Ace 12A	416 932	9	6S	27E	101246
Ace 13A	416 934	9	6S	27E	101247
Ace 14A	416 936	9	6S	27E	101248
Ace No. 15	324 264	9	6S	27E	101249
Ace No. 16	324 266	18	6S	27E	101250
Ace No. 17	324 268	17	6S	27E	101251
Ace 18A	410 355	18	6S	27E	101252
Ace 19A	414 31	14	6S	26E	101253
Ace 20A	414 33	14	6S	26E	101254
Ace No. 21	324 276	1	6S	26E	101255
Ace No. 22	324 278	1	6S	26E	101256
Ace No. 23	324 280	1	6S	26E	101257
Ace No. 24	324 282	1	6S	26E	101258
Ace No. 25	324 284	1	6S	26E	101259
Ace No. 26	324 286	1	6S	26E	101260
Ace No. 27	324 288	1	6S	26E	101261
Ace No. 28	324 290	1	6S	26E	101262
Ace No. 29	324 292	1	6S	26E	101263
Ace No. 30	324 294	1	6S	26E	101264
Ace No. 31	324 296	1	6S	26E	101265
Ace No. 32	324 298	6	6S	27E	101266
Ace No. 33	324 300	6	6S	27E	101267
Ace No. 34	324 302	6	6S	27E	101268
Ace No. 35	324 304	1	6S	26E	101269
Ace No. 36	324 306	1	6S	26E	101270
Ace No. 37	324 308	6	6S	27E	101271
Ace No. 38	324 310	6	6S	27E	101272
Ace No. 39	324 312	6	6S	27E	101273

ENTERED IN COMPUTER

SL 6/17/98

VERIFIED

6/17/98

40

CLAIM NAME BOOK & PAGE Sec. T R AMC NUMBER

Ace No. 40	324 314	6	6S	27E	101274
Ace No. 41	324 316	6	6S	27E	101275
Ace No. 42	324 318	6	6S	27E	101276
Ace No. 43	324 320	6	6S	27E	101277
Ace No. 44	324 322	6	6S	27E	101278
Ace No. 45	324 324	6	6S	27E	101279
Ace No. 46	324 326	6	6S	27E	101280
Ace No. 47	324 328	6	6S	27E	101281
Ace 48A	410 397	11	6S	26E	101282
Ace 49A	410 399	11	6S	26E	101283
Ace 50A	410 401	11	6S	26E	101284
Ace 51A	478 241	11	6S	26E	101285
Ace 52A	478 243	11	6S	26E	101286
Ace 53A	478 245	11	6S	26E	101287
Ace 54A	478 247	2	6S	26E	101288
Ace 55A	478 249	2	6S	26E	267894
Ace 56A	410 413	1	6S	26E	101290
Ace 57A	478 251	1	6S	26E	101291
Ace 58A	410 417	1	6S	26E	101292
Ace 59A	410 419	1	6S	26E	101293
Ace 60A	410 421	1	6S	26E	101294
Ace 61A	410 423	1	6S	26E	101295
Ace 62A	410 425	1	6S	26E	101296
Alpha 61A	420 29	20	6S	27E	67829
Alpha 62A	420 31	20	6S	27E	67830
Alpha 63A	420 33	20	6S	27E	67831
Alpha 64A	420 35	20	6S	27E	67832
Alpha 65A	420 37	20	6S	27E	67833
Alpha 66A	420 39	20	6S	27E	67834
Alpha 67A	420 41	20	6S	27E	67835
Alpha 68A	420 43	20	6S	27E	67836
Alpha #69	46 30	20	6S	27E	67837
Alpha #70	46 31	20	6S	27E	67838
Alpha #71	46 32	20	6S	27E	67839
Alpha #72	46 33	20	6S	27E	67840
Alpha #73	46 34	20	6S	27E	67841
Alpha #74	46 35	20	6S	27E	67842
Beta #61A	45 542	20	6S	27E	67844
Beta #62	45 543	20	6S	27E	67845
Beta #63A	45 544	20	6S	27E	67846
Beta #64	45 545	17	6S	27E	67847
Beta #65A	45 546	17	6S	27E	67848

RECEIVED
 OFFICE OF
 LABOR MANAGEMENT
 JUN 15 9 20 AM '99

(Handwritten initials)

ENTERED IN COMPUTER

LL 6/17/98

VERIFIED

- A2 - 6/19/98 *JC*

(Handwritten notes)

CLAIM NAME	BOOK & PAGE	Sec.	T	R	AMC NUMBER
Beta #66	45 547	17	6S	27E	67849
Beta #67A	45 548	17	6S	27E	67850
Beta #68	45 549	17	6S	27E	67851
Beta #69A	45 550	17	6S	27E	67852
Beta #70	45 551	17	6S	27E	67853
Beta #71	45 552	17	6S	27E	67854
Beta #72A	45 553	17	6S	27E	67855
Beta #73	45 554	17	6S	27E	67856
Beta #74A	45 555	17	6S	27E	67857
Beta #75	45 556	17	6S	27E	67858
Beta #76	45 557	17	6S	27E	67859
Beta #77	45 558	17	6S	27E	67860
Beta #78	45 559	17	6S	27E	67861
Beta 81R	410 357	18	6S	27E	289517
Beta 83A	410 359	18	6S	27E	67866
Beta 84A	410 361	18	6S	27E	67867
Beta 85R	410 363	18	6S	27E	289518
Beta 86A	410 365	18	6S	27E	67869
Beta 87R	410 367	18	6S	27E	289519
Beta 88A	410 369	18	6S	27E	67871
Beta 89R	410 371	18	6S	27E	289520
Beta 90R	410 373	18	6S	27E	289521
Beta 92R	410 375	18	6S	27E	289522
Beta 94	431 608	18	6S	27E	309596
Burgermeister-A	410 475	11	6S	26E	67597
Bush 17A	53 371	23	6S	26E	67600
Bush 18A	53 372	23	6S	26E	67601
Bush 19A	53 373	23	6S	26E	67602
Bush 20A	53 374	23	6S	26E	67603
Bush 21A	53 375	23	6S	26E	67604
Bush 22A	53 376	23	6S	26E	67605
Bush 23A	53 377	23	6S	26E	67606
Bush 24A	53 378	23	6S	26E	67607
Bush 25A	53 379	14	6S	26E	67608
Bush 26A	53 380	14	6S	26E	67609
Bush 27A	53 381	14	6S	26E	67610

RECEIVED
 BUREAU OF ENGINEERING
 MAR 15 9 20 AM '98

34

ENTERED IN COMPUTER

6/17/98

VERIFIED

- A3 - 2/25/98

CLAIM NAME	BOOK & PAGE	Sec.	T	R	AMC NUMBER
Bush 28A	53 382	14	6S	26E	67611
Bush 29A	53 383	14	6S	26E	67612
Bush 30A	53 384	14	6S	26E	67613
Bush 31A	53 385	14	6S	26E	67614
Bush 32A	53 386	14	6S	26E	67615
Bush 33A	53 387	14	6S	26E	67616
Bush 34A	53 388	14	6S	26E	67617
Bush 35A	53 389	14	6S	26E	67618
Bush 36A	53 390	14	6S	26E	67619
Con. Metals No. 6R	411 241	12	6S	26E	290504
Con. Metals No. 7R	411 243	12	6S	26E	290505
Con. Metals No. 8A	410 433	12	6S	26E	67623
Con. Metals No. 9A	410 435	12	6S	26E	67624
Con. Metals No. 10A	410 437	12	6S	26E	67625
Con. Metals No. 11A	410 439	12	6S	26E	67626
Con. Metals No. 12A	410 441	12	6S	26E	67627
Con. Metals No. 15A	410 443	12	6S	26E	67628
Con. Metals No. 16A	410 445	12	6S	26E	67629
Con. Metals No. 17A	410 447	12	6S	26E	67630
Con. Metals No. 18A	410 449	12	6S	26E	67631
Con. Metals No. 20A	410 451	12	6S	26E	67633
Coors A	410 471	12	6S	26E	67634
Delta No. 54	47 574	9	6S	27E	67738
Delta No. 55	51 469	9	6S	27E	67739
Delta No. 56	51 470	9	6S	27E	67740
Delta No. 57	46 185	16	6S	27E	67741
Delta No. 58	46 186	9	6S	27E	67742
Delta No. 59	46 187	16	6S	27E	67743
Delta No. 60	46 188	9	6S	27E	67744
Delta No. 61	46 189	9	6S	27E	67745
Delta 62	46 190	9	6S	27E	67746
Delta No. 63	51 468	9	6S	27E	67747
Delta No. 65	51 466	9	6S	27E	67748
Delta No. 67	51 467	9	6S	27E	67749
Epsilon No. 51	51 38	9	6S	27E	67750
Epsilon No. 52	51 39	9	6S	27E	67751
Gamma No. 83R	410 345	18	6S	27E	289512
Gamma No. 85R	410 347	18	6S	27E	289513
Gamma No. 87R	410 349	7	6S	27E	289514

RECEIVED
BUREAU OF
LAND MANAGEMENT
JUN 15 9 29 AM '98

39

Lucy
39

40
K5

ENTERED IN COMPUTER

[Signature] 6/17/98

- A4 -

VERIFIED

4/19/98 *[Signature]*

CLAIM NAME	BOOK & PAGE	Sec.	T	R	AMC NUMBER
Gamma No. 89R	410 351	7	6S	27E	289515
Gamma No. 91R	410 353	7	6S	27E	289516
Gamma #63	47 519	17	6S	27E	67877
Gamma #65	45 472	17	6S	27E	67878
Gamma #66	45 473	17	6S	27E	67879
Gamma #67	45 474	17	6S	27E	67880
Gamma #68	45 475	17	6S	27E	67881
Gamma #69	45 476	17	6S	27E	67882
Gamma #70	45 477	17	6S	27E	67883
Gamma No. 71	51 454	17	6S	27E	67884
Gamma No. 72	51 455	17	6S	27E	67885
Gamma #73	45 480	17	6S	27E	67886
Gamma #74	45 481	17	6S	27E	67887
Garoga 4A	416 948	3	6S	27E	67755
Garoga 5A	416 950	3	6S	27E	67756
Garoga 6A	416 952	3	6S	27E	67757
Garoga 7A	416 954	3	6S	27E	67758
Garoga 8A	416 956	9	6S	27E	67759
Garoga 9A	416 958	9	6S	27E	67760
Garoga 10A	416 960	9	6S	27E	67761
Garoga 11A	416 962	9	6S	27E	67762
Garoga 12A	416 964	9	6S	27E	67763
Garoga 13A	416 966	10	6S	27E	67764
Garoga 14A	416 968	10	6S	27E	67765
Garoga 15A	416 970	10	6S	27E	67766
Garoga 16A	416 972	10	6S	27E	67767
Garoga #17	46 60	9	6S	27E	67768
Garoga #18	46 59	9	6S	27E	67769
Garoga #19	46 58	9	6S	27E	67770
Garoga #20	46 57	9	6S	27E	67771
Garoga #21	46 56	10	6S	27E	67772
Garoga #22	46 55	10	6S	27E	67773
Garoga #23	46 54	10	6S	27E	67774
Garoga #24	46 53	10	6S	27E	67775
Garoga #25	46 52	10	6S	27E	67776
Griesdieck A	410 473	12	6S	26E	67637
Ironwood A	410 453	12	6S	26E	67638
Ithaca No. 9A	410 455	12	6S	26E	67639
Ithaca No. 12A	410 457	12	6S	26E	67640
Ithaca No. 15A	410 459	12	6S	26E	67641
Ithaca No. 20A	410 461	12	6S	26E	67642

RECEIVED
BUREAU OF
LAND MANAGEMENT
JUN 15 9 21 AM '99

41

4
L
42
B

ENTERED IN COMPUTER
117 100

VERIFIED
6/19/99

CLAIM NAME	BOOK & PAGE	Sec.	T	R	AMC NUMBER
Jinks No. 3	50 124	17	6S	27E	67893
Jinks No. 4	50 125	17	6S	27E	67894
Jinks No. 5	50 126	20	6S	27E	67895
Jinks No. 6	50 127	20	6S	27E	67896
Jinks No. 22A	410 341	18	6S	27E	67897
Jinks No. 23A	410 343	18	6S	27E	67898
Jinks No. 24	50 145	17	6S	27E	67899
Jinks No. 25	50 146	17	6S	27E	67900
Jinks No. 26	50 147	17	6S	27E	67901
Jinks No. 27	83 126	17	6S	27E	67902
Jinks No. 36	81 469	9	6S	27E	67778
Jinks No. 37	83 128	16	6S	27E	67779
Juanita A	410 333	7	6S	27E	67903
Knob Hill No. 20R	411 235	12	6S	26E	290501
Knob Hill No. 22R	411 237	12	6S	26E	290502
Lulu Belle R	411 239	12	6S	26E	290503
LS-1	405 418	33	5S	27E	283327
LS-2	405 420	33	5S	27E	283328
LS-3	405 422	33	5S	27E	283329
LS-4	405 424	33	5S	27E	283330
LS-5	405 426	33	5S	27E	283331
LS-6	405 428	33	5S	27E	283332
LS-7	405 430	33	5S	27E	283333
LS-8	405 432	33	5S	27E	283334
LS-9	405 434	33	5S	27E	283335
LS-10	405 436	33	5S	27E	283336
LS-11	405 438	33	5S	27E	283337
LS-12	405 440	33	5S	27E	283338
LS-13	405 442	33	5S	27E	283339
LS-14	405 444	33	5S	27E	283340
LS-15	405 446	33	5S	27E	283341
LS-16	405 448	33	5S	27E	283342
LS-17	405 450	3	6S	27E	283343
LS-18	405 452	3	6S	27E	283344
LS-19	405 454	3	6S	27E	283345
LS-20	405 456	3	6S	27E	283346
LS-21	410 379	12	6S	26E	289500
LS-22	410 381	11	6S	26E	289501
LS-23	410 383	12	6S	26E	289502
LS-24	410 385	11	6S	26E	289503

RECEIVED
BUREAU OF
LAND MANAGEMENT
MAY 15 9 21 AM '99

40

40
15

ENTERED IN COMPUTER

6/17/98

VERIFIED

4/19/98

CLAIM NAME	BOOK & PAGE	Sec.	T	R	AMC NUMBER
LS-25	410 387	12	6S	26E	289504
LS-26	410 389	12	6S	26E	289505
LS-27	410 391	7	6S	27E	289506
LS-28	410 393	18	6S	27E	289507
LS-29	410 395	1	6S	26E	289508
LS-30	414 39	23	6S	26E	293492
LS-31	414 41	23	6S	26E	293493
LS-32	414 43	23	6S	26E	293494
LS-33	414 45	23	6S	26E	293495
LS-34	414 47	14	6S	26E	293496
LS-35	414 49	14	6S	26E	293497
LS-36	414 51	14	6S	26E	293498
LS-37	415 297	31	5S	27E	294346
LS-38	415 307	31	5S	27E	294347
LS-39	415 305	31	5S	27E	294348
LS-40	415 319	31	5S	27E	294349
LS-41	415 303	31	5S	27E	294350
LS-42	416 902	10	6S	27E	296318
LS-43	416 904	9	6S	27E	296319
LS-44	416 906	10	6S	27E	296320
LS-45	416 908	9	6S	27E	296321
LS-46	416 910	9	6S	27E	296322
LS-47	416 912	9	6S	27E	296323
LS-48	416 914	9	6S	27E	296324
LS-49	416 916	9	6S	27E	296325
LS-50	419 992	17	6S	27E	298849
LS-51	419 994	17	6S	27E	298850
LS-52	419 996	17	6S	27E	298851
LS-53	419 998	20	6S	27E	298852
LS-54	420 1	20	6S	27E	298853
LS-55	420 3	20	6S	27E	298854
LS-56	420 5	20	6S	27E	298855
LS-57	420 7	20	6S	27E	298856
LS-58	420 9	17	6S	27E	298857
LS-59	420 11	17	6S	27E	298858
LS-60	420 13	17	6S	27E	298859
LS-61	420 45	6	6S	27E	298860
LS-62	471 421	18	6S	27E	329037
LS-63	471 423	18	6S	27E	329038
LS-64	471 425	18	6S	27E	329039
LS-65	471 427	18	6S	27E	329040

RECEIVED
 BUREAU OF
 LAND MANAGEMENT
 JUN 15 9 21 AM '98

41

42
 45

ENTERED IN COMPUTER

6/17/98

VERIFIED

6/19/98

CLAIM NAME	BOOK & PAGE	Sec.	T	R	AMC NUMBER
LS-66	471 429	18	6S	27E	329041
LS-67	471 431	18	6S	27E	329042
LS-68	471 433	12	6S	26E	329043
LS-69	471 435	12	6S	26E	329044
LS-70	471 437	12	6S	26E	329045
LS-71	471 439	12	6S	26E	329046
LS-72	471 441	12	6S	26E	329047
LS-73	471 443	12	6S	26E	329048
LS-74	471 445	12	6S	26E	329049
LS-75	471 447	12	6S	26E	329050
LS-76	471 449	12	6S	26E	329051
LS-77	471 451	12	6S	26E	329052
LS-78	471 453	12	6S	26E	329053
LS-79	471 455	12	6S	26E	329054
LS-80	471 457	1	6S	26E	329055
LS-81	471 459	1	6S	26E	329056
LS-82	471 461	1	6S	26E	329057
LS-83	471 463	1	6S	26E	329058
LS-84	471 465	12	6S	26E	329059
LS-85	471 467	12	6S	26E	329060
LS-86	471 469	12	6S	26E	329061
LS-87A	478 253	12	6S	26E	329062
LS-88	471 473	12	6S	26E	329063
Mesquite A	410 427	12	6S	26E	67654
Oso Ensenada #3	45 323	4	6S	27E	67780
Oso Ensenada #4	45 324	3	6S	27E	67781
Oso Ensenada #5	45 325	4	6S	27E	67782
Oso Ensenada #6	45 326	3	6S	27E	67783
Oso Ensenada #7	45 327	4	6S	27E	67784
Oso Ensenada #8	45 328	3	6S	27E	67785
Oso Ensenada #9	45 329	4	6S	27E	67786
Oso Ensenada #10	45 330	3	6S	27E	67787
Oso Ensenada #11	45 331	4	6S	27E	67788
Oso Ensenada #12	45 332	3	6S	27E	67789
Oso Ensenada #13	45 333	4	6S	27E	67790
Oso Ensenada #14	45 334	3	6S	27E	67791
Oso Ensenada #15	45 335	4	6S	27E	67792
Oso Ensenada #16	45 336	3	6S	27E	67793
Pabst A	414 37	14	6S	26E	67655
Pond #1	45 303	33	5S	27E	67794
Pond #2	45 304	33	5S	27E	67795
Pond #3	45 305	33	5S	27E	67796

RECEIVED
BUREAU OF
LAND MANAGEMENT
JUN 15 9 21 AM '98

42

u2
45

ENTERED IN COMPUTER

- A8 -

VERIFIED
6/25/98

CLAIM NAME	BOOK & PAGE	Sec.	T	R	AMC NUMBER
Pond #4	45 306	33	5S	27E	67797
Pond #5	45 307	33	5S	27E	67798
Pond #6	45 308	33	5S	27E	67799
Pond #7	45 309	33	5S	27E	67800
Pond #8	45 310	33	5S	27E	67801
Pond #9	45 311	33	5S	27E	67802
Pond #10	45 312	33	5S	27E	67803
Pond #11	45 313	33	5S	27E	67804
Pond #12	45 314	33	5S	27E	67805
Pond #13	45 315	33	5S	27E	67806
Pond #14	45 316	33	5S	27E	67807
Pond #15	45 317	33	5S	27E	67808
Pond #16	45 318	33	5S	27E	67809
Pond #17	45 319	33	5S	27E	67810
Pond #18	45 320	33	5S	27E	67811
Round Ridge 1R	410 335	18	6S	27E	289509
Round Ridge 2R	410 337	18	6S	27E	289510
Round Ridge 3R	410 339	18	6S	27E	289511
Scalper 7A	416 938	8	6S	27E	67819
Scalper #8	40 344	9	6S	27E	67820
Scalper 9A	416 940	9	6S	27E	67821
Scalper #10	40 346	9	6S	27E	67822
Scalper 11A	416 942	9	6S	27E	67823
Scalper #12	40 348	9	6S	27E	67824
Scalper 13A	416 944	9	6S	27E	67825
Scalper #14	40 350	9	6S	27E	67826
Scalper 15A	416 946	9	6S	27E	67827
Scalper #16	40 352	9	6S	27E	67828
Schlitz A	414 35	14	6S	26E	67656
Senorbac 17A	415 291	31	5S	27E	67544
Senorbac 18A	415 289	31	5S	27E	67545
Senorbac 19A	415 281	31	5S	27E	67546
Senorbac 20A	415 283	31	5S	27E	67547
Senorbac 21A	415 293	31	5S	27E	67548
Senorbac 22A	415 295	31	5S	27E	67549
Senorbac 23A	415 299	31	5S	27E	67550
Senorbac 24A	415 301	31	5S	27E	67551
Senorbac 26A	415 323	31	5S	27E	67553
Senorbac 27A	415 325	31	5S	27E	67554
Senorbac 28A	415 321	31	5S	27E	67555
Senorbac 29A	415 315	31	5S	27E	67556

RECEIVED
BUREAU OF
LAND MANAGEMENT
JUN 15 9 21 AM '98

411

415

ENTERED IN COMPUTER

6/17/98

- A9 -

VERIFIED
6/29/98

CLAIM NAME	BOOK & PAGE	Sec.	T	R	AMC NUMBER
Senorbac 30A	415 317	31	5S	27E	67557
Senorbac 31A	415 329	31	5S	27E	67558
Senorbac 32A	415 327	31	5S	27E	67559
Senorbac 34A	415 331	31	5S	27E	67560
Senorbac 35A	415 333	31	5S	27E	67561
Senorbac 36A	415 309	32	5S	27E	67562

[Handwritten signature]

VERIFIED
6/19/98 ✓

ASSISTANT
STATE CLERK
PROBATE DIVISION

JUN 15 9 21 AM '98

RECEIVED
BUREAU OF
LAND MANAGEMENT

②

ENTERED IN COMPUTER

✓ 6/17/98

EXHIBIT B
LONE STAR MINING DISTRICT
 Graham County

RECEIVED
 BUREAU OF
 LAND MANAGEMENT
 JUN 15 9 21 AM '98
 DIRECTOR
 STATE OFFICE
 PHOENIX, ARIZONA

[LODE (210)]

CLAIM NAME	BOOK & PAGE	Sec.	T	R	AMC NUMBER
M1	448 441	15	6S	27E	321860
M2	448 443	15	6S	27E	321861
M3	448 445	15	6S	27E	321862
M4	448 447	15	6S	27E	321863
M5	448 449	15	6S	27E	321864
M6	448 451	15	6S	27E	321865
M7	448 453	15	6S	27E	321866
M8	448 455	15	6S	27E	321867
M9	448 457	15	6S	27E	321868
M10	448 459	15	6S	27E	321869
M11	448 461	15	6S	27E	321870
M12	448 463	15	6S	27E	321871
M13	448 465	15	6S	27E	321872
M14	448 467	15	6S	27E	321873
M15	448 469	15	6S	27E	321874
M16	448 471	15	6S	27E	321875
M17	448 473	15	6S	27E	321876
M18	448 475	15	6S	27E	321877
M19	463 593	15	6S	27E	326843
M20	463 595	15	6S	27E	326844
M21	463 597	15	6S	27E	326845
M22	463 599	15	6S	27E	326846
M23	463 601	14	6S	27E	326847
M24	463 603	14	6S	27E	326848
M25	463 605	14	6S	27E	326849
M26	463 607	14	6S	27E	326850
M27	463 609	14	6S	27E	326851
M28	463 611	14	6S	27E	326852
M29	463 613	14	6S	27E	326853
M30	463 615	14	6S	27E	326854
M31	463 617	14	6S	27E	326855
M32	463 619	14	6S	27E	326857
M33	463 621	14	6S	27E	326858
M34	463 623	14	6S	27E	326859
M35	463 625	14	6S	27E	326860
M36	463 627	14	6S	27E	326861
M37	448 477	10	6S	27E	321878
M38	448 479	10	6S	27E	321879

38

ENTERED IN COMPUTER
A 6/17/98

VERIFIED
6/19/98

CLAIM NAME	BOOK & PAGE	Sec.	T	R	AMC NUMBER
M39	448 481	15	6S	27E	321880
M40	448 483	15	6S	27E	321881
M41	448 485	15	6S	27E	321882
M42	448 487	15	6S	27E	321883
M43	448 489	15	6S	27E	321884
M44	448 491	15	6S	27E	321885
M45	448 493	15	6S	27E	321886
M46	448 495	15	6S	27E	321887
M47	448 497	15	6S	27E	321888
M48	448 499	15	6S	27E	321889
M49	448 501	15	6S	27E	321890
M50	448 503	15	6S	27E	321891
M51	448 505	15	6S	27E	321892
M52	448 507	15	6S	27E	321893
M53	448 509	15	6S	27E	321894
M54	448 511	15	6S	27E	321895
M55	463 629	15	6S	27E	326856
M56	452 54	11	6S	27E	324229
M57	463 631	15	6S	27E	326862
M58	452 56	11	6S	27E	324230
M59	463 633	14	6S	27E	326863
M60	452 58	11	6S	27E	324231
M61	463 635	14	6S	27E	326864
M62	452 60	11	6S	27E	324232
M63	463 637	14	6S	27E	326865
M64	452 62	11	6S	27E	324233
M65	463 639	14	6S	27E	326866
M66	452 64	11	6S	27E	324234
M67	463 641	14	6S	27E	326867
M68	452 66	11	6S	27E	324235
M69	463 643	14	6S	27E	326868

RECEIVED
 BUREAU OF
 LAND MANAGEMENT
 JUN 15 9 21 AM '98

31

[Handwritten signature]

32

ENTERED IN COMPUTER
6/17/98

VERIFIED
6/19/98

CLAIM NAME	BOOK & PAGE	Sec.	T	R	AMC NUMBER
M70	452 68	11	6S	27E	324236
M71	463 645	14	6S	27E	326869
M72	452 70	11	6S	27E	324237
M73	448 513	10	6S	27E	321896
M74	448 515	10	6S	27E	321897
M76	448 519	10	6S	27E	321899
M75	448 517	10	6S	27E	321898
M77	448 521	10	6S	27E	321900
M78	448 523	10	6S	27E	321901
M79	448 525	10	6S	27E	321902
M80	448 527	10	6S	27E	321903
M81	448 529	10	6S	27E	321904
M82	448 531	10	6S	27E	321905
M83	448 533	10	6S	27E	321906
M84	448 535	10	6S	27E	321907
M85	448 537	10	6S	27E	321908
M86	448 539	10	6S	27E	321909
M87	448 541	11	6S	27E	321910
M88	448 543	11	6S	27E	321911
M89	448 545	11	6S	27E	321912
M90	448 547	11	6S	27E	321913
M91	448 549	11	6S	27E	321914
M92	448 551	11	6S	27E	321915
M93	448 553	11	6S	27E	321916
M94	448 555	11	6S	27E	321917
M95	448 557	11	6S	27E	321918
M96	448 559	11	6S	27E	321919
M97	448 561	11	6S	27E	321920
M98	448 563	11	6S	27E	321921
M99	448 565	11	6S	27E	321922
M100	448 567	11	6S	27E	321923
M101	448 569	11	6S	27E	321924
M102	448 571	11	6S	27E	321925
M103	448 573	11	6S	27E	321926
M104	448 575	11	6S	27E	321927
M105	448 577	10	6S	27E	321928
M106	448 579	10	6S	27E	321929
M107	448 581	10	6S	27E	321930
M108	448 583	10	6S	27E	321931
M109	448 585	10	6S	27E	321932
M110	448 587	11	6S	27E	321933
M111	448 589	11	6S	27E	321934
M112	448 591	11	6S	27E	321935

RECEIVED
BUREAU OF
LAND MANAGEMENT
JUN 25 9 21 AM '98

ENTERED IN COMPUTER
6/11/98

VERIFIED
6/19/98

43
43
45

CLAIM NAME	BOOK & PAGE	Sec.	T	R	AMC NUMBER
M113	448 593	11	6S	27E	321936
M114	448 595	11	6S	27E	321937
M115	448 597	11	6S	27E	321938
M116	448 599	11	6S	27E	321939
M117	448 601	11	6S	27E	321940
M118	448 603	11	6S	27E	321941
M119	448 605	10	6S	27E	321942
M120	448 607	10	6S	27E	321943
M121	448 609	11	6S	27E	321944
M122	448 611	11	6S	27E	321945
M123	448 613	11	6S	27E	321946
M124	448 615	11	6S	27E	321947
M125	448 617	9	6S	27E	321948
M126	448 619	9	6S	27E	321949
M145	463 647	22	6S	27E	326870
M146	463 649	22	6S	27E	326871
M147	463 651	22	6S	27E	326872
M148	463 653	22	6S	27E	326873
M149	463 655	22	6S	27E	326874
M150	463 657	22	6S	27E	326875
M151	463 659	22	6S	27E	326876
M152	463 661	22	6S	27E	326877
M153	463 663	22	6S	27E	326878
M154	463 665	22	6S	27E	326879
M155	463 667	22	6S	27E	326880
M156	463 669	22	6S	27E	326881
M157	463 671	22	6S	27E	326882
M158	463 673	22	6S	27E	326883
M159	463 675	22	6S	27E	326884
M160	463 677	22	6S	27E	326885
M161	463 679	22	6S	27E	326886
M162	463 681	22	6S	27E	326887
M163	463 683	23	6S	27E	326888
M164	463 685	23	6S	27E	326889
M165	463 687	23	6S	27E	326890
M166	463 689	23	6S	27E	326891
M167	463 691	23	6S	27E	326892
M168	463 693	23	6S	27E	326893
M169	463 695	23	6S	27E	326894
M170	463 697	23	6S	27E	326895
M171	463 699	23	6S	27E	326896
M172	463 701	23	6S	27E	326897
M173	463 703	23	6S	27E	326898
M174	463 705	23	6S	27E	326899
M175	463 707	23	6S	27E	326900

RECEIVED
BUREAU OF
LAND MANAGEMENT
JUN 15 9 21 AM '99

45

45

44
K3

ENTERED IN COMPUTER
6/17/98

- B4 -

VERIFIED
6/19/98

CLAIM NAME	BOOK & PAGE	Sec.	T	R	AMC NUMBER
M176	463 709	23	6S	27E	326901
M177	463 711	23	6S	27E	326902
M178	463 713	23	6S	27E	326903
M188	463 715	22	6S	27E	326904
M189	463 717	22	6S	27E	326905
M190	463 719	22	6S	27E	326906
M191	463 721	22	6S	27E	326907
M192	463 723	22	6S	27E	326908
M193	463 725	22	6S	27E	326909
M194	463 727	22	6S	27E	326910
M195	463 729	22	6S	27E	326911
M196	463 731	22	6S	27E	326912
M197	463 733	22	6S	27E	326913
M199	463 735	22	6S	27E	326914
M200	463 737	22	6S	27E	326915
M201	463 739	22	6S	27E	326916
M202	463 741	22	6S	27E	326917
M203	463 743	22	6S	27E	326918
M204	463 745	22	6S	27E	326919
M205	463 747	22	6S	27E	326920
M206	463 749	22	6S	27E	326921
M207	488 141	21	6S	27E	333390
M208	488 143	21	6S	27E	333391
M209	488 145	21	6S	27E	333392
M210	488 147	21	6S	27E	333393
M211	488 149	21	6S	27E	333394
M212	488 151	21	6S	27E	333395
M213	488 153	21	6S	27E	333396
M214	488 155	21	6S	27E	333397
M215	488 157	21	6S	27E	333398
M216	488 159	21	6S	27E	333399
M217	488 161	21	6S	27E	333400
M218	488 163	21	6S	27E	333401
M219	488 165	21	6S	27E	333402
M220	488 167	21	6S	27E	333403
M221	488 169	21	6S	27E	333404
M222	488 171	21	6S	27E	333405
M223	488 173	21	6S	27E	333406
M224	488 175	21	6S	27E	333407
M225	488 177	21	6S	27E	333408
M226	488 179	21	6S	27E	333409
M227	488 181	21	6S	27E	333410
M228	488 183	21	6S	27E	333411

RECEIVED
BUREAU OF
LAND MANAGEMENT
APR 15 9 21 AM '98

43

43 15

ENTERED IN COMPUTER
11-198

VERIFIED
4/19/98

CLAIM NAME	BOOK & PAGE	Sec.	T	R	AMC NUMBER
M229	488 185	21	6S	27E	333412
M230	488 187	21	6S	27E	333413
M231	488 189	21	6S	27E	333414
M232	488 191	21	6S	27E	333415
M233	488 193	21	6S	27E	333416
M234	488 195	21	6S	27E	333417
M235	488 197	21	6S	27E	333418
M236	488 199	16	6S	27E	333419
M237	488 201	16	6S	27E	333420
M238	488 203	16	6S	27E	333421

Handwritten initials and scribbles

RECEIVED
 BUREAU OF
 LAND MANAGEMENT
 JUN 15 9 21 AM '99
 ARIZONA
 STATE OF ARIZONA
 PHOENIX, ARIZONA

(Handwritten circled number 2)

VERIFIED
4/19/98

ENTERED IN COMPLETE
6/17/98

EXHIBIT C
LONE STAR MINING DISTRICT
 Graham County

RECEIVED
 BUREAU OF
 LAND MANAGEMENT
 JUN 15 9 21 AM '98
 PHOENIX, ARIZONA

[LODE (81)]

CLAIM NAME	BOOK & PAGE	Sec.	T	R	AMC NUMBER
Mas No. 9	249 269	27	6S	26E	67657
Mas No. 10	249 270	27	6S	26E	67658
Mas No. 11	249 271	27	6S	26E	67659
Mas No. 12	249 272	27	6S	26E	67660
Mas No. 13	249 273	27	6S	26E	67661
Mas No. 14	249 274	27	6S	26E	67662
Mas No. 15	249 275	27	6S	26E	67663
Mas No. 16	249 276	27	6S	26E	67664
Mas No. 17	249 277	27	6S	26E	67665
Mas No. 18	249 278	27	6S	26E	67666
Mas No. 19	249 279	34	6S	26E	67667
Mas No. 20	249 280	34	6S	26E	67668
Mas No. 21	249 281	34	6S	26E	67669
Mas No. 22	249 282	34	6S	26E	67670
Mas No. 23	249 283	34	6S	26E	67671
Mas No. 24	249 284	34	6S	26E	67672
Mas No. 25	249 285	34	6S	26E	67673
Mas No. 26	249 286	34	6S	26E	67674
Mas No. 27	249 287	34	6S	26E	67675
Mas No. 28	249 288	34	6S	26E	67676
Mas No. 29	249 289	34	6S	26E	67677
Mas No. 30	249 290	34	6S	26E	67678
Mas No. 31	249 291	34	6S	26E	67679
Mas No. 32	249 292	34	6S	26E	67680
Mas No. 33	249 293	34	6S	26E	67681
Mas No. 34	249 294	34	6S	26E	67682
Mas No. 35	249 295	34	6S	26E	67683
Mas No. 36	249 296	34	6S	26E	67684
Mas No. 45	249 297	27	6S	26E	67685
Mas No. 46	249 298	27	6S	26E	67686
Mas No. 47	249 299	27	6S	26E	67687
Mas No. 48	249 300	27	6S	26E	67688
Mas No. 49	249 301	27	6S	26E	67689
Mas No. 50	249 302	27	6S	26E	67690
Mas No. 51	249 303	27	6S	26E	67691
Mas No. 52	249 304	27	6S	26E	67692
Mas No. 53	249 305	27	6S	26E	67693
Mas No. 54	249 306	27	6S	26E	67694
Mas No. 55	249 307	27	6S	26E	67695
Mas No. 56	249 308	27	6S	26E	67696

ENTERED IN COMPUTER

VERIFIED
 4/19/98

40
 KS

CLAIM NAME	BOOK & PAGE	Sec.	T	R	AMOUNT	NUMBER
Mas No. 57	249 309	27	6S	26E		67697
Mas No. 58	249 310	27	6S	26E		67698
Mas No. 59	249 311	27	6S	26E		67699
Mas No. 60	249 312	27	6S	26E		67700
Mas No. 61	249 313	27	6S	26E		67701
Mas No. 62	249 314	27	6S	26E		67702
Mas No. 63	249 315	27	6S	26E		67703
Mas No. 64	249 316	27	6S	26E		67704
Mas No. 65	249 317	27	6S	26E		67705
Mas No. 66	249 318	27	6S	26E		67706
Mas No. 67	249 319	27	6S	26E		67707
Mas No. 68	249 320	27	6S	26E		67708
Mas No. 69	249 321	27	6S	26E		67709
Mas No. 70	249 322	27	6S	26E		67710
Mas No. 71	249 323	27	6S	26E		67711
Mas No. 72	249 324	34	6S	26E		67712
Mas No. 73	249 325	28	6S	26E		67713
Mas No. 74	249 326	28	6S	26E		67714
Mas No. 75	249 327	28	6S	26E		67715
Mas No. 76	249 328	28	6S	26E		67716
Mas No. 77	249 329	28	6S	26E		67717
Mas No. 78	249 330	28	6S	26E		67718
Mas No. 79	249 331	28	6S	26E		67719
Mas No. 80	249 332	28	6S	26E		67720
Mas No. 81	249 333	28	6S	26E		67721
Mas No. 82	249 334	28	6S	26E		67722
Mas No. 83	249 335	33	6S	26E		67723
Mas No. 84	249 336	33	6S	26E		67724
Mas No. 85	249 337	33	6S	26E		67725
Mas No. 86	249 338	33	6S	26E		67726
Mas No. 87	249 339	33	6S	26E		67727
Mas No. 88	249 340	33	6S	26E		67728
Mas No. 89	249 341	33	6S	26E		67729
Mas No. 90	249 342	33	6S	26E		67730
Mas No. 91	249 343	33	6S	26E		67731
Mas No. 92	249 344	33	6S	26E		67732
Mas No. 93	249 345	33	6S	26E		67733
Mas No. 94	249 346	33	6S	26E		67734
Mas No. 96	249 348	33	6S	26E		67735
Mas No. 98	249 349	33	6S	26E		67736
Mas No. 100	249 350	33	6S	26E		67737

RECEIVED
 BUREAU OF REVENUE
 JUN 15 1998
 ARIZONA
 STATE OFFICE

ENTERED IN COMPUTER

L 6/17/98

- C2 -

VERIFIED

4/19/98 *S*

41
13

UNITED STATES
DEPARTMENT OF THE INTERIOR
BUREAU OF LAND MANAGEMENT

RECEIPT AND ACCOUNTING ADVICE

NO. 2389358 04

LM/AZ 06/16/98

Subject: CLAIM MAINTENANCE FEE 1999 - 659 2 16 13 65,900.00

Applicant:
PHELPS DODGE
4521 U S HIGHWAY 191
MORENCI AZ 85540-9795

Remitter: CK 30281355
520 865-4521

Assignor:

EASE MANAGEMENT DATA NEW UPDATE PAYMENT

ORIGINAL SERIAL NO.	ASG.	TYPE	ST.	CTY.	FUND SYMBOL	ACRES/UNITS	RATE
57596. ET AL							

AMOUNT	ANV. DATE	EXP. DATE	BILL CYC.	S/C	DISTRICT	NEXT BILL	MISC. DATA	U of M	ACTUAL UNITS

ASSIGNMENT SERIAL NO.	ASG.	TYPE	ST.	CTY.	FUND SYMBOL	ACRES/UNITS	RATE

AMOUNT	ANV. DATE	EXP. DATE	BILL CYC.	S/C	DISTRICT	NEXT BILL	MISC. DATA	U of M	ACTUAL UNITS

APPLY REMITTANCE

ACTION	FUND SYMBOL	CTY.	AMOUNT
ILING FEE			
ENTAL			
UNEARNED			
EFUND			
OTAL			
MOUNT DUE			

Remarks:

BY: _____ DATE: _____

Lease in Escrow?
KGS?
Auto Escalates?
Auto Renew?

Of Interest?
Operating Rights?
Operator
Bond Filed?

FOR MMS USE ONLY		
BILLEE		FOREST REFUGE
NUMBER		
OCS SECTION		
CODE		

66897
 101235
 1267894
 1283327
 1289500
 1293492
 1294346
 1296318
 1298849
 1309596
 1321860
 1324229
 1326786

July 7, 1997

CERTIFIED MAIL - Return Receipt Requested

Bureau of Land Management
 Arizona State Office
 P.O. Box 16563
 Phoenix, AZ 85011-6563

1290301
 1329037
 1333390

RE: Payment of Annual Maintenance Fee

Gentlemen:

This will serve as notice that Phelps Dodge Mining Company, a division of Phelps Dodge Corporation, whose address for the purposes of this filing is 4521 U.S. Highway 191, Morenci, AZ 85540-9795, intends to hold the mining claims and/or mill sites described on Exhibits A, B, and C attached hereto for the assessment year ending September 1, 1998 by payment of the annual assessment fee of \$100 per claim or site. Payment of such amount is made herewith for such assessment year for each of the claims and sites, the name and BLM serial number of which, and the book and page or index of recording of the location notice in the official records of Graham County, AZ, of which, is set forth on Exhibits A, B and C attached hereto and by this reference incorporated herein.

Please copy (costs included in amount of enclosed check) and return all originals with date-time stamp and with receipt for payment to my attention at the above address.

PHELPS DODGE MINING COMPANY,
 a division of Phelps Dodge Corporation

G.L. Jones

Gary L. Jones
 (520) 865-4521, Ext. 1-6208#

RECEIVED
 BUREAU OF
 LAND MANAGEMENT

Encl: Check #30271308

JUL 15 10 20 AM '97

STATE OF ARIZONA)
) SS
 County of Greenlee)

ARIZONA
 STATE OFFICE
 PHOENIX, ARIZONA

This instrument was acknowledged before me this 1st day of July, 1997, by Gary L. Jones, Property & Water Administrator, Morenci Branch of Phelps Dodge Mining Company, a division of Phelps Dodge Corporation, a New York corporation, for and on behalf of the corporation.

My Commission Expires:

Oct. 11, 1999

Kelly R. Eller

Notary Public



ENTERED IN COMPUTER

8/9/97

VERIFIED

SEP 13 1997

$659 \times 100.00 = 65,900.00$

EXHIBIT A
LONE STAR MINING DISTRICT
 Graham County

[LODE (368)]

ARIZONA
 STATE OFFICE
 PHOENIX, ARIZONA
 JUL 15 10 20 AM 1997

RECEIVED
 BUREAU OF
 LAND MANAGEMENT

CLAIM NAME	BOOK & PAGE	Sec.	T	R	AMC NUMBER
A-1A	410 469	12	6S	26E	67596
Ace 1A	415 311	31	5S	27E	101235
Ace 2A	415 287	31	5S	27E	101236
Ace 3A	415 285	31	5S	27E	101237
Ace 4A	415 313	31	5S	27E	101238
Ace 5A	416 918	9	6S	27E	101239
Ace 6A	416 920	9	6S	27E	101240
Ace 7A	416 922	9	6S	27E	101241
Ace 8A	416 924	9	6S	27E	101242
Ace 9A	416 926	9	6S	27E	101243
Ace 10A	416 928	9	6S	27E	101244
Ace 11A	416 930	9	6S	27E	101245
Ace 12A	416 932	9	6S	27E	101246
Ace 13A	416 934	9	6S	27E	101247
Ace 14A	416 936	9	6S	27E	101248
Ace No. 15	324 264	9	6S	27E	101249
Ace No. 16	324 266	18	6S	27E	101250
Ace No. 17	324 268	17	6S	27E	101251
Ace 18A	410 355	18	6S	27E	101252
Ace 19A	414 31	14	6S	26E	101253
Ace 20A	414 33	14	6S	26E	101254
Ace No. 21	324 276	1	6S	26E	101255
Ace No. 22	324 278	1	6S	26E	101256
Ace No. 23	324 280	1	6S	26E	101257
Ace No. 24	324 282	1	6S	26E	101258
Ace No. 25	324 284	1	6S	26E	101259
Ace No. 26	324 286	1	6S	26E	101260
Ace No. 27	324 288	1	6S	26E	101261
Ace No. 28	324 290	1	6S	26E	101262
Ace No. 29	324 292	1	6S	26E	101263
Ace No. 30	324 294	1	6S	26E	101264
Ace No. 31	324 296	1	6S	26E	101265
Ace No. 32	324 298	6	6S	27E	101266
Ace No. 33	324 300	6	6S	27E	101267
Ace No. 34	324 302	6	6S	27E	101268
Ace No. 35	324 304	1	6S	26E	101269
Ace No. 36	324 306	1	6S	26E	101270
Ace No. 37	324 308	6	6S	27E	101271
Ace No. 38	324 310	6	6S	27E	101272
Ace No. 39	324 312	6	6S	27E	101273

CLAIM NAME	BOOK & PAGE	Sec.	T	R	AMC NUMBER
Ace No. 40	324 314	6	6S	27E	101274
Ace No. 41	324 316	6	6S	27E	101275
Ace No. 42	324 318	6	6S	27E	101276
Ace No. 43	324 320	6	6S	27E	101277
Ace No. 44	324 322	6	6S	27E	101278
Ace No. 45	324 324	6	6S	27E	101279
Ace No. 46	324 326	6	6S	27E	101280
Ace No. 47	324 328	6	6S	27E	101281
Ace 48A	410 397	11	6S	26E	101282
Ace 49A	410 399	11	6S	26E	101283
Ace 50A	410 401	11	6S	26E	101284
Ace 51A	478 241	11	6S	26E	101285
Ace 52A	478 243	11	6S	26E	101286
Ace 53A	478 245	11	6S	26E	101287
Ace 54A	478 247	2	6S	26E	101288
Ace 55A	478 249	2	6S	26E	267894
Ace 56A	410 413	1	6S	26E	101290
Ace 57A	478 251	1	6S	26E	101291
Ace 58A	410 417	1	6S	26E	101292
Ace 59A	410 419	1	6S	26E	101293
Ace 60A	410 421	1	6S	26E	101294
Ace 61A	410 423	1	6S	26E	101295
Ace 62A	410 425	1	6S	26E	101296
Alpha 61A	420 29	20	6S	27E	67829
Alpha 62A	420 31	20	6S	27E	67830
Alpha 63A	420 33	20	6S	27E	67831
Alpha 64A	420 35	20	6S	27E	67832
Alpha 65A	420 37	20	6S	27E	67833
Alpha 66A	420 39	20	6S	27E	67834
Alpha 67A	420 41	20	6S	27E	67835
Alpha 68A	420 43	20	6S	27E	67836
Alpha #69	46 30	20	6S	27E	67837
Alpha #70	46 31	20	6S	27E	67838
Alpha #71	46 32	20	6S	27E	67839
Alpha #72	46 33	20	6S	27E	67840
Alpha #73	46 34	20	6S	27E	67841
Alpha #74	46 35	20	6S	27E	67842
Beta #61A	45 542	20	6S	27E	67844
Beta #62	45 543	20	6S	27E	67845
Beta #63A	45 544	20	6S	27E	67846
Beta #64	45 545	17	6S	27E	67847
Beta #65A	45 546	17	6S	27E	67848

ARIZONA
STATE OFFICE
PHOENIX, ARIZONA

JUN 15 10 20 AM '94

RECEIVED
BUREAU OF
LAND MANAGEMENT

CLAIM NAME	BOOK & PAGE	Sec.	T	R	AMC NUMBER
Beta #66	45 547	17	6S	27E	67849
Beta #67A	45 548	17	6S	27E	67850
Beta #68	45 549	17	6S	27E	67851
Beta #69A	45 550	17	6S	27E	67852
Beta #70	45 551	17	6S	27E	67853
Beta #71	45 552	17	6S	27E	67854
Beta #72A	45 553	17	6S	27E	67855
Beta #73	45 554	17	6S	27E	67856
Beta #74A	45 555	17	6S	27E	67857
Beta #75	45 556	17	6S	27E	67858
Beta #76	45 557	17	6S	27E	67859
Beta #77	45 558	17	6S	27E	67860
Beta #78	45 559	17	6S	27E	67861
Beta 81R	410 357	18	6S	27E	289517
Beta 83A	410 359	18	6S	27E	67866
Beta 84A	410 361	18	6S	27E	67867
Beta 85R	410 363	18	6S	27E	289518
Beta 86A	410 365	18	6S	27E	67869
Beta 87R	410 367	18	6S	27E	289519
Beta 88A	410 369	18	6S	27E	67871
Beta 89R	410 371	18	6S	27E	289520
Beta 90R	410 373	18	6S	27E	289521
Beta 92R	410 375	18	6S	27E	289522
Beta 94	431 608	18	6S	27E	309596
Burgermeister-A	410 475	11	6S	26E	67597
Bush 17A	53 371	23	6S	26E	67600
Bush 18A	53 372	23	6S	26E	67601
Bush 19A	53 373	23	6S	26E	67602
Bush 20A	53 374	23	6S	26E	67603
Bush 21A	53 375	23	6S	26E	67604
Bush 22A	53 376	23	6S	26E	67605
Bush 23A	53 377	23	6S	26E	67606
Bush 24A	53 378	23	6S	26E	67607
Bush 25A	53 379	14	6S	26E	67608
Bush 26A	53 380	14	6S	26E	67609
Bush 27A	53 381	14	6S	26E	67610

ARIZONA
STATE OFFICE
PHOENIX, ARIZONA

JUL 15 10 20 AM '97

RECEIVED
BUREAU OF
LAND MANAGEMENT

CLAIM NAME	BOOK & PAGE	Sec.	T	R	AMC NUMBER
Bush 28A	53 382	14	6S	26E	67611
Bush 29A	53 383	14	6S	26E	67612
Bush 30A	53 384	14	6S	26E	67613
Bush 31A	53 385	14	6S	26E	67614
Bush 32A	53 386	14	6S	26E	67615
Bush 33A	53 387	14	6S	26E	67616
Bush 34A	53 388	14	6S	26E	67617
Bush 35A	53 389	14	6S	26E	67618
Bush 36A	53 390	14	6S	26E	67619
Con. Metals No. 6R	411 241	12	6S	26E	290504
Con. Metals No. 7R	411 243	12	6S	26E	290505
Con. Metals No. 8A	410 433	12	6S	26E	67623
Con. Metals No. 9A	410 435	12	6S	26E	67624
Con. Metals No. 10A	410 437	12	6S	26E	67625
Con. Metals No. 11A	410 439	12	6S	26E	67626
Con. Metals No. 12A	410 441	12	6S	26E	67627
Con. Metals No. 15A	410 443	12	6S	26E	67628
Con. Metals No. 16A	410 445	12	6S	26E	67629
Con. Metals No. 17A	410 447	12	6S	26E	67630
Con. Metals No. 18A	410 449	12	6S	26E	67631
Con. Metals No. 20A	410 451	12	6S	26E	67633
Coors A	410 471	12	6S	26E	67634
Delta No. 54	47 574	9	6S	27E	67738
Delta No. 55	51 469	9	6S	27E	67739
Delta No. 56	51 470	9	6S	27E	67740
Delta No. 57	46 185	16	6S	27E	67741
Delta No. 58	46 186	9	6S	27E	67742
Delta No. 59	46 187	16	6S	27E	67743
Delta No. 60	46 188	9	6S	27E	67744
Delta No. 61	46 189	9	6S	27E	67745
Delta 62	46 190	9	6S	27E	67746
Delta No. 63	51 468	9	6S	27E	67747
Delta No. 65	51 466	9	6S	27E	67748
Delta No. 67	51 467	9	6S	27E	67749
Epsilon No. 51	51 38	9	6S	27E	67750
Epsilon No. 52	51 39	9	6S	27E	67751
Gamma No. 83R	410 345	18	6S	27E	289512
Gamma No. 85R	410 347	18	6S	27E	289513
Gamma No. 87R	410 349	7	6S	27E	289514

RECEIVED
 BUREAU OF
 LAND MANAGEMENT
 ARIZONA
 STATE OFFICE
 PHOENIX, ARIZONA
 JUL 15 10 20 AM '97

CLAIM NAME	BOOK & PAGE	Sec.	T	R	AMC NUMBER
Gamma No. 89R	410 351	7	6S	27E	289515
Gamma No. 91R	410 353	7	6S	27E	289516
Gamma #63	47 519	17	6S	27E	67877
Gamma #65	45 472	17	6S	27E	67878
Gamma #66	45 473	17	6S	27E	67879
Gamma #67	45 474	17	6S	27E	67880
Gamma #68	45 475	17	6S	27E	67881
Gamma #69	45 476	17	6S	27E	67882
Gamma #70	45 477	17	6S	27E	67883
Gamma No. 71	51 454	17	6S	27E	67884
Gamma No. 72	51 455	17	6S	27E	67885
Gamma #73	45 480	17	6S	27E	67886
Gamma #74	45 481	17	6S	27E	67887
Garoga 4A	416 948	3	6S	27E	67755
Garoga 5A	416 950	3	6S	27E	67756
Garoga 6A	416 952	3	6S	27E	67757
Garoga 7A	416 954	3	6S	27E	67758
Garoga 8A	416 956	9	6S	27E	67759
Garoga 9A	416 958	9	6S	27E	67760
Garoga 10A	416 960	9	6S	27E	67761
Garoga 11A	416 962	9	6S	27E	67762
Garoga 12A	416 964	9	6S	27E	67763
Garoga 13A	416 966	10	6S	27E	67764
Garoga 14A	416 968	10	6S	27E	67765
Garoga 15A	416 970	10	6S	27E	67766
Garoga 16A	416 972	10	6S	27E	67767
Garoga #17	46 60	9	6S	27E	67768
Garoga #18	46 59	9	6S	27E	67769
Garoga #19	46 58	9	6S	27E	67770
Garoga #20	46 57	9	6S	27E	67771
Garoga #21	46 56	10	6S	27E	67772
Garoga #22	46 55	10	6S	27E	67773
Garoga #23	46 54	10	6S	27E	67774
Garoga #24	46 53	10	6S	27E	67775
Garoga #25	46 52	10	6S	27E	67776
Griesidieck A	410 473	12	6S	26E	67637
Ironwood A	410 453	12	6S	26E	67638
Ithaca No. 9A	410 455	12	6S	26E	67639
Ithaca No. 12A	410 457	12	6S	26E	67640
Ithaca No. 15A	410 459	12	6S	26E	67641
Ithaca No. 20A	410 461	12	6S	26E	67642

RECEIVED
 BUREAU OF LAND MANAGEMENT
 JUL 15 10 21 AM 1979
 ARIZONA STATE OFFICE
 PHOENIX, ARIZONA
 67638

CLAIM NAME	BOOK & PAGE	Sec.	T	R	AMC NUMBER
Jinks No. 3	50 124	17	6S	27E	67893
Jinks No. 4	50 125	17	6S	27E	67894
Jinks No. 5	50 126	20	6S	27E	67895
Jinks No. 6	50 127	20	6S	27E	67896
Jinks No. 22A	410 341	18	6S	27E	67897
Jinks No. 23A	410 343	18	6S	27E	67898
Jinks No. 24	50 145	17	6S	27E	67899
Jinks No. 25	50 146	17	6S	27E	67900
Jinks No. 26	50 147	17	6S	27E	67901
Jinks No. 27	83 126	17	6S	27E	67902
Jinks No. 36	81 469	9	6S	27E	67778
Jinks No. 37	83 128	16	6S	27E	67779
Juanita A	410 333	7	6S	27E	67903
Knob Hill No. 20R	411 235	12	6S	26E	290501
Knob Hill No. 22R	411 237	12	6S	26E	290502
Lulu Belle R	411 239	12	6S	26E	290503
LS-1	405 418	33	5S	27E	283327
LS-2	405 420	33	5S	27E	283328
LS-3	405 422	33	5S	27E	283329
LS-4	405 424	33	5S	27E	283330
LS-5	405 426	33	5S	27E	283331
LS-6	405 428	33	5S	27E	283332
LS-7	405 430	33	5S	27E	283333
LS-8	405 432	33	5S	27E	283334
LS-9	405 434	33	5S	27E	283335
LS-10	405 436	33	5S	27E	283336
LS-11	405 438	33	5S	27E	283337
LS-12	405 440	33	5S	27E	283338
LS-13	405 442	33	5S	27E	283339
LS-14	405 444	33	5S	27E	283340
LS-15	405 446	33	5S	27E	283341
LS-16	405 448	33	5S	27E	283342
LS-17	405 450	3	6S	27E	283343
LS-18	405 452	3	6S	27E	283344
LS-19	405 454	3	6S	27E	283345
LS-20	405 456	3	6S	27E	283346
LS-21	410 379	12	6S	26E	289500
LS-22	410 381	11	6S	26E	289501
LS-23	410 383	12	6S	26E	289502
LS-24	410 385	11	6S	26E	289503

ARIZONA
STATE OFFICE
PHOENIX, ARIZONA

RECEIVED
BUREAU OF
LAND MANAGEMENT
JUL 15 10 21 AM '97

CLAIM NAME	BOOK & PAGE	Sec.	T	R	AMC NUMBER
LS-25	410 387	12	6S	26E	289504
LS-26	410 389	12	6S	26E	289505
LS-27	410 391	7	6S	27E	289506
LS-28	410 393	18	6S	27E	289507
LS-29	410 395	1	6S	26E	289508
LS-30	414 39	23	6S	26E	293492
LS-31	414 41	23	6S	26E	293493
LS-32	414 43	23	6S	26E	293494
LS-33	414 45	23	6S	26E	293495
LS-34	414 47	14	6S	26E	293496
LS-35	414 49	14	6S	26E	293497
LS-36	414 51	14	6S	26E	293498
LS-37	415 297	31	5S	27E	294346
LS-38	415 307	31	5S	27E	294347
LS-39	415 305	31	5S	27E	294348
LS-40	415 319	31	5S	27E	294349
LS-41	415 303	31	5S	27E	294350
LS-42	416 902	10	6S	27E	296318
LS-43	416 904	9	6S	27E	296319
LS-44	416 906	10	6S	27E	296320
LS-45	416 908	9	6S	27E	296321
LS-46	416 910	9	6S	27E	296322
LS-47	416 912	9	6S	27E	296323
LS-48	416 914	9	6S	27E	296324
LS-49	416 916	9	6S	27E	296325
LS-50	419 992	17	6S	27E	298849
LS-51	419 994	17	6S	27E	298850
LS-52	419 996	17	6S	27E	298851
LS-53	419 998	20	6S	27E	298852
LS-54	420 1	20	6S	27E	298853
LS-55	420 3	20	6S	27E	298854
LS-56	420 5	20	6S	27E	298855
LS-57	420 7	20	6S	27E	298856
LS-58	420 9	17	6S	27E	298857
LS-59	420 11	17	6S	27E	298858
LS-60	420 13	17	6S	27E	298859
LS-61	420 45	6	6S	27E	298860
LS-62	471 421	18	6S	27E	329037
LS-63	471 423	18	6S	27E	329038
LS-64	471 425	18	6S	27E	329039
LS-65	471 427	18	6S	27E	329040

ARIZONA
 STATE OFFICE
 PHOENIX, ARIZONA

Jul 15 10 21 AM '97

RECEIVED
 BUREAU OF
 LAND MANAGEMENT

CLAIM NAME	BOOK & PAGE	Sec.	T	R	AMC NUMBER
LS-66	471 429	18	6S	27E	329041
LS-67	471 431	18	6S	27E	329042
LS-68	471 433	12	6S	26E	329043
LS-69	471 435	12	6S	26E	329044
LS-70	471 437	12	6S	26E	329045
LS-71	471 439	12	6S	26E	329046
LS-72	471 441	12	6S	26E	329047
LS-73	471 443	12	6S	26E	329048
LS-74	471 445	12	6S	26E	329049
LS-75	471 447	12	6S	26E	329050
LS-76	471 449	12	6S	26E	329051
LS-77	471 451	12	6S	26E	329052
LS-78	471 453	12	6S	26E	329053
LS-79	471 455	12	6S	26E	329054
LS-80	471 457	1	6S	26E	329055
LS-81	471 459	1	6S	26E	329056
LS-82	471 461	1	6S	26E	329057
LS-83	471 463	1	6S	26E	329058
LS-84	471 465	12	6S	26E	329059
LS-85	471 467	12	6S	26E	329060
LS-86	471 469	12	6S	26E	329061
LS-87A	478 253	12	6S	26E	329062
LS-88	471 473	12	6S	26E	329063
Mesquite A	410 427	12	6S	26E	67654
Oso Ensenada #3	45 323	4	6S	27E	67780
Oso Ensenada #4	45 324	3	6S	27E	67781
Oso Ensenada #5	45 325	4	6S	27E	67782
Oso Ensenada #6	45 326	3	6S	27E	67783
Oso Ensenada #7	45 327	4	6S	27E	67784
Oso Ensenada #8	45 328	3	6S	27E	67785
Oso Ensenada #9	45 329	4	6S	27E	67786
Oso Ensenada #10	45 330	3	6S	27E	67787
Oso Ensenada #11	45 331	4	6S	27E	67788
Oso Ensenada #12	45 332	3	6S	27E	67789
Oso Ensenada #13	45 333	4	6S	27E	67790
Oso Ensenada #14	45 334	3	6S	27E	67791
Oso Ensenada #15	45 335	4	6S	27E	67792
Oso Ensenada #16	45 336	3	6S	27E	67793
Pabst A	414 37	14	6S	26E	67655
Pond #1	45 303	33	5S	27E	67794
Pond #2	45 304	33	5S	27E	67795
Pond #3	45 305	33	5S	27E	67796

CLAIM NAME	BOOK & PAGE	Sec.	T	R	AMC NUMBER
Pond #4	45 306	33	5S	27E	67797
Pond #5	45 307	33	5S	27E	67798
Pond #6	45 308	33	5S	27E	67799
Pond #7	45 309	33	5S	27E	67800
Pond #8	45 310	33	5S	27E	67801
Pond #9	45 311	33	5S	27E	67802
Pond #10	45 312	33	5S	27E	67803
Pond #11	45 313	33	5S	27E	67804
Pond #12	45 314	33	5S	27E	67805
Pond #13	45 315	33	5S	27E	67806
Pond #14	45 316	33	5S	27E	67807
Pond #15	45 317	33	5S	27E	67808
Pond #16	45 318	33	5S	27E	67809
Pond #17	45 319	33	5S	27E	67810
Pond #18	45 320	33	5S	27E	67811
Round Ridge 1R	410 335	18	6S	27E	289509
Round Ridge 2R	410 337	18	6S	27E	289510
Round Ridge 3R	410 339	18	6S	27E	289511
Scalper 7A	416 938	8	6S	27E	67819
Scalper #8	40 344	9	6S	27E	67820
Scalper 9A	416 940	9	6S	27E	67821
Scalper #10	40 346	9	6S	27E	67822
Scalper 11A	416 942	9	6S	27E	67823
Scalper #12	40 348	9	6S	27E	67824
Scalper 13A	416 944	9	6S	27E	67825
Scalper #14	40 350	9	6S	27E	67826
Scalper 15A	416 946	9	6S	27E	67827
Scalper #16	40 352	9	6S	27E	67828
Schlitz A	414 35	14	6S	26E	67656
Senorbac 17A	415 291	31	5S	27E	67544
Senorbac 18A	415 289	31	5S	27E	67545
Senorbac 19A	415 281	31	5S	27E	67546
Senorbac 20A	415 283	31	5S	27E	67547
Senorbac 21A	415 293	31	5S	27E	67548
Senorbac 22A	415 295	31	5S	27E	67549
Senorbac 23A	415 299	31	5S	27E	67550
Senorbac 24A	415 301	31	5S	27E	67551
Senorbac 26A	415 323	31	5S	27E	67553
Senorbac 27A	415 325	31	5S	27E	67554
Senorbac 28A	415 321	31	5S	27E	67555
Senorbac 29A	415 315	31	5S	27E	67556

CLAIM NAME	BOOK & PAGE	Sec.	T	R	AMC NUMBER
Senorbac 30A	415 317	31	5S	27E	67557
Senorbac 31A	415 329	31	5S	27E	67558
Senorbac 32A	415 327	31	5S	27E	67559
Senorbac 34A	415 331	31	5S	27E	67560
Senorbac 35A	415 333	31	5S	27E	67561
Senorbac 36A	415 309	32	5S	27E	67562

RECEIVED
 BUREAU OF
 LAND MANAGEMENT
 JUL 15 10 21 AM '97
 ARIZONA
 STATE OFFICE
 PHOENIX, ARIZONA

EXHIBIT B
LONE STAR MINING DISTRICT
Graham County

[LODE (210)]

CLAIM NAME	BOOK & PAGE	Sec.	T	R	AMC NUMBER
M1	448 441	15	6S	27E	321860
M2	448 443	15	6S	27E	321861
M3	448 445	15	6S	27E	321862
M4	448 447	15	6S	27E	321863
M5	448 449	15	6S	27E	321864
M6	448 451	15	6S	27E	321865
M7	448 453	15	6S	27E	321866
M8	448 455	15	6S	27E	321867
M9	448 457	15	6S	27E	321868
M10	448 459	15	6S	27E	321869
M11	448 461	15	6S	27E	321870
M12	448 463	15	6S	27E	321871
M13	448 465	15	6S	27E	321872
M14	448 467	15	6S	27E	321873
M15	448 469	15	6S	27E	321874
M16	448 471	15	6S	27E	321875
M17	448 473	15	6S	27E	321876
M18	448 475	15	6S	27E	321877
M19	463 593	15	6S	27E	326843
M20	463 595	15	6S	27E	326844
M21	463 597	15	6S	27E	326845
M22	463 599	15	6S	27E	326846
M23	463 601	14	6S	27E	326847
M24	463 603	14	6S	27E	326848
M25	463 605	14	6S	27E	326849
M26	463 607	14	6S	27E	326850
M27	463 609	14	6S	27E	326851
M28	463 611	14	6S	27E	326852
M29	463 613	14	6S	27E	326853
M30	463 615	14	6S	27E	326854
M31	463 617	14	6S	27E	326855
M32	463 619	14	6S	27E	326857
M33	463 621	14	6S	27E	326858
M34	463 623	14	6S	27E	326859
M35	463 625	14	6S	27E	326860
M36	463 627	14	6S	27E	326861
M37	448 477	10	6S	27E	321878
M38	448 479	10	6S	27E	321879

RECEIVED
 BUREAU OF
 LAND MANAGEMENT
 PHOENIX, ARIZONA
 STATE OFFICE
 ARIZONA
 Jul 15 10 21 AM '97

CLAIM NAME	BOOK & PAGE	Sec.	T	R	AMC NUMBER
M39	448 481	15	6S	27E	321880
M40	448 483	15	6S	27E	321881
M41	448 485	15	6S	27E	321882
M42	448 487	15	6S	27E	321883
M43	448 489	15	6S	27E	321884
M44	448 491	15	6S	27E	321885
M45	448 493	15	6S	27E	321886
M46	448 495	15	6S	27E	321887
M47	448 497	15	6S	27E	321888
M48	448 499	15	6S	27E	321889
M49	448 501	15	6S	27E	321890
M50	448 503	15	6S	27E	321891
M51	448 505	15	6S	27E	321892
M52	448 507	15	6S	27E	321893
M53	448 509	15	6S	27E	321894
M54	448 511	15	6S	27E	321895
M55	463 629	15	6S	27E	326856
M56	452 54	11	6S	27E	324229
M57	463 631	15	6S	27E	326862
M58	452 56	11	6S	27E	324230
M59	463 633	14	6S	27E	326863
M60	452 58	11	6S	27E	324231
M61	463 635	14	6S	27E	326864
M62	452 60	11	6S	27E	324232
M63	463 637	14	6S	27E	326865
M64	452 62	11	6S	27E	324233
M65	463 639	14	6S	27E	326866
M66	452 64	11	6S	27E	324234
M67	463 641	14	6S	27E	326867
M68	452 66	11	6S	27E	324235
M69	463 643	14	6S	27E	326868

ARIZONA
STATE OFFICE
PHOENIX, ARIZONA

JUL 15 10 21 AM '97

RECEIVED
BUREAU OF
LAND MANAGEMENT

CLAIM NAME	BOOK & PAGE	Sec.	T	R	AMC NUMBER
M70	452 68	11	6S	27E	324236
M71	463 645	14	6S	27E	326869
M72	452 70	11	6S	27E	324237
M73	448 513	10	6S	27E	321896
M74	448 515	10	6S	27E	321897
M76	448 519	10	6S	27E	321899
M75	448 517	10	6S	27E	321898
M77	448 521	10	6S	27E	321900
M78	448 523	10	6S	27E	321901
M79	448 525	10	6S	27E	321902
M80	448 527	10	6S	27E	321903
M81	448 529	10	6S	27E	321904
M82	448 531	10	6S	27E	321905 ✓
M83	448 533	10	6S	27E	321906
M84	448 535	10	6S	27E	321907
M85	448 537	10	6S	27E	321908
M86	448 539	10	6S	27E	321909
M87	448 541	11	6S	27E	321910
M88	448 543	11	6S	27E	321911
M89	448 545	11	6S	27E	321912
M90	448 547	11	6S	27E	321913
M91	448 549	11	6S	27E	321914
M92	448 551	11	6S	27E	321915 ✓
M93	448 553	11	6S	27E	321916
M94	448 555	11	6S	27E	321917
M95	448 557	11	6S	27E	321918
M96	448 559	11	6S	27E	321919
M97	448 561	11	6S	27E	321920
M98	448 563	11	6S	27E	321921
M99	448 565	11	6S	27E	321922
M100	448 567	11	6S	27E	321923
M101	448 569	11	6S	27E	321924
M102	448 571	11	6S	27E	321925 ✓
M103	448 573	11	6S	27E	321926
M104	448 575	11	6S	27E	321927
M105	448 577	10	6S	27E	321928
M106	448 579	10	6S	27E	321929
M107	448 581	10	6S	27E	321930
M108	448 583	10	6S	27E	321931
M109	448 585	10	6S	27E	321932
M110	448 587	11	6S	27E	321933
M111	448 589	11	6S	27E	321934
M112	448 591	11	6S	27E	321935

ARIZONA
STATE OFFICE
PHOENIX, ARIZONA

JUL 15 10 21 AM '97

RECEIVED
BUREAU OF
LAND MANAGEMENT

CLAIM NAME	BOOK & PAGE	Sec.	T	R	AMC NUMBER
M113	448 593	11	6S	27E	321936
M114	448 595	11	6S	27E	321937
M115	448 597	11	6S	27E	321938
M116	448 599	11	6S	27E	321939
M117	448 601	11	6S	27E	321940
M118	448 603	11	6S	27E	321941
M119	448 605	10	6S	27E	321942
M120	448 607	10	6S	27E	321943
M121	448 609	11	6S	27E	321944
M122	448 611	11	6S	27E	321945
M123	448 613	11	6S	27E	321946
M124	448 615	11	6S	27E	321947
M125	448 617	9	6S	27E	321948
M126	448 619	9	6S	27E	321949
M145	463 647	22	6S	27E	326870
M146	463 649	22	6S	27E	326871
M147	463 651	22	6S	27E	326872
M148	463 653	22	6S	27E	326873
M149	463 655	22	6S	27E	326874
M150	463 657	22	6S	27E	326875
M151	463 659	22	6S	27E	326876
M152	463 661	22	6S	27E	326877
M153	463 663	22	6S	27E	326878
M154	463 665	22	6S	27E	326879
M155	463 667	22	6S	27E	326880
M156	463 669	22	6S	27E	326881
M157	463 671	22	6S	27E	326882
M158	463 673	22	6S	27E	326883
M159	463 675	22	6S	27E	326884
M160	463 677	22	6S	27E	326885
M161	463 679	22	6S	27E	326886
M162	463 681	22	6S	27E	326887
M163	463 683	23	6S	27E	326888
M164	463 685	23	6S	27E	326889
M165	463 687	23	6S	27E	326890
M166	463 689	23	6S	27E	326891
M167	463 691	23	6S	27E	326892
M168	463 693	23	6S	27E	326893
M169	463 695	23	6S	27E	326894
M170	463 697	23	6S	27E	326895
M171	463 699	23	6S	27E	326896
M172	463 701	23	6S	27E	326897
M173	463 703	23	6S	27E	326898
M174	463 705	23	6S	27E	326899
M175	463 707	23	6S	27E	326900

RECEIVED
 BUREAU OF
 LAND MANAGEMENT
 JUL 15 10 21 AM '97
 ARIZONA
 STATE OFFICE
 PHOENIX, ARIZONA

CLAIM NAME	BOOK & PAGE	Sec.	T	R	AMC NUMBER
M176	463 709	23	6S	27E	326901
M177	463 711	23	6S	27E	326902
M178	463 713	23	6S	27E	326903
M188	463 715	22	6S	27E	326904
M189	463 717	22	6S	27E	326905
M190	463 719	22	6S	27E	326906
M191	463 721	22	6S	27E	326907
M192	463 723	22	6S	27E	326908
M193	463 725	22	6S	27E	326909
M194	463 727	22	6S	27E	326910
M195	463 729	22	6S	27E	326911
M196	463 731	22	6S	27E	326912
M197	463 733	22	6S	27E	326913
M199	463 735	22	6S	27E	326914
M200	463 737	22	6S	27E	326915
M201	463 739	22	6S	27E	326916
M202	463 741	22	6S	27E	326917
M203	463 743	22	6S	27E	326918
M204	463 745	22	6S	27E	326919
M205	463 747	22	6S	27E	326920
M206	463 749	22	6S	27E	326921
M207	488 141	21	6S	27E	333390
M208	488 143	21	6S	27E	333391
M209	488 145	21	6S	27E	333392
M210	488 147	21	6S	27E	333393
M211	488 149	21	6S	27E	333394
M212	488 151	21	6S	27E	333395
M213	488 153	21	6S	27E	333396
M214	488 155	21	6S	27E	333397
M215	488 157	21	6S	27E	333398
M216	488 159	21	6S	27E	333399
M217	488 161	21	6S	27E	333400
M218	488 163	21	6S	27E	333401
M219	488 165	21	6S	27E	333402
M220	488 167	21	6S	27E	333403
M221	488 169	21	6S	27E	333404
M222	488 171	21	6S	27E	333405
M223	488 173	21	6S	27E	333406
M224	488 175	21	6S	27E	333407
M225	488 177	21	6S	27E	333408
M226	488 179	21	6S	27E	333409
M227	488 181	21	6S	27E	333410
M228	488 183	21	6S	27E	333411

ARIZONA
STATE OFFICE
PHOENIX, ARIZONA

JUL 15 10 21 AM '97

RECEIVED
BUREAU OF
LAND MANAGEMENT

CLAIM NAME	BOOK & PAGE	Sec.	T	R	AMC NUMBER
M229	488 185	21	6S	27E	333412
M230	488 187	21	6S	27E	333413
M231	488 189	21	6S	27E	333414
M232	488 191	21	6S	27E	333415
M233	488 193	21	6S	27E	333416
M234	488 195	21	6S	27E	333417
M235	488 197	21	6S	27E	333418
M236	488 199	16	6S	27E	333419
M237	488 201	16	6S	27E	333420
M238	488 203	16	6S	27E	333421

P

ARIZONA
STATE OFFICE
PHOENIX, ARIZONA

JUL 15 10 21 AM '97

RECEIVED
BUREAU OF
LAND MANAGEMENT

EXHIBIT C
LONE STAR MINING DISTRICT
Graham County

[LODE (81)]

CLAIM NAME	BOOK & PAGE	Sec.	T	R	AMC NUMBER
Mas No. 9	249 269	27	6S	26E	67657
Mas No. 10	249 270	27	6S	26E	67658
Mas No. 11	249 271	27	6S	26E	67659
Mas No. 12	249 272	27	6S	26E	67660
Mas No. 13	249 273	27	6S	26E	67661
Mas No. 14	249 274	27	6S	26E	67662
Mas No. 15	249 275	27	6S	26E	67663
Mas No. 16	249 276	27	6S	26E	67664
Mas No. 17	249 277	27	6S	26E	67665
Mas No. 18	249 278	27	6S	26E	67666
Mas No. 19	249 279	34	6S	26E	67667
Mas No. 20	249 280	34	6S	26E	67668
Mas No. 21	249 281	34	6S	26E	67669
Mas No. 22	249 282	34	6S	26E	67670
Mas No. 23	249 283	34	6S	26E	67671
Mas No. 24	249 284	34	6S	26E	67672
Mas No. 25	249 285	34	6S	26E	67673
Mas No. 26	249 286	34	6S	26E	67674
Mas No. 27	249 287	34	6S	26E	67675
Mas No. 28	249 288	34	6S	26E	67676
Mas No. 29	249 289	34	6S	26E	67677
Mas No. 30	249 290	34	6S	26E	67678
Mas No. 31	249 291	34	6S	26E	67679
Mas No. 32	249 292	34	6S	26E	67680
Mas No. 33	249 293	34	6S	26E	67681
Mas No. 34	249 294	34	6S	26E	67682
Mas No. 35	249 295	34	6S	26E	67683
Mas No. 36	249 296	34	6S	26E	67684
Mas No. 45	249 297	27	6S	26E	67685
Mas No. 46	249 298	27	6S	26E	67686
Mas No. 47	249 299	27	6S	26E	67687
Mas No. 48	249 300	27	6S	26E	67688
Mas No. 49	249 301	27	6S	26E	67689
Mas No. 50	249 302	27	6S	26E	67690
Mas No. 51	249 303	27	6S	26E	67691
Mas No. 52	249 304	27	6S	26E	67692
Mas No. 53	249 305	27	6S	26E	67693
Mas No. 54	249 306	27	6S	26E	67694
Mas No. 55	249 307	27	6S	26E	67695
Mas No. 56	249 308	27	6S	26E	67696

ARIZONA
 STATE OFFICE
 PHOENIX, ARIZONA

JUL 15 10 21 AM '97

RECEIVED
 BUREAU OF
 LAND MANAGEMENT

CLAIM NAME	BOOK & PAGE	Sec.	T	R	AMC NUMBER
Mas No. 57	249 309	27	6S	26E	67697
Mas No. 58	249 310	27	6S	26E	67698
Mas No. 59	249 311	27	6S	26E	67699
Mas No. 60	249 312	27	6S	26E	67700
Mas No. 61	249 313	27	6S	26E	67701
Mas No. 62	249 314	27	6S	26E	67702
Mas No. 63	249 315	27	6S	26E	67703
Mas No. 64	249 316	27	6S	26E	67704
Mas No. 65	249 317	27	6S	26E	67705
Mas No. 66	249 318	27	6S	26E	67706
Mas No. 67	249 319	27	6S	26E	67707
Mas No. 68	249 320	27	6S	26E	67708
Mas No. 69	249 321	27	6S	26E	67709
Mas No. 70	249 322	27	6S	26E	67710
Mas No. 71	249 323	27	6S	26E	67711
Mas No. 72	249 324	34	6S	26E	67712
Mas No. 73	249 325	28	6S	26E	67713
Mas No. 74	249 326	28	6S	26E	67714
Mas No. 75	249 327	28	6S	26E	67715
Mas No. 76	249 328	28	6S	26E	67716
Mas No. 77	249 329	28	6S	26E	67717
Mas No. 78	249 330	28	6S	26E	67718
Mas No. 79	249 331	28	6S	26E	67719
Mas No. 80	249 332	28	6S	26E	67720
Mas No. 81	249 333	28	6S	26E	67721
Mas No. 82	249 334	28	6S	26E	67722
Mas No. 83	249 335	33	6S	26E	67723
Mas No. 84	249 336	33	6S	26E	67724
Mas No. 85	249 337	33	6S	26E	67725
Mas No. 86	249 338	33	6S	26E	67726
Mas No. 87	249 339	33	6S	26E	67727
Mas No. 88	249 340	33	6S	26E	67728
Mas No. 89	249 341	33	6S	26E	67729
Mas No. 90	249 342	33	6S	26E	67730
Mas No. 91	249 343	33	6S	26E	67731
Mas No. 92	249 344	33	6S	26E	67732
Mas No. 93	249 345	33	6S	26E	67733
Mas No. 94	249 346	33	6S	26E	67734
Mas No. 96	249 348	33	6S	26E	67735
Mas No. 98	249 349	33	6S	26E	67736
Mas No. 100	249 350	33	6S	26E	67737

PHOENIX, ARIZONA
STATE OFFICE
ARIZONA

JUL 15 10 21 AM '96

RECEIVED
BUREAU OF
LAND MANAGEMENT

UNITED STATES
DEPARTMENT OF THE INTERIOR
BUREAU OF LAND MANAGEMENT

RECEIPT AND ACCOUNTING ADVICE

NO. 2314993 04

TS/AZ

07/16/97

Subject: CLAIM MAINTENANCE FEE 1998 (659)

2 17 13

65,900.00

Applicant:

PHELPS DODGE MINING CO.
4521 U.S. HIGHWAY 191
MORENCI, AZ
85540-9795

CHECK #71308
Remitter: ADDRESS SAME

Assignor:

LEASE MANAGEMENT DATA NEW UPDATE PAYMENT

ORIGINAL SERIAL NO.	ASG.	TYPE	ST.	CTY.	FUND SYMBOL	ACRES/UNITS	RATE
AMC67596 ET/AL							

AMOUNT	ANV. DATE	EXP. DATE	BILL CYC.	S/C	DISTRICT	NEXT BILL	MISC. DATA	U of M	ACTUAL UNITS

ASSIGNMENT SERIAL NO.	ASG.	TYPE	ST.	CTY.	FUND SYMBOL	ACRES/UNITS	RATE

AMOUNT	ANV. DATE	EXP. DATE	BILL CYC.	S/C	DISTRICT	NEXT BILL	MISC. DATA	U of M	ACTUAL UNITS

APPLY REMITTANCE

ACTION	FUND SYMBOL	CTY.	AMOUNT
FILING FEE			
RENTAL			
UNEARNED			
REFUND			
TOTAL			
AMOUNT DUE			

Remarks:

67544-67551
67553-67562
67596-67597
67600-67619
67623-67631
67633-67634
67637-67642
67654-67751
67755-67766
67778-67842
67819-67842
67844-67861
67866-67867
67869
67871
67877-67887
67893-67903
1235-101288
290-101296
DATE:

289501-289522
293492-293498
294346-294350
294631-294635
298849-298860
309596
31860-321898
321900-321949
322973-322997
326883-326927


- Lease in Escrow?
- KGS?
- Auto Escalates?
- Auto Renew?

Operator
Bond Filed

FOR MMS USE ONLY

BILLEE	NUMBER	OCS SECTION	CODE

FOREST REFUGE



66892
 101235
 267894
 283327
 289500
 290501
 293492
 294346
 296318
 298849
 309596
 321860
 324229
 326786
 329037
 33339L
 Sr

July 23, 1996

CERTIFIED MAIL - Return Receipt Requested

Bureau of Land Management
 Arizona State Office
 P.O. Box 16563
 Phoenix, AZ 85011-6563

RE: Payment of Annual Maintenance Fee

Gentlemen:

This will serve as notice that Phelps Dodge Mining Company, a division of Phelps Dodge Corporation, whose address for the purposes of this filing is 4521 U.S. Highway 191, Morenci, AZ 85540-9795, intends to hold the mining claims and/or mill sites described on Exhibits A, B, and C attached hereto for the assessment year ending September 1, 1997 by payment of the annual assessment fee of \$100 per claim or site. Payment of such amount is made herewith for such assessment year for each of the claims and sites, the name and BLM serial number of which, and the book and page or index of recording of the location notice in the official records of Graham County, AZ, of which, is set forth on Exhibits A, B and C attached hereto and by this reference incorporated herein.

Please copy (costs included in amount of enclosed check) and return all originals with date-time stamp and with receipt for payment to my attention at the above address.

PHELPS DODGE MINING COMPANY,
 a division of Phelps Dodge Corporation

G.L. Jones

Gary L. Jones
 (520) 865-4521, Ext. 1-208#

Encl: Check

RECEIVED
 BUREAU OF
 LAND MANAGEMENT
 Jul 24 9 49 AM '96
 ARIZONA
 STATE OFFICE
 PHOENIX, ARIZON

STATE OF ARIZONA)
) SS
 County of Greenlee)

ENTERED IN COMPUTER
 8/30/96 Sr

This instrument was acknowledged before me this 11th day of July, 1996, by Gary L. Jones, Property & Water Administrator, Morenci Branch of Phelps Dodge Mining Company, a division of Phelps Dodge Corporation, a New York corporation, for and on behalf of the corporation.

My Commission Expires:

October 11, 1999

Kelly R. Eller

Notary Public OFFICIAL SEAL
 KELLY R. ELLER
 Notary Public - State of Arizona
 GREENLEE COUNTY
 My Comm. Expires Oct. 11, 1999

EXHIBIT A
LONE STAR MINING DISTRICT
 Graham County

RECEIVED
 BUREAU OF
 LAND MANAGEMENT
 JUL 24 9 49 AM '96
 ARIZONA
 STATE OFFICE
 PHOENIX, ARIZONA

[LODE (368)]

CLAIM NAME	BOOK & PAGE	Sec.	T	R	AMC NUMBER
A-1A	410 469	12	6S	26E	67596 ✓
Ace 1A	415 311	31	5S	27E	101235
Ace 2A	415 287	31	5S	27E	101236
Ace 3A	415 285	31	5S	27E	101237
Ace 4A	415 313	31	5S	27E	101238
Ace 5A	416 918	9	6S	27E	101239
Ace 6A	416 920	9	6S	27E	101240
Ace 7A	416 922	9	6S	27E	101241
Ace 8A	416 924	9	6S	27E	101242
Ace 9A	416 926	9	6S	27E	101243
Ace 10A	416 928	9	6S	27E	101244
Ace 11A	416 930	9	6S	27E	101245
Ace 12A	416 932	9	6S	27E	101246
Ace 13A	416 934	9	6S	27E	101247
Ace 14A	416 936	9	6S	27E	101248
Ace No. 15	324 264	9	6S	27E	101249
Ace No. 16	324 266	18	6S	27E	101250
Ace No. 17	324 268	17	6S	27E	101251
Ace 18A	410 355	18	6S	27E	101252
Ace 19A	414 31	14	6S	26E	101253
Ace 20A	414 33	14	6S	26E	101254
Ace No. 21	324 276	1	6S	26E	101255
Ace No. 22	324 278	1	6S	26E	101256
Ace No. 23	324 280	1	6S	26E	101257
Ace No. 24	324 282	1	6S	26E	101258
Ace No. 25	324 284	1	6S	26E	101259
Ace No. 26	324 286	1	6S	26E	101260
Ace No. 27	324 288	1	6S	26E	101261
Ace No. 28	324 290	1	6S	26E	101262
Ace No. 29	324 292	1	6S	26E	101263
Ace No. 30	324 294	1	6S	26E	101264
Ace No. 31	324 296	1	6S	26E	101265
Ace No. 32	324 298	6	6S	27E	101266
Ace No. 33	324 300	6	6S	27E	101267
Ace No. 34	324 302	6	6S	27E	101268
Ace No. 35	324 304	1	6S	26E	101269
Ace No. 36	324 306	1	6S	26E	101270
Ace No. 37	324 308	6	6S	27E	101271
Ace No. 38	324 310	6	6S	27E	101272
Ace No. 39	324 312	6	6S	27E	101273

40

CLAIM NAME	BOOK & PAGE	Sec.	T	AMC NUMBER
------------	-------------	------	---	------------

Ace No. 40	324 314	6	6S	27E	101274
Ace No. 41	324 316	6	6S	27E	101275
Ace No. 42	324 318	6	6S	27E	101276
Ace No. 43	324 320	6	6S	27E	101277
Ace No. 44	324 322	6	6S	27E	101278
Ace No. 45	324 324	6	6S	27E	101279
Ace No. 46	324 326	6	6S	27E	101280
Ace No. 47	324 328	6	6S	27E	101281
Ace 48A	410 397	11	6S	26E	101282
Ace 49A	410 399	11	6S	26E	101283
Ace 50A	410 401	11	6S	26E	101284
Ace 51A	478 241	11	6S	26E	101285
Ace 52A	478 243	11	6S	26E	101286
Ace 53A	478 245	11	6S	26E	101287
Ace 54A	478 247	2	6S	26E	101288
Ace 55A	478 249	2	6S	26E	267894
Ace 56A	410 413	1	6S	26E	101290
Ace 57A	478 251	1	6S	26E	101291
Ace 58A	410 417	1	6S	26E	101292
Ace 59A	410 419	1	6S	26E	101293
Ace 60A	410 421	1	6S	26E	101294
Ace 61A	410 423	1	6S	26E	101295
Ace 62A	410 425	1	6S	26E	101296
Alpha 61A	420 29	20	6S	27E	67829
Alpha 62A	420 31	20	6S	27E	67830
Alpha 63A	420 33	20	6S	27E	67831
Alpha 64A	420 35	20	6S	27E	67832
Alpha 65A	420 37	20	6S	27E	67833
Alpha 66A	420 39	20	6S	27E	67834
Alpha 67A	420 41	20	6S	27E	67835
Alpha 68A	420 43	20	6S	27E	67836
Alpha #69	46 30	20	6S	27E	67837
Alpha #70	46 31	20	6S	27E	67838
Alpha #71	46 32	20	6S	27E	67839
Alpha #72	46 33	20	6S	27E	67840
Alpha #73	46 34	20	6S	27E	67841
Alpha #74	46 35	20	6S	27E	67842
Beta #61A	45 542	20	6S	27E	67844
Beta #62	45 543	20	6S	27E	67845
Beta #63A	45 544	20	6S	27E	67846
Beta #64	45 545	17	6S	27E	67847
Beta #65A	45 546	17	6S	27E	67848

RECEIVED
 BUREAU OF
 LAND MANAGEMENT
 JUN 21 9 50 AM '96
 ARIZONA
 STATE OFFICE
 PHOENIX, ARIZONA

43

CLAIM NAME	BOOK & PAGE	Sec.	T	AMC NUMBER
------------	-------------	------	---	------------

Beta #66	45 547	17	6S	27E	67849
Beta #67A	45 548	17	6S	27E	67850
Beta #68	45 549	17	6S	27E	67851
Beta #69A	45 550	17	6S	27E	67852
Beta #70	45 551	17	6S	27E	67853
Beta #71	45 552	17	6S	27E	67854
Beta #72A	45 553	17	6S	27E	67855
Beta #73	45 554	17	6S	27E	67856
Beta #74A	45 555	17	6S	27E	67857
Beta #75	45 556	17	6S	27E	67858
Beta #76	45 557	17	6S	27E	67859
Beta #77	45 558	17	6S	27E	67860
Beta #78	45 559	17	6S	27E	67861
Beta 81R	410 357	18	6S	27E	289517 ✓
Beta 83A	410 359	18	6S	27E	67866 } ✓
Beta 84A	410 361	18	6S	27E	67867 } ✓
Beta 85R	410 363	18	6S	27E	289518 ✓
Beta 86A	410 365	18	6S	27E	67869 ✓
Beta 87R	410 367	18	6S	27E	289519 ✓
Beta 88A	410 369	18	6S	27E	67871 ✓
Beta 89R	410 371	18	6S	27E	289520 } ✓
Beta 90R	410 373	18	6S	27E	289521 } ✓
Beta 92R	410 375	18	6S	27E	289522 } ✓
Beta 94	431 608	18	6S	27E	309596 ✓
Burgermeister-A	410 475	11	6S	26E	67597 ✓
Bush 17A	53 371	23	6S	26E	67600 } ✓
Bush 18A	53 372	23	6S	26E	67601 } ✓
Bush 19A	53 373	23	6S	26E	67602 } ✓
Bush 20A	53 374	23	6S	26E	67603 } ✓
Bush 21A	53 375	23	6S	26E	67604 } ✓
Bush 22A	53 376	23	6S	26E	67605 } ✓
Bush 23A	53 377	23	6S	26E	67606 } ✓
Bush 24A	53 378	23	6S	26E	67607 } ✓
Bush 25A	53 379	14	6S	26E	67608 } ✓
Bush 26A	53 380	14	6S	26E	67609 } ✓
Bush 27A	53 381	14	6S	26E	67610 } ✓

RECEIVED
 BUREAU OF
 LAND MANAGEMENT
 JUL 24 9 50 AM '96
 ARIZONA
 STATE OFFICE
 PHOENIX, ARIZONA

CLAIM NAME	BOOK & PAGE	Sec.	T	AMC NUMBER
------------	-------------	------	---	------------

Bush 28A	53 382	14	6S	26E	67611
Bush 29A	53 383	14	6S	26E	67612
Bush 30A	53 384	14	6S	26E	67613
Bush 31A	53 385	14	6S	26E	67614
Bush 32A	53 386	14	6S	26E	67615
Bush 33A	53 387	14	6S	26E	67616
Bush 34A	53 388	14	6S	26E	67617
Bush 35A	53 389	14	6S	26E	67618
Bush 36A	53 390	14	6S	26E	67619

Con. Metals No. 6R	411 241	12	6S	26E	290504
Con. Metals No. 7R	411 243	12	6S	26E	290505

Con. Metals No. 8A	410 433	12	6S	26E	67623
Con. Metals No. 9A	410 435	12	6S	26E	67624
Con. Metals No. 10A	410 437	12	6S	26E	67625
Con. Metals No. 11A	410 439	12	6S	26E	67626
Con. Metals No. 12A	410 441	12	6S	26E	67627
Con. Metals No. 15A	410 443	12	6S	26E	67628
Con. Metals No. 16A	410 445	12	6S	26E	67629
Con. Metals No. 17A	410 447	12	6S	26E	67630
Con. Metals No. 18A	410 449	12	6S	26E	67631

Con. Metals No. 20A	410 451	12	6S	26E	67633
---------------------	---------	----	----	-----	-------

Coors A	410 471	12	6S	26E	67634
---------	---------	----	----	-----	-------

Delta No. 54	47 574	9	6S	27E	67738
Delta No. 55	51 469	9	6S	27E	67739
Delta No. 56	51 470	9	6S	27E	67740
Delta No. 57	46 185	16	6S	27E	67741
Delta No. 58	46 186	9	6S	27E	67742
Delta No. 59	46 187	16	6S	27E	67743
Delta No. 60	46 188	9	6S	27E	67744
Delta No. 61	46 189	9	6S	27E	67745
Delta 62	46 190	9	6S	27E	67746
Delta No. 63	51 468	9	6S	27E	67747
Delta No. 65	51 466	9	6S	27E	67748
Delta No. 67	51 467	9	6S	27E	67749

Epsilon No. 51	51 38	9	6S	27E	67750
Epsilon No. 52	51 39	9	6S	27E	67751

Gamma No. 83R	410 345	18	6S	27E	289512
Gamma No. 85R	410 347	18	6S	27E	289513
Gamma No. 87R	410 349	7	6S	27E	289514

RECEIVED
 BUREAU OF
 LAND MANAGEMENT
 96. MAY 05 6
 ARIZONA
 STATE OFFICE
 PHOENIX, ARIZONA

CLAIM NAME	BOOK & PAGE	Sec.	T	AMC NUMBER
------------	-------------	------	---	------------

Gamma No. 89R	410 351	7	6S	27E	289515
Gamma No. 91R	410 353	7	6S	27E	289516
Gamma #63	47 519	17	6S	27E	67877
Gamma #65	45 472	17	6S	27E	67878
Gamma #66	45 473	17	6S	27E	67879
Gamma #67	45 474	17	6S	27E	67880
Gamma #68	45 475	17	6S	27E	67881
Gamma #69	45 476	17	6S	27E	67882
Gamma #70	45 477	17	6S	27E	67883
Gamma No. 71	51 454	17	6S	27E	67884
Gamma No. 72	51 455	17	6S	27E	67885
Gamma #73	45 480	17	6S	27E	67886
Gamma #74	45 481	17	6S	27E	67887
Garoga 4A	416 948	3	6S	27E	67755
Garoga 5A	416 950	3	6S	27E	67756
Garoga 6A	416 952	3	6S	27E	67757
Garoga 7A	416 954	3	6S	27E	67758
Garoga 8A	416 956	9	6S	27E	67759
Garoga 9A	416 958	9	6S	27E	67760
Garoga 10A	416 960	9	6S	27E	67761
Garoga 11A	416 962	9	6S	27E	67762
Garoga 12A	416 964	9	6S	27E	67763
Garoga 13A	416 966	10	6S	27E	67764
Garoga 14A	416 968	10	6S	27E	67765
Garoga 15A	416 970	10	6S	27E	67766
Garoga 16A	416 972	10	6S	27E	67767
Garoga #17	46 60	9	6S	27E	67768
Garoga #18	46 59	9	6S	27E	67769
Garoga #19	46 58	9	6S	27E	67770
Garoga #20	46 57	9	6S	27E	67771
Garoga #21	46 56	10	6S	27E	67772
Garoga #22	46 55	10	6S	27E	67773
Garoga #23	46 54	10	6S	27E	67774
Garoga #24	46 53	10	6S	27E	67775
Garoga #25	46 52	10	6S	27E	67776
Griesdieck A	410 473	12	6S	26E	67637
Ironwood A	410 453	12	6S	26E	67638
Ithaca No. 9A	410 455	12	6S	26E	67639
Ithaca No. 12A	410 457	12	6S	26E	67640
Ithaca No. 15A	410 459	12	6S	26E	67641
Ithaca No. 20A	410 461	12	6S	26E	67642

RECEIVED
 BUREAU OF
 LAND MANAGEMENT
 JUL 24 9 58 AM '06

41

CLAIM NAME	BOOK & PAGE	Sec.	T	AMC NUMBER
------------	-------------	------	---	------------

Jinks No. 3	50 124	17	6S	27E	67893
Jinks No. 4	50 125	17	6S	27E	67894
Jinks No. 5	50 126	20	6S	27E	67895
Jinks No. 6	50 127	20	6S	27E	67896
Jinks No. 22A	410 341	18	6S	27E	67897
Jinks No. 23A	410 343	18	6S	27E	67898
Jinks No. 24	50 145	17	6S	27E	67899
Jinks No. 25	50 146	17	6S	27E	67900
Jinks No. 26	50 147	17	6S	27E	67901
Jinks No. 27	83 126	17	6S	27E	67902
Jinks No. 36	81 469	9	6S	27E	67778
Jinks No. 37	83 128	16	6S	27E	67779
Juanita A	410 333	7	6S	27E	67903
Knob Hill No. 20R	411 235	12	6S	26E	290501
Knob Hill No. 22R	411 237	12	6S	26E	290502
Lulu Belle R	411 239	12	6S	26E	290503
LS-1	405 418	33	5S	27E	283327
LS-2	405 420	33	5S	27E	283328
LS-3	405 422	33	5S	27E	283329
LS-4	405 424	33	5S	27E	283330
LS-5	405 426	33	5S	27E	283331
LS-6	405 428	33	5S	27E	283332
LS-7	405 430	33	5S	27E	283333
LS-8	405 432	33	5S	27E	283334
LS-9	405 434	33	5S	27E	283335
LS-10	405 436	33	5S	27E	283336
LS-11	405 438	33	5S	27E	283337
LS-12	405 440	33	5S	27E	283338
LS-13	405 442	33	5S	27E	283339
LS-14	405 444	33	5S	27E	283340
LS-15	405 446	33	5S	27E	283341
LS-16	405 448	33	5S	27E	283342
LS-17	405 450	3	6S	27E	283343
LS-18	405 452	3	6S	27E	283344
LS-19	405 454	3	6S	27E	283345
LS-20	405 456	3	6S	27E	283346
LS-21	410 379	12	6S	26E	289500
LS-22	410 381	11	6S	26E	289501
LS-23	410 383	12	6S	26E	289502
LS-24	410 385	11	6S	26E	289503

RECEIVED
 BUREAU OF
 LAND MANAGEMENT
 96. MAR 24 9 50 AM '96
 ARIZONA STATE OFFICE
 PHOENIX, ARIZONA

CLAIM NAME	BOOK & PAGE	Sec.	T	AMC NUMBER
------------	-------------	------	---	------------

LS-25	410 387	12	6S	26E	289504
LS-26	410 389	12	6S	26E	289505
LS-27	410 391	7	6S	27E	289506
LS-28	410 393	18	6S	27E	289507
LS-29	410 395	1	6S	26E	289508
LS-30	414 39	23	6S	26E	293492
LS-31	414 41	23	6S	26E	293493
LS-32	414 43	23	6S	26E	293494
LS-33	414 45	23	6S	26E	293495
LS-34	414 47	14	6S	26E	293496
LS-35	414 49	14	6S	26E	293497
LS-36	414 51	14	6S	26E	293498
LS-37	415 297	31	5S	27E	294346
LS-38	415 307	31	5S	27E	294347
LS-39	415 305	31	5S	27E	294348
LS-40	415 319	31	5S	27E	294349
LS-41	415 303	31	5S	27E	294350
LS-42	416 902	10	6S	27E	296318
LS-43	416 904	9	6S	27E	296319
LS-44	416 906	10	6S	27E	296320
LS-45	416 908	9	6S	27E	296321
LS-46	416 910	9	6S	27E	296322
LS-47	416 912	9	6S	27E	296323
LS-48	416 914	9	6S	27E	296324
LS-49	416 916	9	6S	27E	296325
LS-50	419 992	17	6S	27E	298849
LS-51	419 994	17	6S	27E	298850
LS-52	419 996	17	6S	27E	298851
LS-53	419 998	20	6S	27E	298852
LS-54	420 1	20	6S	27E	298853
LS-55	420 3	20	6S	27E	298854
LS-56	420 5	20	6S	27E	298855
LS-57	420 7	20	6S	27E	298856
LS-58	420 9	17	6S	27E	298857
LS-59	420 11	17	6S	27E	298858
LS-60	420 13	17	6S	27E	298859
LS-61	420 45	6	6S	27E	298860
LS-62	471 421	18	6S	27E	329037
LS-63	471 423	18	6S	27E	329038
LS-64	471 425	18	6S	27E	329039
LS-65	471 427	18	6S	27E	329040

ARIZONA
STATE OFFICE
PHOENIX, ARIZONA

RECEIVED
BUREAU OF
LAND MANAGEMENT
JUL 24 9 50 AM '96

CLAIM NAME	BOOK & PAGE	Sec.	T	AMC NUMBER
------------	-------------	------	---	------------

Pond #4	45 306	33	5S	27E	67797
Pond #5	45 307	33	5S	27E	67798
Pond #6	45 308	33	5S	27E	67799
Pond #7	45 309	33	5S	27E	67800
Pond #8	45 310	33	5S	27E	67801
Pond #9	45 311	33	5S	27E	67802
Pond #10	45 312	33	5S	27E	67803
Pond #11	45 313	33	5S	27E	67804
Pond #12	45 314	33	5S	27E	67805
Pond #13	45 315	33	5S	27E	67806
Pond #14	45 316	33	5S	27E	67807
Pond #15	45 317	33	5S	27E	67808
Pond #16	45 318	33	5S	27E	67809
Pond #17	45 319	33	5S	27E	67810
Pond #18	45 320	33	5S	27E	67811

Round Ridge 1R	410 335	18	6S	27E	289509
Round Ridge 2R	410 337	18	6S	27E	289510
Round Ridge 3R	410 339	18	6S	27E	289511

Scalper 7A	416 938	8	6S	27E	67819
Scalper #8	40 344	9	6S	27E	67820
Scalper 9A	416 940	9	6S	27E	67821
Scalper #10	40 346	9	6S	27E	67822
Scalper 11A	416 942	9	6S	27E	67823
Scalper #12	40 348	9	6S	27E	67824
Scalper 13A	416 944	9	6S	27E	67825
Scalper #14	40 350	9	6S	27E	67826
Scalper 15A	416 946	9	6S	27E	67827
Scalper #16	40 352	9	6S	27E	67828

Schlitz A	414 35	14	6S	26E	67656
-----------	--------	----	----	-----	-------

Senorbac 17A	415 291	31	5S	27E	67544
Senorbac 18A	415 289	31	5S	27E	67545
Senorbac 19A	415 281	31	5S	27E	67546
Senorbac 20A	415 283	31	5S	27E	67547
Senorbac 21A	415 293	31	5S	27E	67548
Senorbac 22A	415 295	31	5S	27E	67549
Senorbac 23A	415 299	31	5S	27E	67550
Senorbac 24A	415 301	31	5S	27E	67551

Senorbac 26A	415 323	31	5S	27E	67553
Senorbac 27A	415 325	31	5S	27E	67554
Senorbac 28A	415 321	31	5S	27E	67555
Senorbac 29A	415 315	31	5S	27E	67556

RECEIVED
 BUREAU OF
 LAND MANAGEMENT
 9 50 AM '96
 ARIZONA
 STATE OFFICE
 PHOENIX, ARIZONA

41

CLAIM NAME	BOOK & PAGE	Sec.	T	AMC NUMBER
------------	-------------	------	---	------------

Senorbac 30A	415 317	31	5S	27E	67557
Senorbac 31A	415 329	31	5S	27E	67558
Senorbac 32A	415 327	31	5S	27E	67559
Senorbac 34A	415 331	31	5S	27E	67560
Senorbac 35A	415 333	31	5S	27E	67561
Senorbac 36A	415 309	32	5S	27E	67562

RECEIVED
 BUREAU OF
 LAND MANAGEMENT
 JUL 24 9 50 AM '96
 ARIZONA
 STATE OFFICE
 PHOENIX, ARIZONA

4

EXHIBIT B
LONE STAR MINING DISTRICT
 Graham County

[LODE (210)]

CLAIM NAME	BOOK & PAGE	Sec.	T	R	AMC NUMBER
M1	448 441	15	6S	27E	321860
M2	448 443	15	6S	27E	321861
M3	448 445	15	6S	27E	321862
M4	448 447	15	6S	27E	321863
M5	448 449	15	6S	27E	321864
M6	448 451	15	6S	27E	321865
M7	448 453	15	6S	27E	321866
M8	448 455	15	6S	27E	321867
M9	448 457	15	6S	27E	321868
M10	448 459	15	6S	27E	321869
M11	448 461	15	6S	27E	321870
M12	448 463	15	6S	27E	321871
M13	448 465	15	6S	27E	321872
M14	448 467	15	6S	27E	321873
M15	448 469	15	6S	27E	321874
M16	448 471	15	6S	27E	321875
M17	448 473	15	6S	27E	321876
M18	448 475	15	6S	27E	321877
M19	463 593	15	6S	27E	326843
M20	463 595	15	6S	27E	326844
M21	463 597	15	6S	27E	326845
M22	463 599	15	6S	27E	326846
M23	463 601	14	6S	27E	326847
M24	463 603	14	6S	27E	326848
M25	463 605	14	6S	27E	326849
M26	463 607	14	6S	27E	326850
M27	463 609	14	6S	27E	326851
M28	463 611	14	6S	27E	326852
M29	463 613	14	6S	27E	326853
M30	463 615	14	6S	27E	326854
M31	463 617	14	6S	27E	326855
M32	463 619	14	6S	27E	326857
M33	463 621	14	6S	27E	326858
M34	463 623	14	6S	27E	326859
M35	463 625	14	6S	27E	326860
M36	463 627	14	6S	27E	326861
M37	448 477	10	6S	27E	321878
M38	448 479	10	6S	27E	321879

ARIZONA
 STATE OFFICE
 PHOENIX, ARIZONA

RECEIVED
 BUREAU OF
 LAND MANAGEMENT
 Jul 24 9 50 AM '96

26

CLAIM NAME	BOOK & PAGE	Sec.	T	AMC NUMBER
------------	-------------	------	---	------------

M39	448 481	15	6S	27E	321880
M40	448 483	15	6S	27E	321881
M41	448 485	15	6S	27E	321882
M42	448 487	15	6S	27E	321883
M43	448 489	15	6S	27E	321884
M44	448 491	15	6S	27E	321885
M45	448 493	15	6S	27E	321886
M46	448 495	15	6S	27E	321887
M47	448 497	15	6S	27E	321888
M48	448 499	15	6S	27E	321889
M49	448 501	15	6S	27E	321890
M50	448 503	15	6S	27E	321891
M51	448 505	15	6S	27E	321892
M52	448 507	15	6S	27E	321893
M53	448 509	15	6S	27E	321894
M54	448 511	15	6S	27E	321895
M55	463 629	15	6S	27E	326856 ✓
M56	452 54	11	6S	27E	324229 ✓
M57	463 631	15	6S	27E	326862 ✓
M58	452 56	11	6S	27E	324230 ✓
M59	463 633	14	6S	27E	326863 ✓
M60	452 58	11	6S	27E	324231 ✓
M61	463 635	14	6S	27E	326864 ✓
M62	452 60	11	6S	27E	324232 ✓
M63	463 637	14	6S	27E	326865 ✓
M64	452 62	11	6S	27E	324233 ✓
M65	463 639	14	6S	27E	326866 ✓
M66	452 64	11	6S	27E	324234 ✓
M67	463 641	14	6S	27E	326867 ✓
M68	452 66	11	6S	27E	324235 ✓
M69	463 643	14	6S	27E	326868 ✓

ARIZONA
STATE OFFICE
PHOENIX, ARIZONA

RECEIVED
BUREAU OF
LAND MANAGEMENT
JUL 24 9 51 AM '96

CLAIM NAME	BOOK & PAGE	Sec.	T	AMC NUMBER
------------	-------------	------	---	------------

M70	452 68	11	6S	27E	324236 ✓
M71	463 645	14	6S	27E	326869 ✓
M72	452 70	11	6S	27E	324237 ✓
M73	448 513	10	6S	27E	321896
M74	448 515	10	6S	27E	321897
M76	448 519	10	6S	27E	321899
M75	448 517	10	6S	27E	321898
M77	448 521	10	6S	27E	321900
M78	448 523	10	6S	27E	321901
M79	448 525	10	6S	27E	321902 ✓
M80	448 527	10	6S	27E	321903
M81	448 529	10	6S	27E	321904
M82	448 531	10	6S	27E	321905
M83	448 533	10	6S	27E	321906
M84	448 535	10	6S	27E	321907
M85	448 537	10	6S	27E	321908
M86	448 539	10	6S	27E	321909
M87	448 541	11	6S	27E	321910
M88	448 543	11	6S	27E	321911
M89	448 545	11	6S	27E	321912 ✓
M90	448 547	11	6S	27E	321913
M91	448 549	11	6S	27E	321914
M92	448 551	11	6S	27E	321915
M93	448 553	11	6S	27E	321916
M94	448 555	11	6S	27E	321917
M95	448 557	11	6S	27E	321918
M96	448 559	11	6S	27E	321919
M97	448 561	11	6S	27E	321920
M98	448 563	11	6S	27E	321921
M99	448 565	11	6S	27E	321922 ✓
M100	448 567	11	6S	27E	321923
M101	448 569	11	6S	27E	321924
M102	448 571	11	6S	27E	321925
M103	448 573	11	6S	27E	321926
M104	448 575	11	6S	27E	321927
M105	448 577	10	6S	27E	321928
M106	448 579	10	6S	27E	321929
M107	448 581	10	6S	27E	321930
M108	448 583	10	6S	27E	321931
M109	448 585	10	6S	27E	321932 ✓
M110	448 587	11	6S	27E	321933
M111	448 589	11	6S	27E	321934
M112	448 591	11	6S	27E	321935 ✓

ARIZONA
STATE OFFICE
PHOENIX, ARIZONA

RECEIVED
BUREAU OF
LAND MANAGEMENT
JUL 24 9 51 AM '96

CLAIM NAME

BOOK & PAGE

Sec.

T

AMC NUMBER

M113	448 593	11	6S	27E	321936
M114	448 595	11	6S	27E	321937
M115	448 597	11	6S	27E	321938
M116	448 599	11	6S	27E	321939
M117	448 601	11	6S	27E	321940
M118	448 603	11	6S	27E	321941
M119	448 605	10	6S	27E	321942
M120	448 607	10	6S	27E	321943
M121	448 609	11	6S	27E	321944
M122	448 611	11	6S	27E	321945
M123	448 613	11	6S	27E	321946
M124	448 615	11	6S	27E	321947
M125	448 617	9	6S	27E	321948
M126	448 619	9	6S	27E	321949

M145	463 647	22	6S	27E	326870
M146	463 649	22	6S	27E	326871
M147	463 651	22	6S	27E	326872
M148	463 653	22	6S	27E	326873
M149	463 655	22	6S	27E	326874
M150	463 657	22	6S	27E	326875
M151	463 659	22	6S	27E	326876
M152	463 661	22	6S	27E	326877
M153	463 663	22	6S	27E	326878
M154	463 665	22	6S	27E	326879
M155	463 667	22	6S	27E	326880
M156	463 669	22	6S	27E	326881
M157	463 671	22	6S	27E	326882
M158	463 673	22	6S	27E	326883
M159	463 675	22	6S	27E	326884
M160	463 677	22	6S	27E	326885
M161	463 679	22	6S	27E	326886
M162	463 681	22	6S	27E	326887
M163	463 683	23	6S	27E	326888
M164	463 685	23	6S	27E	326889
M165	463 687	23	6S	27E	326890
M166	463 689	23	6S	27E	326891
M167	463 691	23	6S	27E	326892
M168	463 693	23	6S	27E	326893
M169	463 695	23	6S	27E	326894
M170	463 697	23	6S	27E	326895
M171	463 699	23	6S	27E	326896
M172	463 701	23	6S	27E	326897
M173	463 703	23	6S	27E	326898
M174	463 705	23	6S	27E	326899
M175	463 707	23	6S	27E	326900

ARIZONA
STATE OFFICE
PHOENIX, ARIZONA

RECEIVED
BUREAU OF
LAND MANAGEMENT
JUL 24 9 51 AM '96

CLAIM NAME

BOOK & PAGE

Sec.

T

AMC NUMBER

M176	463 709	23	6S	27E	326901
M177	463 711	23	6S	27E	326902
M178	463 713	23	6S	27E	326903
M188	463 715	22	6S	27E	326904
M189	463 717	22	6S	27E	326905
M190	463 719	22	6S	27E	326906
M191	463 721	22	6S	27E	326907
M192	463 723	22	6S	27E	326908
M193	463 725	22	6S	27E	326909
M194	463 727	22	6S	27E	326910
M195	463 729	22	6S	27E	326911
M196	463 731	22	6S	27E	326912
M197	463 733	22	6S	27E	326913
M199	463 735	22	6S	27E	326914
M200	463 737	22	6S	27E	326915
M201	463 739	22	6S	27E	326916
M202	463 741	22	6S	27E	326917
M203	463 743	22	6S	27E	326918
M204	463 745	22	6S	27E	326919
M205	463 747	22	6S	27E	326920
M206	463 749	22	6S	27E	326921
M207	488 141	21	6S	27E	333390
M208	488 143	21	6S	27E	333391
M209	488 145	21	6S	27E	333392
M210	488 147	21	6S	27E	333393
M211	488 149	21	6S	27E	333394
M212	488 151	21	6S	27E	333395
M213	488 153	21	6S	27E	333396
M214	488 155	21	6S	27E	333397
M215	488 157	21	6S	27E	333398
M216	488 159	21	6S	27E	333399
M217	488 161	21	6S	27E	333400
M218	488 163	21	6S	27E	333401
M219	488 165	21	6S	27E	333402
M220	488 167	21	6S	27E	333403
M221	488 169	21	6S	27E	333404
M222	488 171	21	6S	27E	333405
M223	488 173	21	6S	27E	333406
M224	488 175	21	6S	27E	333407
M225	488 177	21	6S	27E	333408
M226	488 179	21	6S	27E	333409
M227	488 181	21	6S	27E	333410
M228	488 183	21	6S	27E	333411

ARIZONA
STATE OFFICE
PHOENIX, ARIZONA

RECEIVED
BUREAU OF
LAND MANAGEMENT
JUL 24 9 51 AM '96

CLAIM NAME	BOOK & PAGE	Sec.	T	AMC NUMBER
------------	-------------	------	---	------------

M229	488 185	21	6S	27E	333412
M230	488 187	21	6S	27E	333413
M231	488 189	21	6S	27E	333414
M232	488 191	21	6S	27E	333415
M233	488 193	21	6S	27E	333416
M234	488 195	21	6S	27E	333417
M235	488 197	21	6S	27E	333418
M236	488 199	16	6S	27E	333419
M237	488 201	16	6S	27E	333420
M238	488 203	16	6S	27E	333421

RECEIVED
 BUREAU OF
 LAND MANAGEMENT
 JUL 24 9 51 AM '96
 ARIZONA
 STATE OFFICE
 PHOENIX, ARIZONA

EXHIBIT C
LONE STAR MINING DISTRICT
 Graham County

[LODE (81)]

CLAIM NAME	BOOK & PAGE	Sec.	T	R	AMC NUMBER
Mas No. 9	249 269	27	6S	26E	67657
Mas No. 10	249 270	27	6S	26E	67658
Mas No. 11	249 271	27	6S	26E	67659
Mas No. 12	249 272	27	6S	26E	67660
Mas No. 13	249 273	27	6S	26E	67661
Mas No. 14	249 274	27	6S	26E	67662
Mas No. 15	249 275	27	6S	26E	67663
Mas No. 16	249 276	27	6S	26E	67664
Mas No. 17	249 277	27	6S	26E	67665
Mas No. 18	249 278	27	6S	26E	67666
Mas No. 19	249 279	34	6S	26E	67667
Mas No. 20	249 280	34	6S	26E	67668
Mas No. 21	249 281	34	6S	26E	67669
Mas No. 22	249 282	34	6S	26E	67670
Mas No. 23	249 283	34	6S	26E	67671
Mas No. 24	249 284	34	6S	26E	67672
Mas No. 25	249 285	34	6S	26E	67673
Mas No. 26	249 286	34	6S	26E	67674
Mas No. 27	249 287	34	6S	26E	67675
Mas No. 28	249 288	34	6S	26E	67676
Mas No. 29	249 289	34	6S	26E	67677
Mas No. 30	249 290	34	6S	26E	67678
Mas No. 31	249 291	34	6S	26E	67679
Mas No. 32	249 292	34	6S	26E	67680
Mas No. 33	249 293	34	6S	26E	67681
Mas No. 34	249 294	34	6S	26E	67682
Mas No. 35	249 295	34	6S	26E	67683
Mas No. 36	249 296	34	6S	26E	67684
Mas No. 45	249 297	27	6S	26E	67685
Mas No. 46	249 298	27	6S	26E	67686
Mas No. 47	249 299	27	6S	26E	67687
Mas No. 48	249 300	27	6S	26E	67688
Mas No. 49	249 301	27	6S	26E	67689
Mas No. 50	249 302	27	6S	26E	67690
Mas No. 51	249 303	27	6S	26E	67691
Mas No. 52	249 304	27	6S	26E	67692
Mas No. 53	249 305	27	6S	26E	67693
Mas No. 54	249 306	27	6S	26E	67694
Mas No. 55	249 307	27	6S	26E	67695
Mas No. 56	249 308	27	6S	26E	67696

ARIZONA STATE OFFICE
 PHOENIX, ARIZONA

JUL 24 9 51 AM '96

RECEIVED
 BUREAU OF
 LAND MANAGEMENT

CLAIM NAME

BOOK & PAGE

Sec.

T

AMC NUMBER

Mas No. 57	249 309	27	6S	26E	67697
Mas No. 58	249 310	27	6S	26E	67698
Mas No. 59	249 311	27	6S	26E	67699
Mas No. 60	249 312	27	6S	26E	67700
Mas No. 61	249 313	27	6S	26E	67701
Mas No. 62	249 314	27	6S	26E	67702
Mas No. 63	249 315	27	6S	26E	67703
Mas No. 64	249 316	27	6S	26E	67704
Mas No. 65	249 317	27	6S	26E	67705
Mas No. 66	249 318	27	6S	26E	67706
Mas No. 67	249 319	27	6S	26E	67707
Mas No. 68	249 320	27	6S	26E	67708
Mas No. 69	249 321	27	6S	26E	67709
Mas No. 70	249 322	27	6S	26E	67710
Mas No. 71	249 323	27	6S	26E	67711
Mas No. 72	249 324	34	6S	26E	67712
Mas No. 73	249 325	28	6S	26E	67713
Mas No. 74	249 326	28	6S	26E	67714
Mas No. 75	249 327	28	6S	26E	67715
Mas No. 76	249 328	28	6S	26E	67716
Mas No. 77	249 329	28	6S	26E	67717
Mas No. 78	249 330	28	6S	26E	67718
Mas No. 79	249 331	28	6S	26E	67719
Mas No. 80	249 332	28	6S	26E	67720
Mas No. 81	249 333	28	6S	26E	67721
Mas No. 82	249 334	28	6S	26E	67722
Mas No. 83	249 335	33	6S	26E	67723
Mas No. 84	249 336	33	6S	26E	67724
Mas No. 85	249 337	33	6S	26E	67725
Mas No. 86	249 338	33	6S	26E	67726
Mas No. 87	249 339	33	6S	26E	67727
Mas No. 88	249 340	33	6S	26E	67728
Mas No. 89	249 341	33	6S	26E	67729
Mas No. 90	249 342	33	6S	26E	67730
Mas No. 91	249 343	33	6S	26E	67731
Mas No. 92	249 344	33	6S	26E	67732
Mas No. 93	249 345	33	6S	26E	67733
Mas No. 94	249 346	33	6S	26E	67734
Mas No. 96	249 348	33	6S	26E	67735
Mas No. 98	249 349	33	6S	26E	67736
Mas No. 100	249 350	33	6S	26E	67737

ARIZONA
STATE OFFICE
PHOENIX, ARIZONA

JUL 24 9 51 AM '96

RECEIVED
BUREAU OF
LAND MANAGEMENT

UNITED STATES
DEPARTMENT OF THE INTERIOR
BUREAU OF LAND MANAGEMENT

RECEIPT AND ACCOUNTING ADVICE

NO. **2228648**

TC/AZ 07/25/96

Subject: CLAIM MAINTENANCE FEE 1997 (659) 2 0 13 65,900.00

Applicant:

PHELPS DODGE
4521 U.S. HIGHWAY 191
MORENCI, AZ 85540-9795

Remitter: SAME AS CK. #59152

Assignor:

LEASE MANAGEMENT DATA NEW UPDATE PAYMENT

ORIGINAL SERIAL NO.	ASG.	TYPE	ST.	CTY.	FUND SYMBOL	ACRES/UNITS	RATE
AMD 67596, ET AL							

AMOUNT	ANV. DATE	EXP. DATE	BILL CYC.	S/C	DISTRICT	NEXT BILL	MISC. DATA	U of M	ACTUAL UNITS

ASSIGNMENT SERIAL NO.	ASG.	TYPE	ST.	CTY.	FUND SYMBOL	ACRES/UNITS	RATE

AMOUNT	ANV. DATE	EXP. DATE	BILL CYC.	S/C	DISTRICT	NEXT BILL	MISC. DATA	U of M	ACTUAL UNITS

APPLY REMITTANCE			
ACTION	FUND SYMBOL	CTY.	AMOUNT
FILING FEE			
RENTAL			
UNEARNED			
REFUND			
TOTAL			
AMOUNT DUE			

Remarks:

BY: _____ DATE: _____

- Lease in Escrow?
- KGS? Of Interest?
- Auto Escalates? Operating Rights?
- Auto Renew? Operator
- Bond Filed?

FOR MMS USE ONLY		
BILLEE	NUMBER	FOREST REFUGE
OCS SECTION		
CODE		

UNITED STATES
DEPARTMENT OF THE INTERIOR
BUREAU OF LAND MANAGEMENT

RECEIPT AND ACCOUNTING ADVICE

NO. 2228648

TC/AZ 07/25/96

Subject: CLAIM MAINTENANCE FEE 1997 (659)

2 8 13

65,900.00

Applicant:

PHELPS DODGE
4521 U.S. HIGHWAY 191
MORENCI, AZ 85540-9795

Remitter: SAME AS CK. #59152

Assignor:

LEASE MANAGEMENT DATA NEW UPDATE PAYMENT

ORIGINAL SERIAL NO.	ASG.	TYPE	ST.	CTY.	FUND SYMBOL	ACRES/UNITS	RATE
AMC 67596, ET AL							

AMOUNT	ANV. DATE	EXP. DATE	BILL CYC.	S/C	DISTRICT	NEXT BILL	MISC. DATA	U of M	ACTUAL UNITS

ASSIGNMENT SERIAL NO.	ASG.	TYPE	ST.	CTY.	FUND SYMBOL	ACRES/UNITS	RATE

AMOUNT	ANV. DATE	EXP. DATE	BILL CYC.	S/C	DISTRICT	NEXT BILL	MISC. DATA	U of M	ACTUAL UNITS

APPLY REMITTANCE				Remarks:	67819-67842	290501-290502
ACTION	FUND SYMBOL	CTY.	AMOUNT			
FILING FEE				67544-67551	67844-67861	293492-293495
RENTAL				67553-67562	67866-67867	294346-294355
UNEARNED				67596-67597	67869	296318-296325
REFUND				67600-67619	67871	298849-298860
TOTAL				67623-67631	67877-67887	309596
AMOUNT DUE				67633-67634	67893-67903	321860-32194
				67637-67642	101235-101288	324229-3242
				67654-67751	101290-101296	326843-326921
				67755-67776	267894	329037-32906
				67778-67811	283327-283346	333390-33342
					289500-289522	DATE: 5/1

Lease in Escrow?
 KGS?
 Auto Escalates?
 Auto Renew?

Of Interest?
 Operating Rights?
 Operator
 Bond Filed?

FOR MMS USE ONLY

BILLEE	FOREST REFUGE
NUMBER	
OCS SECTION	
CODE	

66892
101235
267894
283327
289500
290501
293492
294346
296318
298849
309596
SR

June 16, 1995

U.S. Department of Interior
Bureau of Land Management
Arizona State Office
P.O. Box 16563
Phoenix, AZ 85014

RE: Payment of Annual Maintenance Fee

Gentlemen:

This will serve as notice that Phelps Dodge Mining Company, a division of Phelps Dodge Corporation, whose address for the purposes of this filing is 4521 U.S. Highway 191, Morenci, AZ 85540-9795, intends to hold the mining claims and/or mill sites described on Exhibit A attached hereto for the assessment year ending September 1, 1996 by payment of the annual maintenance fee of \$100 per claim or site. Payment of such amount is made herewith for such assessment year for each of the claims and sites the name and BLM serial number of which, and the book and page or index number of recording of the location notice in the official records of Graham County, Arizona, of which, is set forth on Exhibit A attached hereto and by this reference incorporated herein.

PHELPS DODGE MINING COMPANY, a division of Phelps Dodge Corporation


By GL Jones
Gary L. Jones, (602) 865-4521, X208

PHOENIX, ARIZONA
9:00 AM

JUN 19 '95

STATE OF ARIZONA)
) ss.
County of Greenlee)

The foregoing instrument was acknowledged before me this 9th day of June, 1995, by Gary L. Jones, Property & Water Administrator, Morenci Branch of PHELPS DODGE MINING COMPANY, a division of Phelps Dodge Corporation, a New York Corporation, for and on behalf of the corporation.



By Linda M. Stacy
Notary Public

8/8/95 @
ENTERED IN COMPUTER
1996 Maintenance fee
AC PR

EXHIBIT A
LONE STAR MINING DISTRICT
Graham County

[LODE (368)]

Name of Claim	Recorded		Location Notice			AMC Serial Number
	Book	Page	Sec.	Township	Range	
A-1A ✓	410	469	12	6S	26E	67596 ✓
Ace 1A	415	311	31	5S	27E	101235
Ace 2A	415	287	31	5S	27E	101236
Ace 3A	415	285	31	5S	27E	101237
Ace 4A	415	313	31	5S	27E	101238
Ace 5A	416	918	9	6S	27E	101239
Ace 6A	416	920	9	6S	27E	101240
Ace 7A	416	922	9	6S	27E	101241
Ace 8A	416	924	9	6S	27E	101242
Ace 9A	416	926	9	6S	27E	101243
Ace 10A	416	928	9	6S	27E	101244
Ace 11A	416	930	9	6S	27E	101245
Ace 12A	416	932	9	6S	27E	101246
Ace 13A	416	934	9	6S	27E	101247
Ace 14A	416	936	9	6S	27E	101248
Ace No. 15	324	264	9	6S	27E	101249
Ace No. 16	324	266	18	6S	27E	101250
Ace No. 17	324	268	17	6S	27E	101251
Ace 18A	410	355	18	6S	27E	101252
Ace 19A	414	31	14	6S	26E	101253
Ace 20A	414	33	14	6S	26E	101254
Ace No. 21	324	276	1	6S	26E	101255
Ace No. 22	324	278	1	6S	26E	101256
Ace No. 23	324	280	1	6S	26E	101257
Ace No. 24	324	282	1	6S	26E	101258
Ace No. 25	324	284	1	6S	26E	101259
Ace No. 26	324	286	1	6S	26E	101260
Ace No. 27	324	288	1	6S	26E	101261
Ace No. 28	324	290	1	6S	26E	101262
Ace No. 29	324	292	1	6S	26E	101263
Ace No. 30	324	294	1	6S	26E	101264
Ace No. 31	324	296	1	6S	26E	101265
Ace No. 32	324	298	6	6S	27E	101266
Ace No. 33	324	300	6	6S	27E	101267
Ace No. 34	324	302	6	6S	27E	101268
Ace No. 35	324	304	1	6S	26E	101269
Ace No. 36	324	306	1	6S	26E	101270
Ace No. 37	324	308	6	6S	27E	101271
Ace No. 38	324	310	6	6S	27E	101272
Ace No. 39	324	312	6	6S	27E	101273
Ace No. 40	324	314	6	6S	27E	101274
Ace No. 41	324	316	6	6S	27E	101275
Ace No. 42	324	318	6	6S	27E	101276
Ace No. 43	324	320	6	6S	27E	101277
Ace No. 44	324	322	6	6S	27E	101278
Ace No. 45	324	324	6	6S	27E	101279
Ace No. 46	324	326	6	6S	27E	101280
Ace No. 47	324	328	6	6S	27E	101281
Ace 48A	410	397	11	6S	26E	101282
Ace 49A	410	399	11	6S	26E	101283
Ace 50A	410	401	11	6S	26E	101284
Ace 51A	478	241	11	6S	26E	101285
Ace 52A	478	243	11	6S	26E	101286
Ace 53A	478	245	11	6S	26E	101287
Ace 54A	478	247	2	6S	26E	101288
Ace 55A ✓	478	249	2	6S	26E	267894 ✓
Ace 56A	410	413	1	6S	26E	101290
Ace 57A	478	251	1	6S	26E	101291
Ace 58A	410	417	1	6S	26E	101292
Ace 59A	410	419	1	6S	26E	101293
Ace 60A	410	421	1	6S	26E	101294
Ace 61A	410	423	1	6S	26E	101295
Ace 62A	410	425	1	6S	26E	101296

RECEIVED
 B.L.M. AZ STATE OFFICE
 JUN 19 1995
 9:00 A.M.
 PHOENIX, ARIZONA

RECEIVED
 B.L.M. AZ STATE OFFICE
 JUN 19 1995
 9:00 A.M.
 PHOENIX, ARIZONA

(62) 5

RECEIVED
 B.L.M. AZ STATE OFFICE
 JUN 19 1995
 9:00 A.M.
 PHOENIX, ARIZONA

Name of Claim	Recorded		Location Notice			AMC
	Book	Page	Sec.	Township	Range	Serial Number
Alpha 61A	420	29	20	6S	27E	67829
Alpha 62A	420	31	20	6S	27E	67830
Alpha 63A	420	33	20	6S	27E	67831
Alpha 64A	420	35	20	6S	27E	67832
Alpha 65A	420	37	20	6S	27E	67833
Alpha 66A	420	39	20	6S	27E	67834
Alpha 67A	420	41	20	6S	27E	67835
Alpha 68A	420	43	20	6S	27E	67836
Alpha #69	46	30	20	6S	27E	67837
Alpha #70	46	31	20	6S	27E	67838
Alpha #71	46	32	20	6S	27E	67839
Alpha #72	46	33	20	6S	27E	67840
Alpha #73	46	34	20	6S	27E	67841
Alpha #74	46	35	20	6S	27E	67842
Beta #61A	45	542	20	6S	27E	67844
Beta #62	45	543	20	6S	27E	67845
Beta #63A	45	544	20	6S	27E	67846
Beta #64	45	545	17	6S	27E	67847
Beta #65A	45	546	17	6S	27E	67848
Beta #66	45	547	17	6S	27E	67849
Beta #67A	45	548	17	6S	27E	67850
Beta #68	45	549	17	6S	27E	67851
Beta #69A	45	550	17	6S	27E	67852
Beta #70	45	551	17	6S	27E	67853
Beta #71	45	552	17	6S	27E	67854
Beta #72A	45	553	17	6S	27E	67855
Beta #73	45	554	17	6S	27E	67856
Beta #74A	45	555	17	6S	27E	67857
Beta #75	45	556	17	6S	27E	67858
Beta #76	45	557	17	6S	27E	67859
Beta #77	45	558	17	6S	27E	67860
Beta #78	45	559	17	6S	27E	67861
Beta 81R	410	357	18	6S	27E	289517
Beta 83A	410	359	18	6S	27E	67866
Beta 84A	410	361	18	6S	27E	67867
Beta 85R	410	363	18	6S	27E	289518
Beta 86A	410	365	18	6S	27E	67869
Beta 87R	410	367	18	6S	27E	289519
Beta 88A	410	369	18	6S	27E	67871
Beta 89R	410	371	18	6S	27E	289520
Beta 90R	410	373	18	6S	27E	289521
Beta 92R	410	375	18	6S	27E	289522
Beta 94	431	608	18	6S	27E	309596
Burgermeister-A	410	475	11	6S	26E	67597
Bush 17A	53	371	23	6S	26E	67600
Bush 18A	53	372	23	6S	26E	67601
Bush 19A	53	373	23	6S	26E	67602
Bush 20A	53	374	23	6S	26E	67603
Bush 21A	53	375	23	6S	26E	67604
Bush 22A	53	376	23	6S	26E	67605
Bush 23A	53	377	23	6S	26E	67606
Bush 24A	53	378	23	6S	26E	67607
Bush 25A	53	379	14	6S	26E	67608
Bush 26A	53	380	14	6S	26E	67609
Bush 27A	53	381	14	6S	26E	67610

55

PHOENIX, ARIZONA
 JUN 15 1955
 9:00 A.M.

Name of Claim	Recorded		Location Notice			AMC
	Book	Page	Sec.	Township	Range	Serial Number
Bush 28A	53	382	14	6S	26E	67611
Bush 29A	53	383	14	6S	26E	67612
Bush 30A	53	384	14	6S	26E	67613
Bush 31A	53	385	14	6S	26E	67614
Bush 32A	53	386	14	6S	26E	67615
Bush 33A	53	387	14	6S	26E	67616
Bush 34A	53	388	14	6S	26E	67617
Bush 35A	53	389	14	6S	26E	67618
Bush 36A	53	390	14	6S	26E	67619
Consolidated Metals No. 6R	411	241	12	6S	26E	290504
Consolidated Metals No. 7R	411	243	12	6S	26E	290505
Consolidated Metals No. 8A	410	433	12	6S	26E	67623
Consolidated Metals No. 9A	410	435	12	6S	26E	67624
Consolidated Metals No. 10A	410	437	12	6S	26E	67625
Consolidated Metals No. 11A	410	439	12	6S	26E	67626
Consolidated Metals No. 12A	410	441	12	6S	26E	67627
Consolidated Metals No. 15A	410	443	12	6S	26E	67628
Consolidated Metals No. 16A	410	445	12	6S	26E	67629
Consolidated Metals No. 17A	410	447	12	6S	26E	67630
Consolidated Metals No. 18A	410	449	12	6S	26E	67631
Consolidated Metals No. 20A	410	451	12	6S	26E	67633
Coors A	410	471	12	6S	26E	67634
Delta No. 54	47	574	9	6S	27E	67738
Delta No. 55	51	469	9	6S	27E	67739
Delta No. 56	51	470	9	6S	27E	67740
Delta No. 57	46	185	16	6S	27E	67741
Delta No. 58	46	186	9	6S	27E	67742
Delta No. 59	46	187	16	6S	27E	67743
Delta No. 60	46	188	9	6S	27E	67744
Delta No. 61	46	189	9	6S	27E	67745
Delta 62	46	190	9	6S	27E	67746
Delta No. 63	51	468	9	6S	27E	67747
Delta No. 65	51	466	9	6S	27E	67748
Delta No. 67	51	467	9	6S	27E	67749
Epsilon No. 51	51	38	9	6S	27E	67750
Epsilon No. 52	51	39	9	6S	27E	67751
Gamma No. 83R	410	345	18	6S	27E	289512
Gamma No. 85R	410	347	18	6S	27E	289513
Gamma No. 87R	410	349	7	6S	27E	289514
Gamma No. 89R	410	351	7	6S	27E	289515
Gamma No. 91R	410	353	7	6S	27E	289516
Gamma #63	47	519	17	6S	27E	67877
Gamma #65	45	472	17	6S	27E	67878
Gamma #66	45	473	17	6S	27E	67879
Gamma #67	45	474	17	6S	27E	67880
Gamma #68	45	475	17	6S	27E	67881

RECEIVED
 JUN 19 1995
 9:00 A.M.
 PHOENIX, ARIZONA

RECEIVED
B.L.M. AZ STATE OFFICE

JUN 19 1995

9:00 A.M.
PHOENIX, ARIZONA

(46)

RECEIVED
 JUN 19 1995
 9:00 A.M.
 PHOENIX, ARIZONA

Name of Claim	Recorded		Location Notice			AMC
	Book	Page	Sec.	Township	Range	Serial Number
Gamma #69)	45	476	17	6S	27E	67882
Gamma #70)	45	477	17	6S	27E	67883
Gamma No. 71)	51	454	17	6S	27E	67884
Gamma No. 72)	51	455	17	6S	27E	67885
Gamma #73)	45	480	17	6S	27E	67886
Gamma #74)	45	481	17	6S	27E	67887
Garoga 4A	416	948	3	6S	27E	67755
Garoga 5A	416	950	3	6S	27E	67756
Garoga 6A	416	952	3	6S	27E	67757
Garoga 7A	416	954	3	6S	27E	67758
Garoga 8A	416	956	9	6S	27E	67759
Garoga 9A	416	958	9	6S	27E	67760
Garoga 10A	416	960	9	6S	27E	67761
Garoga 11A	416	962	9	6S	27E	67762
Garoga 12A	416	964	9	6S	27E	67763
Garoga 13A	416	966	10	6S	27E	67764
Garoga 14A	416	968	10	6S	27E	67765
Garoga 15A	416	970	10	6S	27E	67766
Garoga 16A	416	972	10	6S	27E	67767
Garoga #17	46	60	9	6S	27E	67768
Garoga #18	46	59	9	6S	27E	67769
Garoga #19	46	58	9	6S	27E	67770
Garoga #20	46	57	9	6S	27E	67771
Garoga #21	46	56	10	6S	27E	67772
Garoga #22	46	55	10	6S	27E	67773
Garoga #23	46	54	10	6S	27E	67774
Garoga #24	46	53	10	6S	27E	67775
Garoga #25	46	52	10	6S	27E	67776
Griesdieck A ✓	410	473	12	6S	26E	67637
Ironwood A ✓	410	453	12	6S	26E	67638
Ithaca No. 9A ✓	410	455	12	6S	26E	67639
Ithaca No. 12A ✓	410	457	12	6S	26E	67640
Ithaca No. 15A ✓	410	459	12	6S	26E	67641
Ithaca No. 20A ✓	410	461	12	6S	26E	67642
Jinks No. 3 ✓	50	124	17	6S	27E	67893
Jinks No. 4)	50	125	17	6S	27E	67894
Jinks No. 5)	50	126	20	6S	27E	67895
Jinks No. 6)	50	127	20	6S	27E	67896
Jinks No. 22A)	410	341	18	6S	27E	67897
Jinks No. 23A)	410	343	18	6S	27E	67898
Jinks No. 24)	50	145	17	6S	27E	67899
Jinks No. 25)	50	146	17	6S	27E	67900
Jinks No. 26)	50	147	17	6S	27E	67901
Jinks No. 27)	83	126	17	6S	27E	67902
Jinks No. 36)	81	469	9	6S	27E	67778
Jinks No. 37)	83	128	16	6S	27E	67779
Juanita A ✓	410	333	7	6S	27E	67903
Knob Hill No. 20R)	411	235	12	6S	26E	290501
Knob Hill No. 22R)	411	237	12	6S	26E	290502
Lulu Belle R	411	239	12	6S	26E	290503
LS-1	405	418	33	5S	27E	283327
LS-2	405	420	33	5S	27E	283328
LS-3	405	422	33	5S	27E	283329
LS-4	405	424	33	5S	27E	283330
LS-5	405	426	33	5S	27E	283331
LS-6	405	428	33	5S	27E	283332

PHOENIX, ARIZONA 9:00 A.M.

RECEIVED
B.L.M. AZ STATE OFFICE

JUN 19 1995

9:00 A.M.

(56) 10

PHOENIX, ARIZONA 9:00 A.M.

JUN 19 1995

JUN 19 1995

Name of Claim	Recorded		Location Notice			AMC
	Book	Page	Sec.	Township	Range	Serial Number
LS-7	405	430	33	5S	27E	283333
LS-8	405	432	33	5S	27E	283334
LS-9	405	434	33	5S	27E	283335
LS-10	405	436	33	5S	27E	283336
LS-11	405	438	33	5S	27E	283337
LS-12	405	440	33	5S	27E	283338
LS-13	405	442	33	5S	27E	283339
LS-14	405	444	33	5S	27E	283340
LS-15	405	446	33	5S	27E	283341
LS-16	405	448	33	5S	27E	283342
LS-17	405	450	3	6S	27E	283343
LS-18	405	452	3	6S	27E	283344
LS-19	405	454	3	6S	27E	283345
LS-20	405	456	3	6S	27E	283346
LS-21	410	379	12	6S	26E	289500
LS-22	410	381	11	6S	26E	289501
LS-23	410	383	12	6S	26E	289502
LS-24	410	385	11	6S	26E	289503
LS-25	410	387	12	6S	26E	289504
LS-26	410	389	12	6S	26E	289505
LS-27	410	391	7	6S	27E	289506
LS-28	410	393	18	6S	27E	289507
LS-29	410	395	1	6S	26E	289508
LS-30	414	39	23	6S	26E	293492
LS-31	414	41	23	6S	26E	293493
LS-32	414	43	23	6S	26E	293494
LS-33	414	45	23	6S	26E	293495
LS-34	414	47	14	6S	26E	293496
LS-35	414	49	14	6S	26E	293497
LS-36	414	51	14	6S	26E	293498
LS-37	415	297	31	5S	27E	294346
LS-38	415	307	31	5S	27E	294347
LS-39	415	305	31	5S	27E	294348
LS-40	415	319	31	5S	27E	294349
LS-41	415	303	31	5S	27E	294350
LS-42	416	902	10	6S	27E	296318
LS-43	416	904	9	6S	27E	296319
LS-44	416	906	10	6S	27E	296320
LS-45	416	908	9	6S	27E	296321
LS-46	416	910	9	6S	27E	296322
LS-47	416	912	9	6S	27E	296323
LS-48	416	914	9	6S	27E	296324
LS-49	416	916	9	6S	27E	296325
LS-50	419	992	17	6S	27E	298849
LS-51	419	994	17	6S	27E	298850
LS-52	419	996	17	6S	27E	298851
LS-53	419	998	20	6S	27E	298852
LS-54	420	1	20	6S	27E	298853
LS-55	420	3	20	6S	27E	298854
LS-56	420	5	20	6S	27E	298855
LS-57	420	7	20	6S	27E	298856
LS-58	420	9	17	6S	27E	298857
LS-59	420	11	17	6S	27E	298858
LS-60	420	13	17	6S	27E	298859
LS-61	420	45	6	6S	27E	298860
LS-62	471	421	18	6S	27E	329037
LS-63	471	423	18	6S	27E	329038
LS-64	471	425	18	6S	27E	329039
LS-65	471	427	18	6S	27E	329040
LS-66	471	429	18	6S	27E	329041
LS-67	471	431	18	6S	27E	329042

PHOENIX, ARIZONA
 JUN 19 95
 JUN 15 1995
 8:00 AM

11

PHOENIX, ARIZONA
 JUN 15 1995
 8:00 AM

Name of Claim	Recorded		Location Notice			AMC
	Book	Page	Sec.	Township	Range	Serial Number
LS-68	471	433	12	6S	26E	329043
LS-69	471	435	12	6S	26E	329044
LS-70	471	437	12	6S	26E	329045
LS-71	471	439	12	6S	26E	329046
LS-72	471	441	12	6S	26E	329047
LS-73	471	443	12	6S	26E	329048
LS-74	471	445	12	6S	26E	329049
LS-75	471	447	12	6S	26E	329050
LS-76	471	449	12	6S	26E	329051
LS-77	471	451	12	6S	26E	329052
LS-78	471	453	12	6S	26E	329053
LS-79	471	455	12	6S	26E	329054
LS-80	471	457	1	6S	26E	329055
LS-81	471	459	1	6S	26E	329056
LS-82	471	461	1	6S	26E	329057
LS-83	471	463	1	6S	26E	329058
LS-84	471	465	12	6S	26E	329059
LS-85	471	467	12	6S	26E	329060
LS-86	471	469	12	6S	26E	329061
LS-87A	478	253	12	6S	26E	329062
LS-88	471	473	12	6S	26E	329063
Mesquite A ✓	410	427	12	6S	26E	67654 ✓
Oso Ensenada #3	45	323	4	6S	27E	67780
Oso Ensenada #4	45	324	3	6S	27E	67781
Oso Ensenada #5	45	325	4	6S	27E	67782
Oso Ensenada #6	45	326	3	6S	27E	67783
Oso Ensenada #7	45	327	4	6S	27E	67784
Oso Ensenada #8	45	328	3	6S	27E	67785
Oso Ensenada #9	45	329	4	6S	27E	67786
Oso Ensenada #10	45	330	3	6S	27E	67787
Oso Ensenada #11	45	331	4	6S	27E	67788
Oso Ensenada #12	45	332	3	6S	27E	67789
Oso Ensenada #13	45	333	4	6S	27E	67790
Oso Ensenada #14	45	334	3	6S	27E	67791
Oso Ensenada #15	45	335	4	6S	27E	67792
Oso Ensenada #16	45	336	3	6S	27E	67793
Pabst A ✓	414	37	14	6S	26E	67655 ✓
Pond #1	45	303	33	5S	27E	67794
Pond #2	45	304	33	5S	27E	67795
Pond #3	45	305	33	5S	27E	67796
Pond #4	45	306	33	5S	27E	67797
Pond #5	45	307	33	5S	27E	67798
Pond #6	45	308	33	5S	27E	67799
Pond #7	45	309	33	5S	27E	67800
Pond #8	45	310	33	5S	27E	67801
Pond #9	45	311	33	5S	27E	67802
Pond #10	45	312	33	5S	27E	67803
Pond #11	45	313	33	5S	27E	67804
Pond #12	45	314	33	5S	27E	67805
Pond #13	45	315	33	5S	27E	67806
Pond #14	45	316	33	5S	27E	67807
Pond #15	45	317	33	5S	27E	67808
Pond #16	45	318	33	5S	27E	67809
Pond #17	45	319	33	5S	27E	67810
Pond #18	45	320	33	5S	27E	67811
Round Ridge 1R ✓	410	335	18	6S	27E	289509 ✓
Round Ridge 2R ✓	410	337	18	6S	27E	289510 ✓
Round Ridge 3R ✓	410	339	18	6S	27E	289511 ✓
Scalper 7A ✓	416	938	8	6S	27E	67819 ✓
Scalper #8 ✓	410	344	9	6S	27E	67820 ✓

PHOENIX, ARIZONA

JUN 19 5 51 AM '95

609

PHOENIX, ARIZONA 3:00 AM JUN 19 1995

JUN 19

JUN 19

<u>Name of Claim</u>	<u>Recorded</u>		<u>Location Notice</u>			<u>AMC</u>
	<u>Book</u>	<u>Page</u>	<u>Sec.</u>	<u>Township</u>	<u>Range</u>	<u>Serial Number</u>
Scalper 9A	416	940	9	6S	27E	67821
Scalper #10	40	346	9	6S	27E	67822
Scalper 11A	416	942	9	6S	27E	67823
Scalper #12	40	348	9	6S	27E	67824
Scalper 13A	416	944	9	6S	27E	67825
Scalper #14	40	350	9	6S	27E	67826
Scalper 15A	416	946	9	6S	27E	67827
Scalper #16	40	352	9	6S	27E	67828
Schlitz A ✓	414	35	14	6S	26E	67656 ✓
Senorbac 17A	415	291	31	5S	27E	67544
Senorbac 18A	415	289	31	5S	27E	67545
Senorbac 19A	415	281	31	5S	27E	67546
Senorbac 20A	415	283	31	5S	27E	67547
Senorbac 21A	415	293	31	5S	27E	67548
Senorbac 22A	415	295	31	5S	27E	67549
Senorbac 23A	415	299	31	5S	27E	67550
Senorbac 24A	415	301	31	5S	27E	67551
Senorbac 26A	415	323	31	5S	27E	67553
Senorbac 27A	415	325	31	5S	27E	67554
Senorbac 28A	415	321	31	5S	27E	67555
Senorbac 29A	415	315	31	5S	27E	67556
Senorbac 30A	415	317	31	5S	27E	67557
Senorbac 31A	415	329	31	5S	27E	67558
Senorbac 32A	415	327	31	5S	27E	67559
Senorbac 34A	415	331	31	5S	27E	67560
Senorbac 35A	415	333	31	5S	27E	67561
Senorbac 36A	415	309	32	5S	27E	67562

PHOENIX, ARIZONA
9:00 AM

JUN 19 1995

RECEIVED
PHOENIX, ARIZONA

PHOENIX, ARIZONA
9:00 AM

JUN 19 1995

RECEIVED
PHOENIX, ARIZONA

9720

EXHIBIT A
LONE STAR MINING DISTRICT
Graham County

[LODE (368)]

Name of Claim	Recorded		Location Notice			AMC Serial Number
	Book	Page	Sec.	Township	Range	
A-1A ✓	410	469	12	6S	26E	67596 ✓
Ace 1A	415	311	31	5S	27E	101235
Ace 2A	415	287	31	5S	27E	101236
Ace 3A	415	285	31	5S	27E	101237
Ace 4A	415	313	31	5S	27E	101238
Ace 5A	416	918	9	6S	27E	101239
Ace 6A	416	920	9	6S	27E	101240
Ace 7A	416	922	9	6S	27E	101241
Ace 8A	416	924	9	6S	27E	101242
Ace 9A	416	926	9	6S	27E	101243
Ace 10A	416	928	9	6S	27E	101244
Ace 11A	416	930	9	6S	27E	101245
Ace 12A	416	932	9	6S	27E	101246
Ace 13A	416	934	9	6S	27E	101247
Ace 14A	416	936	9	6S	27E	101248
Ace No. 15	324	264	9	6S	27E	101249
Ace No. 16	324	266	18	6S	27E	101250
Ace No. 17	324	268	17	6S	27E	101251
Ace 18A	410	355	18	6S	27E	101252
Ace 19A	414	31	14	6S	26E	101253
Ace 20A	414	33	14	6S	26E	101254
Ace No. 21	324	276	1	6S	26E	101255
Ace No. 22	324	278	1	6S	26E	101256
Ace No. 23	324	280	1	6S	26E	101257
Ace No. 24	324	282	1	6S	26E	101258
Ace No. 25	324	284	1	6S	26E	101259
Ace No. 26	324	286	1	6S	26E	101260
Ace No. 27	324	288	1	6S	26E	101261
Ace No. 28	324	290	1	6S	26E	101262
Ace No. 29	324	292	1	6S	26E	101263
Ace No. 30	324	294	1	6S	26E	101264
Ace No. 31	324	296	1	6S	26E	101265
Ace No. 32	324	298	6	6S	27E	101266
Ace No. 33	324	300	6	6S	27E	101267
Ace No. 34	324	302	6	6S	27E	101268
Ace No. 35	324	304	1	6S	26E	101269
Ace No. 36	324	306	1	6S	26E	101270
Ace No. 37	324	308	6	6S	27E	101271
Ace No. 38	324	310	6	6S	27E	101272
Ace No. 39	324	312	6	6S	27E	101273
Ace No. 40	324	314	6	6S	27E	101274
Ace No. 41	324	316	6	6S	27E	101275
Ace No. 42	324	318	6	6S	27E	101276
Ace No. 43	324	320	6	6S	27E	101277
Ace No. 44	324	322	6	6S	27E	101278
Ace No. 45	324	324	6	6S	27E	101279
Ace No. 46	324	326	6	6S	27E	101280
Ace No. 47	324	328	6	6S	27E	101281
Ace 48A	410	397	11	6S	26E	101282
Ace 49A	410	399	11	6S	26E	101283
Ace 50A	410	401	11	6S	26E	101284
Ace 51A	478	241	11	6S	26E	101285
Ace 52A	478	243	11	6S	26E	101286
Ace 53A	478	245	11	6S	26E	101287
Ace 54A	478	247	2	6S	26E	101288
Ace 55A ✓	478	249	2	6S	26E	267894 ✓
Ace 56A	410	413	1	6S	26E	101290
Ace 57A	478	251	1	6S	26E	101291
Ace 58A	410	417	1	6S	26E	101292
Ace 59A	410	419	1	6S	26E	101293
Ace 60A	410	421	1	6S	26E	101294
Ace 61A	410	423	1	6S	26E	101295
Ace 62A	410	425	1	6S	26E	101296

ENTERED IN COMPUTER

D 9-911 1/2

9:00 A.M.
PHOENIX, ARIZONA

Jul 26 '94

RECEIVED
BLM, AZ STATE

Name of Claim	Recorded		Location Notice			AMC Serial Number
	Book	Page	Sec.	Township	Range	
Alpha 61A	420	29	20	6S	27E	67829
Alpha 62A	420	31	20	6S	27E	67830
Alpha 63A	420	33	20	6S	27E	67831
Alpha 64A	420	35	20	6S	27E	67832
Alpha 65A	420	37	20	6S	27E	67833
Alpha 66A	420	39	20	6S	27E	67834
Alpha 67A	420	41	20	6S	27E	67835
Alpha 68A	420	43	20	6S	27E	67836
Alpha #69	46	30	20	6S	27E	67837
Alpha #70	46	31	20	6S	27E	67838
Alpha #71	46	32	20	6S	27E	67839
Alpha #72	46	33	20	6S	27E	67840
Alpha #73	46	34	20	6S	27E	67841
Alpha #74	46	35	20	6S	27E	67842
Beta #61A	45	542	20	6S	27E	67844
Beta #62	45	543	20	6S	27E	67845
Beta #63A	45	544	20	6S	27E	67846
Beta #64	45	545	17	6S	27E	67847
Beta #65A	45	546	17	6S	27E	67848
Beta #66	45	547	17	6S	27E	67849
Beta #67A	45	548	17	6S	27E	67850
Beta #68	45	549	17	6S	27E	67851
Beta #69A	45	550	17	6S	27E	67852
Beta #70	45	551	17	6S	27E	67853
Beta #71	45	552	17	6S	27E	67854
Beta #72A	45	553	17	6S	27E	67855
Beta #73	45	554	17	6S	27E	67856
Beta #74A	45	555	17	6S	27E	67857
Beta #75	45	556	17	6S	27E	67858
Beta #76	45	557	17	6S	27E	67859
Beta #77	45	558	17	6S	27E	67860
Beta #78	45	559	17	6S	27E	67861
Beta 81R	410	357	18	6S	27E	289517
Beta 83A	410	359	18	6S	27E	67866
Beta 84A	410	361	18	6S	27E	67867
Beta 85R	410	363	18	6S	27E	289518
Beta 86A	410	365	18	6S	27E	67869
Beta 87R	410	367	18	6S	27E	289519
Beta 88A	410	369	18	6S	27E	67871
Beta 89R	410	371	18	6S	27E	289520
Beta 90R	410	373	18	6S	27E	289521
Beta 92R	410	375	18	6S	27E	289522
Beta 94	431	608	18	6S	27E	309596
Burgermeister-A	410	475	11	6S	26E	67597
Bush 17A	53	371	23	6S	26E	67600
Bush 18A	53	372	23	6S	26E	67601
Bush 19A	53	373	23	6S	26E	67602
Bush 20A	53	374	23	6S	26E	67603
Bush 21A	53	375	23	6S	26E	67604
Bush 22A	53	376	23	6S	26E	67605
Bush 23A	53	377	23	6S	26E	67606
Bush 24A	53	378	23	6S	26E	67607
Bush 25A	53	379	14	6S	26E	67608
Bush 26A	53	380	14	6S	26E	67609
Bush 27A	53	381	14	6S	26E	67610

9:00 A.M.
PHOENIX, ARIZ.

JUL 26 '19

RECEIVED
BLM, AZ STATE

Name of Claim	Recorded		Location Notice			AMC Serial Number
	Book	Page	Sec.	Township	Range	
Bush 28A	53	382	14	6S	26E	67611
Bush 29A	53	383	14	6S	26E	67612
Bush 30A	53	384	14	6S	26E	67613
Bush 31A	53	385	14	6S	26E	67614
Bush 32A	53	386	14	6S	26E	67615
Bush 33A	53	387	14	6S	26E	67616
Bush 34A	53	388	14	6S	26E	67617
Bush 35A	53	389	14	6S	26E	67618
Bush 36A	53	390	14	6S	26E	67619
Consolidated Metals No. 6R	411	241	12	6S	26E	290504
Consolidated Metals No. 7R	411	243	12	6S	26E	290505
Consolidated Metals No. 8A	410	433	12	6S	26E	67623
Consolidated Metals No. 9A	410	435	12	6S	26E	67624
Consolidated Metals No. 10A	410	437	12	6S	26E	67625
Consolidated Metals No. 11A	410	439	12	6S	26E	67626
Consolidated Metals No. 12A	410	441	12	6S	26E	67627
Consolidated Metals No. 15A	410	443	12	6S	26E	67628
Consolidated Metals No. 16A	410	445	12	6S	26E	67629
Consolidated Metals No. 17A	410	447	12	6S	26E	67630
Consolidated Metals No. 18A	410	449	12	6S	26E	67631
Consolidated Metals No. 20A ✓	410	451	12	6S	26E	67633
Coors A ✓	410	471	12	6S	26E	67634
Delta No. 54	47	574	9	6S	27E	67738
Delta No. 55	51	469	9	6S	27E	67739
Delta No. 56	51	470	9	6S	27E	67740
Delta No. 57	46	185	16	6S	27E	67741
Delta No. 58	46	186	9	6S	27E	67742
Delta No. 59	46	187	16	6S	27E	67743
Delta No. 60	46	188	9	6S	27E	67744
Delta No. 61	46	189	9	6S	27E	67745
Delta 62	46	190	9	6S	27E	67746
Delta No. 63 ✓	51	468	9	6S	27E	67747
Delta No. 65 ✓	51	466	9	6S	27E	67748
Delta No. 67 ✓	51	467	9	6S	27E	67749
Epsilon No. 51	51	38	9	6S	27E	67750
Epsilon No. 52	51	39	9	6S	27E	67751
Gamma No. 83R ✓	410	345	18	6S	27E	289512
Gamma No. 85R ✓	410	347	18	6S	27E	289513
Gamma No. 87R ✓	410	349	7	6S	27E	289514
Gamma No. 89R ✓	410	351	7	6S	27E	289515
Gamma No. 91R ✓	410	353	7	6S	27E	289516
Gamma #63 ✓	47	519	17	6S	27E	67877
Gamma #65	45	472	17	6S	27E	67878
Gamma #66	45	473	17	6S	27E	67879
Gamma #67	45	474	17	6S	27E	67880
Gamma #68	45	475	17	6S	27E	67881

9:00 A.M.
PHOENIX, ARIZ.

RECEIVED
BLM, AZ STIA
JUL 26

Name of Claim	Recorded		Location Notice			AMC Serial Number
	Book	Page	Sec.	Township	Range	
Gamma #69	45	476	17	6S	27E	67882
Gamma #70	45	477	17	6S	27E	67883
Gamma No. 71	51	454	17	6S	27E	67884
Gamma No. 72	51	455	17	6S	27E	67885
Gamma #73	45	480	17	6S	27E	67886
Gamma #74	45	481	17	6S	27E	67887
Garoga 4A	416	948	3	6S	27E	67755
Garoga 5A	416	950	3	6S	27E	67756
Garoga 6A	416	952	3	6S	27E	67757
Garoga 7A	416	954	3	6S	27E	67758
Garoga 8A	416	956	9	6S	27E	67759
Garoga 9A	416	958	9	6S	27E	67760
Garoga 10A	416	960	9	6S	27E	67761
Garoga 11A	416	962	9	6S	27E	67762
Garoga 12A	416	964	9	6S	27E	67763
Garoga 13A	416	966	10	6S	27E	67764
Garoga 14A	416	968	10	6S	27E	67765
Garoga 15A	416	970	10	6S	27E	67766
Garoga 16A	416	972	10	6S	27E	67767
Garoga #17	46	60	9	6S	27E	67768
Garoga #18	46	59	9	6S	27E	67769
Garoga #19	46	58	9	6S	27E	67770
Garoga #20	46	57	9	6S	27E	67771
Garoga #21	46	56	10	6S	27E	67772
Garoga #22	46	55	10	6S	27E	67773
Garoga #23	46	54	10	6S	27E	67774
Garoga #24	46	53	10	6S	27E	67775
Garoga #25	46	52	10	6S	27E	67776
Griesidieck A ✓	410	473	12	6S	26E	67637
Ironwood A ✓	410	453	12	6S	26E	67638
Ithaca No. 9A ✓	410	455	12	6S	26E	67639
Ithaca No. 12A ✓	410	457	12	6S	26E	67640
Ithaca No. 15A ✓	410	459	12	6S	26E	67641
Ithaca No. 20A ✓	410	461	12	6S	26E	67642
Jinks No. 3 ✓	50	124	17	6S	27E	67893
Jinks No. 4	50	125	17	6S	27E	67894
Jinks No. 5	50	126	20	6S	27E	67895
Jinks No. 6	50	127	20	6S	27E	67896
Jinks No. 22A	410	341	18	6S	27E	67897
Jinks No. 23A	410	343	18	6S	27E	67898
Jinks No. 24	50	145	17	6S	27E	67899
Jinks No. 25	50	146	17	6S	27E	67900
Jinks No. 26	50	147	17	6S	27E	67901
Jinks No. 27	83	126	17	6S	27E	67902
Jinks No. 36	81	469	9	6S	27E	67778
Jinks No. 37	83	128	16	6S	27E	67779
Juanita A ✓	410	333	7	6S	27E	67903 ✓
Knob Hill No. 20R ✓	411	235	12	6S	26E	290501
Knob Hill No. 22R ✓	411	237	12	6S	26E	290502
Lulu Belle R ✓	411	239	12	6S	26E	290503
LS-1	405	418	33	5S	27E	283327
LS-2	405	420	33	5S	27E	283328
LS-3	405	422	33	5S	27E	283329
LS-4	405	424	33	5S	27E	283330
LS-5	405	426	33	5S	27E	283331
LS-6	405	428	33	5S	27E	283332

9:00 A.
PHOENIX, AR

JUL 26

REC
BLM, AZS

<u>Name of Claim</u>	<u>Recorded</u>		<u>Location Notice</u>			<u>AMC Serial Number</u>
	<u>Book</u>	<u>Page</u>	<u>Sec.</u>	<u>Township</u>	<u>Range</u>	
LS-7	405	430	33	5S	27E	283333
LS-8	405	432	33	5S	27E	283334
LS-9	405	434	33	5S	27E	283335
LS-10	405	436	33	5S	27E	283336
LS-11	405	438	33	5S	27E	283337
LS-12	405	440	33	5S	27E	283338
LS-13	405	442	33	5S	27E	283339
LS-14	405	444	33	5S	27E	283340
LS-15	405	446	33	5S	27E	283341
LS-16	405	448	33	5S	27E	283342
LS-17	405	450	3	6S	27E	283343
LS-18	405	452	3	6S	27E	283344
LS-19	405	454	3	6S	27E	283345
LS-20	405	456	3	6S	27E	283346
LS-21	410	379	12	6S	26E	289500
LS-22	410	381	11	6S	26E	289501
LS-23	410	383	12	6S	26E	289502
LS-24	410	385	11	6S	26E	289503
LS-25	410	387	12	6S	26E	289504
LS-26	410	389	12	6S	26E	289505
LS-27	410	391	7	6S	27E	289506
LS-28	410	393	18	6S	27E	289507
LS-29	410	395	1	6S	26E	289508
LS-30	414	39	23	6S	26E	293492
LS-31	414	41	23	6S	26E	293493
LS-32	414	43	23	6S	26E	293494
LS-33	414	45	23	6S	26E	293495
LS-34	414	47	14	6S	26E	293496
LS-35	414	49	14	6S	26E	293497
LS-36	414	51	14	6S	26E	293498
LS-37	415	297	31	5S	27E	294346
LS-38	415	307	31	5S	27E	294347
LS-39	415	305	31	5S	27E	294348
LS-40	415	319	31	5S	27E	294349
LS-41	415	303	31	5S	27E	294350
LS-42	416	902	10	6S	27E	296318
LS-43	416	904	9	6S	27E	296319
LS-44	416	906	10	6S	27E	296320
LS-45	416	908	9	6S	27E	296321
LS-46	416	910	9	6S	27E	296322
LS-47	416	912	9	6S	27E	296323
LS-48	416	914	9	6S	27E	296324
LS-49	416	916	9	6S	27E	296325
LS-50	419	992	17	6S	27E	298849
LS-51	419	994	17	6S	27E	298850
LS-52	419	996	17	6S	27E	298851
LS-53	419	998	20	6S	27E	298852
LS-54	420	1	20	6S	27E	298853
LS-55	420	3	20	6S	27E	298854
LS-56	420	5	20	6S	27E	298855
LS-57	420	7	20	6S	27E	298856
LS-58	420	9	17	6S	27E	298857
LS-59	420	11	17	6S	27E	298858
LS-60	420	13	17	6S	27E	298859
LS-61	420	45	6	6S	27E	298860
LS-62	471	421	18	6S	27E	329037
LS-63	471	423	18	6S	27E	329038
LS-64	471	425	18	6S	27E	329039
LS-65	471	427	18	6S	27E	329040
LS-66	471	429	18	6S	27E	329041
LS-67	471	431	18	6S	27E	329042

PHOENIX, ARIZ. 3:00 A.M.
JUL 26
RECEIVED
S.M. AZ STA.

<u>Name of Claim</u>	<u>Recorded</u>		<u>Location Notice</u>			<u>AMC Serial Number</u>
	<u>Book</u>	<u>Page</u>	<u>Sec.</u>	<u>Township</u>	<u>Range</u>	
LS-68	471	433	12	6S	26E	329043
LS-69	471	435	12	6S	26E	329044
LS-70	471	437	12	6S	26E	329045
LS-71	471	439	12	6S	26E	329046
LS-72	471	441	12	6S	26E	329047
LS-73	471	443	12	6S	26E	329048
LS-74	471	445	12	6S	26E	329049
LS-75	471	447	12	6S	26E	329050
LS-76	471	449	12	6S	26E	329051
LS-77	471	451	12	6S	26E	329052
LS-78	471	453	12	6S	26E	329053
LS-79	471	455	12	6S	26E	329054
LS-80	471	457	1	6S	26E	329055
LS-81	471	459	1	6S	26E	329056
LS-82	471	461	1	6S	26E	329057
LS-83	471	463	1	6S	26E	329058
LS-84	471	465	12	6S	26E	329059
LS-85	471	467	12	6S	26E	329060
LS-86	471	469	12	6S	26E	329061
LS-87A	478	253	12	6S	26E	329062
LS-88	471	473	12	6S	26E	329063
Mesquite A ✓	410	427	12	6S	26E	67654 ✓
Oso Ensenada #3	45	323	4	6S	27E	67780
Oso Ensenada #4	45	324	3	6S	27E	67781
Oso Ensenada #5	45	325	4	6S	27E	67782
Oso Ensenada #6	45	326	3	6S	27E	67783
Oso Ensenada #7	45	327	4	6S	27E	67784
Oso Ensenada #8	45	328	3	6S	27E	67785
Oso Ensenada #9	45	329	4	6S	27E	67786
Oso Ensenada #10	45	330	3	6S	27E	67787
Oso Ensenada #11	45	331	4	6S	27E	67788
Oso Ensenada #12	45	332	3	6S	27E	67789
Oso Ensenada #13	45	333	4	6S	27E	67790
Oso Ensenada #14	45	334	3	6S	27E	67791
Oso Ensenada #15	45	335	4	6S	27E	67792
Oso Ensenada #16	45	336	3	6S	27E	67793
Pabst A ✓	414	37	14	6S	26E	67655 ✓
Pond #1	45	303	33	5S	27E	67794
Pond #2	45	304	33	5S	27E	67795
Pond #3	45	305	33	5S	27E	67796
Pond #4	45	306	33	5S	27E	67797
Pond #5	45	307	33	5S	27E	67798
Pond #6	45	308	33	5S	27E	67799
Pond #7	45	309	33	5S	27E	67800
Pond #8	45	310	33	5S	27E	67801
Pond #9	45	311	33	5S	27E	67802
Pond #10	45	312	33	5S	27E	67803
Pond #11	45	313	33	5S	27E	67804
Pond #12	45	314	33	5S	27E	67805
Pond #13	45	315	33	5S	27E	67806
Pond #14	45	316	33	5S	27E	67807
Pond #15	45	317	33	5S	27E	67808
Pond #16	45	318	33	5S	27E	67809
Pond #17	45	319	33	5S	27E	67810
Pond #18	45	320	33	5S	27E	67811
Round Ridge 1R	410	335	18	6S	27E	289509
Round Ridge 2R	410	337	18	6S	27E	289510
Round Ridge 3R	410	339	18	6S	27E	289511
Scalper 7A	416	938	8	6S	27E	67819
Scalper #8	40	344	9	6S	27E	67820

PHOENIX, ARIZ.
9:00 A.M.

Jul 26

REC'D
S.M. AZ ST.

<u>Name of Claim</u>	<u>Recorded</u>		<u>Location Notice</u>			<u>AMC Serial Number</u>
	<u>Book</u>	<u>Page</u>	<u>Sec.</u>	<u>Township</u>	<u>Range</u>	
Scalper 9A	416	940	9	6S	27E	67821
Scalper #10	40	346	9	6S	27E	67822
Scalper 11A	416	942	9	6S	27E	67823
Scalper #12	40	348	9	6S	27E	67824
Scalper 13A	416	944	9	6S	27E	67825
Scalper #14	40	350	9	6S	27E	67826
Scalper 15A	416	946	9	6S	27E	67827
Scalper #16	40	352	9	6S	27E	67828
Schlitz A ✓	414	35	14	6S	26E	67656 ✓
Senorbac 17A	415	291	31	5S	27E	67544
Senorbac 18A	415	289	31	5S	27E	67545
Senorbac 19A	415	281	31	5S	27E	67546
Senorbac 20A	415	283	31	5S	27E	67547
Senorbac 21A	415	293	31	5S	27E	67548
Senorbac 22A	415	295	31	5S	27E	67549
Senorbac 23A	415	299	31	5S	27E	67550
Senorbac 24A	415	301	31	5S	27E	67551
Senorbac 26A	415	323	31	5S	27E	67553
Senorbac 27A	415	325	31	5S	27E	67554
Senorbac 28A	415	321	31	5S	27E	67555
Senorbac 29A	415	315	31	5S	27E	67556
Senorbac 30A	415	317	31	5S	27E	67557
Senorbac 31A	415	329	31	5S	27E	67558
Senorbac 32A	415	327	31	5S	27E	67559
Senorbac 34A	415	331	31	5S	27E	67560
Senorbac 35A	415	333	31	5S	27E	67561
Senorbac 36A	415	309	32	5S	27E	67562

9:00 A.M.
PHOENIX, ARIZONA

RECEIVED
B.L.M. AZ STATE OFFICE
Jul 26 '94

010002214304

PHELPS DODGE

30220371

VOUCHER NUMBER	INVOICE NUMBER	PURCHASE ORDER	INVOICE DATE	AMOUNT	DISCOUNT	NET AMOUNT
600186 ACE			07-05-94	36,801.04	0.00	36,801.04
		TOTALS	TOTALS	36,801.04	.00	36,801.04

9:00 A.M.
PHOENIX, ARIZONA

JUL 26 '94

RECEIVED
AZ STATE OFFICE

PHELPS DODGE CORPORATION
MORENCI, ARIZONA 85540

PLEASE DETACH BEFORE DEPOSITING






EXHIBIT "A"

(LODE)

9:00 A.M.
PHOENIX, ARIZONA

RECEIVED
BLM AZ STATE OFFICE
JUL 30 '93

Name of Claim	Recorded		Location Notice is Posted in			Serial Number
	Book	Page	Section	Township	Range	
Ace 19A	414	31	Sec. 14,	T.6S.,	R.26E.	101253
Ace 20A	414	33	Sec. 14,	T.6S.,	R.26E.	101254
- Ace No. 21	324	276	Sec. 1,	T.6S.,	R.26E.	101255
- Ace No. 22	324	278	Sec. 1,	T.6S.,	R.26E.	101256
- Ace No. 23	324	280	Sec. 1,	T.6S.,	R.26E.	101257
- Ace No. 24	324	282	Sec. 1,	T.6S.,	R.26E.	101258
- Ace No. 25	324	284	Sec. 1,	T.6S.,	R.26E.	101259
- Ace No. 26	324	286	Sec. 1,	T.6S.,	R.26E.	101260
- Ace No. 27	324	288	Sec. 1,	T.6S.,	R.26E.	101261
- Ace No. 28	324	290	Sec. 1,	T.6S.,	R.26E.	101262
- Ace No. 29	324	292	Sec. 1,	T.6S.,	R.26E.	101263
- Ace No. 30	324	294	Sec. 1,	T.6S.,	R.26E.	101264
- Ace No. 31	324	296	Sec. 1,	T.6S.,	R.26E.	101265
- Ace No. 32	324	298	Sec. 6,	T.6S.,	R.27E.	101266
- Ace No. 33	324	300	Sec. 6,	T.6S.,	R.27E.	101267
- Ace No. 34	324	302	Sec. 6,	T.6S.,	R.27E.	101268
- Ace No. 35	324	304	Sec. 1,	T.6S.,	R.26E.	101269
- Ace No. 36	324	306	Sec. 1,	T.6S.,	R.26E.	101270
- Ace No. 37	324	308	Sec. 6,	T.6S.,	R.27E.	101271
- Ace No. 38	324	310	Sec. 6,	T.6S.,	R.27E.	101272
- Ace No. 39	324	312	Sec. 6,	T.6S.,	R.27E.	101273
- Ace No. 40	324	314	Sec. 6,	T.6S.,	R.27E.	101274
- Ace No. 41	324	316	Sec. 6,	T.6S.,	R.27E.	101275
- Ace No. 42	324	318	Sec. 6,	T.6S.,	R.27E.	101276
- Ace No. 43	324	320	Sec. 6,	T.6S.,	R.27E.	101277
- Ace No. 44	324	322	Sec. 6,	T.6S.,	R.27E.	101278
- Ace No. 45	324	324	Sec. 6,	T.6S.,	R.27E.	101279
- Ace No. 46	324	326	Sec. 6,	T.6S.,	R.27E.	101280
- Ace No. 47	324	328	Sec. 6,	T.6S.,	R.27E.	101281
- Ace 48-A	410	397	Sec. 11,	T.6S.,	R.26E.	101282
- Ace 49-A	410	399	Sec. 11,	T.6S.,	R.26E.	101283
- Ace 50-A	410	401	Sec. 11,	T.6S.,	R.26E.	101284
- Ace 51-A	410	403	Sec. 11,	T.6S.,	R.26E.	101285
- Ace 52-A	410	405	Sec. 11,	T.6S.,	R.26E.	101286
- Ace 53-A	410	407	Sec. 11,	T.6S.,	R.26E.	101287
- Ace 54-A	410	409	Sec. 2,	T.6S.,	R.26E.	101288
- Ace 55-A	411	245	Sec. 2,	T.6S.,	R.26E.	267894
- Ace 56-A	410	413	Sec. 1,	T.6S.,	R.26E.	101290
- Ace 57-A	410	415	Sec. 1,	T.6S.,	R.26E.	101291
- Ace 58-A	410	417	Sec. 1,	T.6S.,	R.26E.	101292
- Ace 59-A	410	419	Sec. 1,	T.6S.,	R.26E.	101293
- Ace 60-A	410	421	Sec. 1,	T.6S.,	R.26E.	101294
- Ace 61-A	410	423	Sec. 1,	T.6S.,	R.26E.	101295
- Ace 62-A	410	425	Sec. 1,	T.6S.,	R.26E.	101296
- A-1A	410	469	Sec. 12,	T.6S.,	R.26E.	67596
- Burgermeister-A	410	475	Sec. 11,	T.6S.,	R.26E.	67597
- Bush 17A	53	371	Sec. 23,	T.6S.,	R.26E.	67600
- Bush 18A	53	372	Sec. 23,	T.6S.,	R.26E.	67601
- Bush 19A	53	373	Sec. 23,	T.6S.,	R.26E.	67602
- Bush 20A	53	374	Sec. 23,	T.6S.,	R.26E.	67603
- Bush 21A	53	375	Sec. 23,	T.6S.,	R.26E.	67604
- Bush 22A	53	376	Sec. 23,	T.6S.,	R.26E.	67605
- Bush 23A	53	377	Sec. 23,	T.6S.,	R.26E.	67606
- Bush 24A	53	378	Sec. 23,	T.6S.,	R.26E.	67607
- Bush 25A	53	379	Sec. 14,	T.6S.,	R.26E.	67608
- Bush 26A	53	380	Sec. 14,	T.6S.,	R.26E.	67609
- Bush 27A	53	381	Sec. 14,	T.6S.,	R.26E.	67610
- Bush 28A	53	382	Sec. 14,	T.6S.,	R.26E.	67611
- Bush 29A	53	383	Sec. 14,	T.6S.,	R.26E.	67612
- Bush 30A	53	384	Sec. 14,	T.6S.,	R.26E.	67613
- Bush 31A	53	385	Sec. 14,	T.6S.,	R.26E.	67614
- Bush 32A	53	386	Sec. 14,	T.6S.,	R.26E.	67615
- Bush 33A	53	387	Sec. 14,	T.6S.,	R.26E.	67616
- Bush 34A	53	388	Sec. 14,	T.6S.,	R.26E.	67617

293492-293498

101253-101288 267894 67596-67597 67
 101290-101296 289500-289505 67600-67619 67633-67634
 290501-290505 289508 67623-67631 67637-67642

Name of Claim	Recorded		Location Notice is Posted in			BLM Serial Number
	Book	Page	Section	Township	Range	
-Bush 35A	53	389	Sec. 14,	T.6S.,	R.26E.	67618
-Bush 36A	53	390	Sec. 14,	T.6S.,	R.26E.	67619
-Consolidated						
-Metals No. 6R	411	241	Sec. 12,	T.6S.,	R.26E.	290504
-Consolidated						
-Metals No. 7R	411	243	Sec. 12,	T.6S.,	R.26E.	290505
-Consolidated						
-Metals No. 8-A	410	433	Sec. 12,	T.6S.,	R.26E.	67623
-Consolidated						
-Metals No. 9-A	410	435	Sec. 12,	T.6S.,	R.26E.	67624
-Consolidated						
-Metals No. 10-A	410	437	Sec. 12,	T.6S.,	R.26E.	67625
-Consolidated						
-Metals No. 11-A	410	439	Sec. 12,	T.6S.,	R.26E.	67626
-Consolidated						
-Metals No. 12-A	410	441	Sec. 12,	T.6S.,	R.26E.	67627
-Consolidated						
-Metals No. 15-A	410	443	Sec. 12,	T.6S.,	R.26E.	67628
-Consolidated						
-Metals No. 16-A	410	445	Sec. 12,	T.6S.,	R.26E.	67629
-Consolidated						
-Metals No. 17-A	410	447	Sec. 12,	T.6S.,	R.26E.	67630
-Consolidated						
-Metals No. 18-A	410	449	Sec. 12,	T.6S.,	R.26E.	67631
-Consolidated						
-Metals No. 20-A	410	451	Sec. 12,	T.6S.,	R.26E.	67633
-Coors-A	410	471	Sec. 12,	T.6S.,	R.26E.	67634
-Griesdieck-A	410	473	Sec. 12,	T.6S.,	R.26E.	67637
-Ironwood-A	410	453	Sec. 12,	T.6S.,	R.26E.	67638
-Ithaca No. 9-A	410	455	Sec. 12,	T.6S.,	R.26E.	67639
-Ithaca No. 12-A	410	457	Sec. 12,	T.6S.,	R.26E.	67640
-Ithaca No. 15-A	410	459	Sec. 12,	T.6S.,	R.26E.	67641
-Ithaca No. 20-A	410	461	Sec. 12,	T.6S.,	R.26E.	67642
-Knob Hill No. 20R	411	235	Sec. 12,	T.6S.,	R.26E.	290501
-Knob Hill No. 22R	411	237	Sec. 12,	T.6S.,	R.26E.	290502
-Lulu Belle-R	411	239	Sec. 12,	T.6S.,	R.26E.	290503
-Mesquite-A	410	427	Sec. 12,	T.6S.,	R.26E.	67654
-Pabst-A	414	37	Sec. 14,	T.6S.,	R.26E.	67655
-Schlitz-A	414	35	Sec. 14,	T.6S.,	R.26E.	67656
-LS-21	410	379	Sec. 12,	T.6S.,	R.26E.	289500
-LS-22	410	381	Sec. 11,	T.6S.,	R.26E.	289501
-LS-23	410	383	Sec. 12,	T.6S.,	R.26E.	289502
-LS-24	410	385	Sec. 11,	T.6S.,	R.26E.	289503
-LS-25	410	387	Sec. 12,	T.6S.,	R.26E.	289504
-LS-26	410	389	Sec. 12,	T.6S.,	R.26E.	289505
-LS-29	410	395	Sec. 1,	T.6S.,	R.26E.	289508
-LS-30	414	39	Sec. 23,	T.6S.,	R.26E.	293492
-LS-31	414	41	Sec. 23,	T.6S.,	R.26E.	293493
-LS-32	414	43	Sec. 23,	T.6S.,	R.26E.	293494
-LS-33	414	45	Sec. 23,	T.6S.,	R.26E.	293495
-LS-34	414	47	Sec. 14,	T.6S.,	R.26E.	293496
-LS-35	414	49	Sec. 14,	T.6S.,	R.26E.	293497
-LS-36	414	51	Sec. 14,	T.6S.,	R.26E.	293498
-LS-61	420	45	Sec. 6,	T.6S.,	R.27E.	298860

54

9:00 A.M.
PHOENIX, ARIZONA

JUL 30 '93

RECEIVED
BLM, AZ STATE OFFICE

UNITED STATES
DEPARTMENT OF THE INTERIOR
BUREAU OF LAND MANAGEMENT

RECEIPT AND ACCOUNTING ADVICE

NO. 1900731 04

WB/AZ 08/02/93

Subject: CLAIM RENTAL FEE 1993 & 1994 (106) ✓ 2 9 13 21,200.00

Applicant:

PHELPS DODGE MINING CO.
4521 U.S. HIGHWAY 191
MORENCI AZ 85540-9795

Remitter: SAME CK # 30222428

Assignor:

LEASE MANAGEMENT DATA NEW UPDATE PAYMENT

ORIGINAL SERIAL NO.	ASG.	TYPE	ST.	CTY.	FUND SYMBOL	ACRES/UNITS	RATE
AMC 101253, ET AL							

AMOUNT	ANV. DATE	EXP. DATE	BILL CYC.	S/C	DISTRICT	NEXT BILL	MISC. DATA	U of M	ACTUAL UNITS

ASSIGNMENT SERIAL NO.	ASG.	TYPE	ST.	CTY.	FUND SYMBOL	ACRES/UNITS	RATE

AMOUNT	ANV. DATE	EXP. DATE	BILL CYC.	S/C	DISTRICT	NEXT BILL	MISC. DATA	U of M	ACTUAL UNITS

APPLY REMITTANCE			
ACTION	FUND SYMBOL	CTY.	AMOUNT
FILING FEE			
RENTAL			
UNEARNED			
REFUND			
TOTAL			
AMOUNT DUE			

Remarks:

BY: _____ DATE: _____

- Lease in Escrow?
 - KGS?
 - Auto Escalates?
 - Auto Renew?
- Of Interest?
Operating Rights?
Operator
Bond Filed?

FOR MMS USE ONLY

BILLEE NUMBER	FOREST REFUGE
OCS SECTION CODE	

CASE FOLDER COPY




EXHIBIT "A"

(LODE)

Name of Claim	Recorded		Location Notice is Posted in			BLM Serial Number
	Book	Page	Section	Township	Range	
Ace 18-A	410	355	Sec. 18,	T.6S.,	R.27E.	101252 ✓
Beta 81R	410	357	Sec. 18,	T.6S.,	R.27E.	289517 ✓
Beta 83A	410	359	Sec. 18,	T.6S.,	R.27E.	67866 ✓
Beta 84A	410	361	Sec. 18,	T.6S.,	R.27E.	67867 ✓
Beta 85R	410	363	Sec. 18,	T.6S.,	R.27E.	289518 ✓
Beta 86A	410	365	Sec. 18,	T.6S.,	R.27E.	67869 ✓
Beta 87R	410	367	Sec. 18,	T.6S.,	R.27E.	289519 ✓
Beta 88A	410	369	Sec. 18,	T.6S.,	R.27E.	67871 ✓
Beta 89R	410	371	Sec. 18,	T.6S.,	R.27E.	289520 ✓
Beta 90R	410	373	Sec. 18,	T.6S.,	R.27E.	289521 ✓
Beta 92R	410	375	Sec. 18,	T.6S.,	R.27E.	289522 ✓
Beta 94	431	608	Sec. 18,	T.6S.,	R.27E.	309596 ✓
Gamma No. 83R	410	345	Sec. 18,	T.6S.,	R.27E.	289512 ✓
Gamma No. 85R	410	347	Sec. 18,	T.6S.,	R.27E.	289513 ✓
Gamma No. 87R	410	349	Sec. 7,	T.6S.,	R.27E.	289514 ✓
Gamma No. 89R	410	351	Sec. 7,	T.6S.,	R.27E.	289515 ✓
Gamma No. 91R	410	353	Sec. 7,	T.6S.,	R.27E.	289516 ✓
Jinks 22A	410	341	Sec. 7,	T.6S.,	R.27E.	67897 ✓
Jinks 23A	410	343	Sec. 7,	T.6S.,	R.27E.	67898 ✓
Juanita A	410	333	Sec. 7,	T.6S.,	R.27E.	67903 ✓
Round Ridge 1R	410	335	Sec. 18,	T.6S.,	R.27E.	289509 ✓
Round Ridge 2R	410	337	Sec. 18,	T.6S.,	R.27E.	289510 ✓
Round Ridge 3R	410	339	Sec. 18,	T.6S.,	R.27E.	289511 ✓
LS-27	410	391	Sec. 7,	T.6S.,	R.27E.	289506 ✓
LS-28	410	393	Sec. 18,	T.6S.,	R.27E.	289507 ✓

25

9:00 A.M.
PHOENIX, ARIZONA

JUL 30 '93

RECEIVED
BLM, AZ STATE OFFICE

309596 ✓

101252 ✓

289509-289522 ✓

289506, 289507 ✓

67866, 67867 ✓

67869 ✓

67871 ✓

67897-67898 -

67903 -

UNITED STATES
DEPARTMENT OF THE INTERIOR
BUREAU OF LAND MANAGEMENT

RECEIPT AND ACCOUNTING ADVICE

No. 1900729⁰⁴

WG/AZ

08/02/93

Subject: CLAIM RENTAL FEE 1993 & 1994 (25)

2 7 13

5,000.00

Applicant:

PHELPS DODGE MINING CO.
4521 U.S. HIGHWAY 191
MORENCI AZ 85540-9795

GAME CK # 30222433

Remitter:

Assignor:

LEASE MANAGEMENT DATA NEW UPDATE PAYMENT

ORIGINAL SERIAL NO.	ASG.	TYPE	ST.	CTY.	FUND SYMBOL	ACRES/UNITS	RATE
AMC 101252, ET AL							

AMOUNT	ANV. DATE	EXP. DATE	BILL CYC.	S/C	DISTRICT	NEXT BILL	MISC. DATA	U of M	ACTUAL UNITS

ASSIGNMENT SERIAL NO.	ASG.	TYPE	ST.	CTY.	FUND SYMBOL	ACRES/UNITS	RATE

AMOUNT	ANV. DATE	EXP. DATE	BILL CYC.	S/C	DISTRICT	NEXT BILL	MISC. DATA	U of M	ACTUAL UNITS

APPLY REMITTANCE

ACTION	FUND SYMBOL	CTY.	AMOUNT
FILING FEE			
RENTAL			
UNEARNED			
REFUND			
TOTAL			
AMOUNT DUE			

Remarks:

BY:

DATE:

- Lease in Escrow?
- KGS?
- Auto Escalates?
- Auto Renew?

- Of Interest?
- Operating Rights?
- Operator
- Bond Filed?

FOR MMS USE ONLY

BILLEE	FOREST REFUGE
NUMBER	
OCS SECTION	
CODE	

CASE FOLDER COPY




EXHIBIT "A"

(LODE)

9:00 A.M.
PHOENIX, ARIZONA

JUL 30 '93

RECEIVED
BLM. AZ STATE OFFICE

Name of Claim	Recorded		Location Notice is Posted in			Serial Number
	Book	Page	Section	Township	Range	
Ace 19A	414	31	Sec. 14,	T.6S.,	R.26E.	101253 ✓
Ace 20A	414	33	Sec. 14,	T.6S.,	R.26E.	101254 ✓
- Ace No. 21	324	276	Sec. 1,	T.6S.,	R.26E.	101255 ✓
- Ace No. 22	324	278	Sec. 1,	T.6S.,	R.26E.	101256 ✓
- Ace No. 23	324	280	Sec. 1,	T.6S.,	R.26E.	101257 ✓
- Ace No. 24	324	282	Sec. 1,	T.6S.,	R.26E.	101258 ✓
- Ace No. 25	324	284	Sec. 1,	T.6S.,	R.26E.	101259 ✓
- Ace No. 26	324	286	Sec. 1,	T.6S.,	R.26E.	101260 ✓
- Ace No. 27	324	288	Sec. 1,	T.6S.,	R.26E.	101261 ✓
- Ace No. 28	324	290	Sec. 1,	T.6S.,	R.26E.	101262 ✓
- Ace No. 29	324	292	Sec. 1,	T.6S.,	R.26E.	101263 ✓
- Ace No. 30	324	294	Sec. 1,	T.6S.,	R.26E.	101264 ✓
- Ace No. 31	324	296	Sec. 1,	T.6S.,	R.26E.	101265 ✓
- Ace No. 32	324	298	Sec. 6,	T.6S.,	R.27E.	101266 ✓
- Ace No. 33	324	300	Sec. 6,	T.6S.,	R.27E.	101267 ✓
- Ace No. 34	324	302	Sec. 6,	T.6S.,	R.27E.	101268 ✓
- Ace No. 35	324	304	Sec. 1,	T.6S.,	R.26E.	101269 ✓
- Ace No. 36	324	306	Sec. 1,	T.6S.,	R.26E.	101270 ✓
- Ace No. 37	324	308	Sec. 6,	T.6S.,	R.27E.	101271 ✓
- Ace No. 38	324	310	Sec. 6,	T.6S.,	R.27E.	101272 ✓
- Ace No. 39	324	312	Sec. 6,	T.6S.,	R.27E.	101273 ✓
- Ace No. 40	324	314	Sec. 6,	T.6S.,	R.27E.	101274 ✓
- Ace No. 41	324	316	Sec. 6,	T.6S.,	R.27E.	101275 ✓
- Ace No. 42	324	318	Sec. 6,	T.6S.,	R.27E.	101276 ✓
- Ace No. 43	324	320	Sec. 6,	T.6S.,	R.27E.	101277 ✓
- Ace No. 44	324	322	Sec. 6,	T.6S.,	R.27E.	101278 ✓
- Ace No. 45	324	324	Sec. 6,	T.6S.,	R.27E.	101279 ✓
- Ace No. 46	324	326	Sec. 6,	T.6S.,	R.27E.	101280 ✓
- Ace No. 47	324	328	Sec. 6,	T.6S.,	R.27E.	101281 ✓
- Ace 48-A	410	397	Sec. 11,	T.6S.,	R.26E.	101282 ✓
- Ace 49-A	410	399	Sec. 11,	T.6S.,	R.26E.	101283 ✓
- Ace 50-A	410	401	Sec. 11,	T.6S.,	R.26E.	101284 ✓
- Ace 51-A	410	403	Sec. 11,	T.6S.,	R.26E.	101285 ✓
- Ace 52-A	410	405	Sec. 11,	T.6S.,	R.26E.	101286 ✓
- Ace 53-A	410	407	Sec. 11,	T.6S.,	R.26E.	101287 ✓
- Ace 54-A	410	409	Sec. 2,	T.6S.,	R.26E.	101288 ✓
- Ace 55-A	411	245	Sec. 2,	T.6S.,	R.26E.	267894 ✓
- Ace 56-A	410	413	Sec. 1,	T.6S.,	R.26E.	101290 ✓
- Ace 57-A	410	415	Sec. 1,	T.6S.,	R.26E.	101291 ✓
- Ace 58-A	410	417	Sec. 1,	T.6S.,	R.26E.	101292 ✓
- Ace 59-A	410	419	Sec. 1,	T.6S.,	R.26E.	101293 ✓
- Ace 60-A	410	421	Sec. 1,	T.6S.,	R.26E.	101294 ✓
- Ace 61-A	410	423	Sec. 1,	T.6S.,	R.26E.	101295 ✓
- Ace 62-A	410	425	Sec. 1,	T.6S.,	R.26E.	101296 ✓
- A-1A	410	469	Sec. 12,	T.6S.,	R.26E.	67596 ✓
- Burgermeister-A	410	475	Sec. 11,	T.6S.,	R.26E.	67597 ✓
- Bush 17A	53	371	Sec. 23,	T.6S.,	R.26E.	67600 ✓
- Bush 18A	53	372	Sec. 23,	T.6S.,	R.26E.	67601 ✓
- Bush 19A	53	373	Sec. 23,	T.6S.,	R.26E.	67602 ✓
- Bush 20A	53	374	Sec. 23,	T.6S.,	R.26E.	67603 ✓
- Bush 21A	53	375	Sec. 23,	T.6S.,	R.26E.	67604 ✓
- Bush 22A	53	376	Sec. 23,	T.6S.,	R.26E.	67605 ✓
- Bush 23A	53	377	Sec. 23,	T.6S.,	R.26E.	67606 ✓
- Bush 24A	53	378	Sec. 23,	T.6S.,	R.26E.	67607 ✓
- Bush 25A	53	379	Sec. 14,	T.6S.,	R.26E.	67608 ✓
- Bush 26A	53	380	Sec. 14,	T.6S.,	R.26E.	67609 ✓
- Bush 27A	53	381	Sec. 14,	T.6S.,	R.26E.	67610 ✓
- Bush 28A	53	382	Sec. 14,	T.6S.,	R.26E.	67611 ✓
- Bush 29A	53	383	Sec. 14,	T.6S.,	R.26E.	67612 ✓
- Bush 30A	53	384	Sec. 14,	T.6S.,	R.26E.	67613 ✓
- Bush 31A	53	385	Sec. 14,	T.6S.,	R.26E.	67614 ✓
- Bush 32A	53	386	Sec. 14,	T.6S.,	R.26E.	67615 ✓
- Bush 33A	53	387	Sec. 14,	T.6S.,	R.26E.	67616 ✓
- Bush 34A	53	388	Sec. 14,	T.6S.,	R.26E.	67617 ✓

293492-293498 ✓

101253-101288 ✓ 267894 ✓ 67596-67597 ✓ 67
 101290-101296 ✓ 289500-289505 ✓ 67600-67619 ✓ 67633-67634 ✓
 290501-290505 ✓ 289508 ✓ 67623-67631 ✓ 67637-67642 ✓
 290506-290510 ✓ 290511-290515 ✓

Name of Claim	Recorded		Location Notice is Posted in			BLM Serial Number
	Book	Page	Section	Township	Range	
-Bush 35A	53	389	Sec. 14,	T.6S.,	R.26E.	67618 ✓
-Bush 36A	53	390	Sec. 14,	T.6S.,	R.26E.	67619 ✓
-Consolidated						
-Metals No. 6R	411	241	Sec. 12,	T.6S.,	R.26E.	290504 ✓
-Consolidated						
-Metals No. 7R	411	243	Sec. 12,	T.6S.,	R.26E.	290505 ✓
-Consolidated						
-Metals No. 8-A	410	433	Sec. 12,	T.6S.,	R.26E.	67623 ✓
-Consolidated						
-Metals No. 9-A	410	435	Sec. 12,	T.6S.,	R.26E.	67624 ✓
-Consolidated						
-Metals No. 10-A	410	437	Sec. 12,	T.6S.,	R.26E.	67625 ✓
-Consolidated						
-Metals No. 11-A	410	439	Sec. 12,	T.6S.,	R.26E.	67626 ✓
-Consolidated						
-Metals No. 12-A	410	441	Sec. 12,	T.6S.,	R.26E.	67627 ✓
-Consolidated						
-Metals No. 15-A	410	443	Sec. 12,	T.6S.,	R.26E.	67628 ✓
-Consolidated						
-Metals No. 16-A	410	445	Sec. 12,	T.6S.,	R.26E.	67629 ✓
-Consolidated						
-Metals No. 17-A	410	447	Sec. 12,	T.6S.,	R.26E.	67630 ✓
-Consolidated						
-Metals No. 18-A	410	449	Sec. 12,	T.6S.,	R.26E.	67631 ✓
-Consolidated						
-Metals No. 20-A	410	451	Sec. 12,	T.6S.,	R.26E.	67633 ✓
-Coors-A	410	471	Sec. 12,	T.6S.,	R.26E.	67634 ✓
-Griesdieck-A	410	473	Sec. 12,	T.6S.,	R.26E.	67637 ✓
-Ironwood-A	410	453	Sec. 12,	T.6S.,	R.26E.	67638 ✓
-Ithaca No. 9-A	410	455	Sec. 12,	T.6S.,	R.26E.	67639 ✓
-Ithaca No. 12-A	410	457	Sec. 12,	T.6S.,	R.26E.	67640 ✓
-Ithaca No. 15-A	410	459	Sec. 12,	T.6S.,	R.26E.	67641 ✓
-Ithaca No. 20-A	410	461	Sec. 12,	T.6S.,	R.26E.	67642 ✓
-Knob Hill No. 20R	411	235	Sec. 12,	T.6S.,	R.26E.	290501 ✓
-Knob Hill No. 22R	411	237	Sec. 12,	T.6S.,	R.26E.	290502 ✓
-Lulu Belle-R	411	239	Sec. 12,	T.6S.,	R.26E.	290503 ✓
-Mesquite-A	410	427	Sec. 12,	T.6S.,	R.26E.	67654 ✓
-Pabst-A	414	37	Sec. 14,	T.6S.,	R.26E.	67655 ✓
-Schlitz-A	414	35	Sec. 14,	T.6S.,	R.26E.	67656 ✓
-LS-21	410	379	Sec. 12,	T.6S.,	R.26E.	289500 ✓
-LS-22	410	381	Sec. 11,	T.6S.,	R.26E.	289501 ✓
-LS-23	410	383	Sec. 12,	T.6S.,	R.26E.	289502 ✓
-LS-24	410	385	Sec. 11,	T.6S.,	R.26E.	289503 ✓
-LS-25	410	387	Sec. 12,	T.6S.,	R.26E.	289504 ✓
-LS-26	410	389	Sec. 12,	T.6S.,	R.26E.	289505 ✓
-LS-29	410	395	Sec. 1,	T.6S.,	R.26E.	289508 ✓
-LS-30	414	39	Sec. 23,	T.6S.,	R.26E.	293492 ✓
-LS-31	414	41	Sec. 23,	T.6S.,	R.26E.	293493 ✓
-LS-32	414	43	Sec. 23,	T.6S.,	R.26E.	293494 ✓
-LS-33	414	45	Sec. 23,	T.6S.,	R.26E.	293495 ✓
-LS-34	414	47	Sec. 14,	T.6S.,	R.26E.	293496 ✓
-LS-35	414	49	Sec. 14,	T.6S.,	R.26E.	293497 ✓
-LS-36	414	51	Sec. 14,	T.6S.,	R.26E.	293498 ✓
-LS-61	420	45	Sec. 6,	T.6S.,	R.27E.	298860 ✓

54

9:00 A.M.
PHOENIX, ARIZONA

JUL 30 '93

RECEIVED
BLM, AZ STATE OFFICE

UNITED STATES
DEPARTMENT OF THE INTERIOR
BUREAU OF LAND MANAGEMENT

RECEIPT AND ACCOUNTING ADVICE

NO. 1900731 04

WG/AZ

08/02/93

Subject: CLAIM RENTAL FEE 1993 & 1994 (106) ✓

2 9 13

21,200.00

Applicant:

PHELPS DODGE MINING CO.
4521 U.S. HIGHWAY 191
MORÉNCI AZ 85540-9795

Remitter: SAME CK # 30222428

Assignor:

LEASE MANAGEMENT DATA NEW UPDATE PAYMENT

ORIGINAL SERIAL NO.	ASG.	TYPE	ST.	CTY.	FUND SYMBOL	ACRES/UNITS	RATE
AMC 101253, ET AL							

AMOUNT	ANV. DATE	EXP. DATE	BILL CYC.	S/C	DISTRICT	NEXT BILL	MISC. DATA	U of M	ACTUAL UNITS

ASSIGNMENT SERIAL NO.	ASG.	TYPE	ST.	CTY.	FUND SYMBOL	ACRES/UNITS	RATE

AMOUNT	ANV. DATE	EXP. DATE	BILL CYC.	S/C	DISTRICT	NEXT BILL	MISC. DATA	U of M	ACTUAL UNITS

APPLY REMITTANCE			
ACTION	FUND SYMBOL	CTY.	AMOUNT
FILING FEE			
RENTAL			
UNEARNED			
REFUND			
TOTAL			
AMOUNT DUE			


Remarks:

BY: _____ DATE: _____

- Lease in Escrow?
 - KGS?
 - Auto Escalates?
 - Auto Renew?
- Of Interest?
Operating Rights?
Operator
Bond Filed?

FOR MMS USE ONLY	
BILLEE NUMBER	FOREST REFUGE
OCS SECTION CODE	

CASE FOLDER COPY



RECEIVED
C.L.M. AZ STATE OFFICE

OCT 5 1992
9:00 A.M.
PHOENIX, ARIZONA
STATE OF ARIZONA
County of Greenlee)

TD

**AFFIDAVIT OF LABOR PERFORMED
AND IMPROVEMENTS MADE**

9/17/92 10:46 A.M.



STATE OF ARIZONA, County of Graham, ss Fee \$ 14.00 No. 4523
I hereby certify that the within instrument was filed and recorded at
request of Phelps Dodge
In Docket No. 452 Page 777-9 and indexed in ADL
Witness my hand and official seal the day and year aforesaid.
SHIRLEY ANGLE
COUNTY RECORDER BY Martha L. Jacobson Deputy

309596
101235
289500
66892

TD
lj

Fred J. Menzer, being first duly sworn, deposes and says that he is a citizen of the United States and more than eighteen (18) years of age, and resides in Morenci, County of Greenlee, State of Arizona, and is personally acquainted with the mining claims situated in the Lone Star Mining District, Graham County, Arizona, the names and books and pages of recording in the office of the County Recorder of Graham County, Arizona, and the Bureau of Land Management serial numbers and the location of the Notices of Location of which are described in Exhibit "A" attached hereto and by this reference incorporated herein.

That between 12 o'clock noon September 1, 1991 and 12 o'clock noon September 1, 1992 at least One Hundred Dollars (\$100.00) worth of work and improvements were done and performed for the benefit of each of the aforementioned claims. Such work and improvements were made by and at the expense of Phelps Dodge Corporation, owners of said claims, whose address is 4521 State Hwy. 666, Morenci, Arizona, 85540-9795, for the purpose of complying with the laws of the United States pertaining to assessment or annual work and Longyear Drilling Company of Peoria, Arizona was the entity employed by said owner and who labored upon said claims, did said work and improvements, the same being as follows, to wit: Diamond drilling in holes numbered LS-238 through LS-247 in excess of 10,000 feet were drilled, along with the construction of roads and drill sites.

Said labor was performed and improvements made for the benefit of each and all of said mining claims comprising said contiguous group as part of a general plan of exploration, improvements and development, and they tend to improve and develop each and all of said mining claims. The amount expended for and the value of said labor and improvements is more than One Hundred Dollars (\$100.00) for each of the mining claims and at least said amount was allocated to each of the mining claims. Said expenditure was made in good faith for the purpose of exploring, improving and developing said contiguous

groups of mining claims, and was intended as annual labor and improvements for each and all of the above-described unpatented mining claims for the assessment year ending at 12 o'clock Meridian, September 1, 1992.


For Phelps Dodge Corporation

STATE OF ARIZONA)
County of Greenlee) ss:

Subscribed and sworn to before me this 14th day of September, 1992, by Fred J. Menzer.



My Commission Expires:

My Commission Expires March 18, 1993


Notary Public

RECEIVED
D.I.M. AZ STATE OFFICE
OCT 5 1992
9:00 A.M.
PHOENIX, ARIZONA

EXHIBIT "A"

<u>Name of Claim</u>	<u>Recorded</u>		<u>Location Notice is Posted in</u>			<u>BLM Serial Number</u>
	<u>Book</u>	<u>Page</u>	<u>Section</u>	<u>Township</u>	<u>Range</u>	
Ace 18-A	410	355	Sec. 18,	T.6S.,	R.27E.	101252 ✓
Beta 81R	410	357	Sec. 18,	T.6S.,	R.27E.	289517 ✓
Beta 83A	410	359	Sec. 18,	T.6S.,	R.27E.	67866 ✓
Beta 84A	410	361	Sec. 18,	T.6S.,	R.27E.	67867 ✓
Beta 85R	410	363	Sec. 18,	T.6S.,	R.27E.	289518 ✓
Beta 86A	410	365	Sec. 18,	T.6S.,	R.27E.	67869 ✓
Beta 87R	410	367	Sec. 18,	T.6S.,	R.27E.	289519 ✓
Beta 88A	410	369	Sec. 18,	T.6S.,	R.27E.	67871 ✓
Beta 89R	410	371	Sec. 18,	T.6S.,	R.27E.	289520 ✓
Beta 90R	410	373	Sec. 18,	T.6S.,	R.27E.	289521 ✓
Beta 92R	410	375	Sec. 18,	T.6S.,	R.27E.	289522 ✓
Beta 94	431	608	Sec. 18,	T.6S.,	R.27E.	309596 ✓
Gamma No. 83R	410	345	Sec. 18,	T.6S.,	R.27E.	289512 ✓
Gamma No. 85R	410	347	Sec. 18,	T.6S.,	R.27E.	289513 ✓
Gamma No. 87R	410	349	Sec. 7,	T.6S.,	R.27E.	289514 ✓
Gamma No. 89R	410	351	Sec. 7,	T.6S.,	R.27E.	289515 ✓
Gamma No. 91R	410	353	Sec. 7,	T.6S.,	R.27E.	289516 ✓
Jinks 22A	410	341	Sec. 7,	T.6S.,	R.27E.	67897 ✓
Jinks 23A	410	343	Sec. 7,	T.6S.,	R.27E.	67898 ✓
Juanita A	410	333	Sec. 7,	T.6S.,	R.27E.	67903 ✓
Round Ridge 1R	410	335	Sec. 18,	T.6S.,	R.27E.	289509 ✓
Round Ridge 2R	410	337	Sec. 18,	T.6S.,	R.27E.	289510 ✓
Round Ridge 3R	410	339	Sec. 18,	T.6S.,	R.27E.	289511 ✓
LS-27	410	391	Sec. 7,	T.6S.,	R.27E.	289506 ✓
LS-28	410	393	Sec. 18,	T.6S.,	R.27E.	289507 ✓

RECEIVED
D.L.M. AZ STATE OFFICE

OCT 5 1992
9:00 A.M.
PHOENIX, ARIZONA

RECEIVED
D.L.M. AZ STATE OFFICE

OCT 5 1992
9:00 A.M.
PHOENIX, ARIZONA

**AFFIDAVIT OF LABOR PERFORMED
AND IMPROVEMENTS MADE**

9/17/92 10:44 A.M.

STATE OF ARIZONA, County of Graham, ss Fee \$ 14.00 No. 4521

I hereby certify that the within instrument was filed and recorded at request of Phelps Dodge

In Docket No. 452 Page 768-771 and indexed in ADL

Witness my hand and official seal the day and year aforesaid.

SHIRLEY ANGLE

COUNTY RECORDER BY

Martha L. Jackson
Deputy

STATE OF ARIZONA)
County of Greenlee) ss:



101235
267894
64892
290501
289500
293492
298849
TD
kj

Fred J. Menzer, being first duly sworn, deposes and says that he is a citizen of the United States and more than eighteen (18) years of age, and resides in Morenci, County of Greenlee, State of Arizona, and is personally acquainted with the mining claims situated in the Lone Star Mining District, Graham County, Arizona, the names and books and pages of recording in the office of the County Recorder of Graham County, Arizona, and the Bureau of Land Management serial numbers and the location of the Notices of Location of which are described in Exhibit "A" attached hereto and by this reference incorporated herein.

That between 12 o'clock noon September 1, 1991 and 12 o'clock noon September 1, 1992 at least One Hundred Dollars (\$100.00) worth of work and improvements were done and performed for the benefit of each of the aforementioned claims. Such work and improvements were made by and at the expense of Phelps Dodge Corporation, owners of said claims, whose address is 4521 State Hwy. 666, Morenci, Arizona 85540-9795, for the purpose of complying with the laws of the United States pertaining to assessment or annual work and Longyear Drilling Company of Peoria, Arizona was the entity employed by said owner and who labored upon said claims, did said work and improvements, the same being as follows, to wit: Diamond drilling in holes numbered LS-238 through LS-247 in excess of 10,000 feet were drilled, along with the construction of roads and drill sites.


Said labor was performed and improvements made for the benefit of each and all of said mining claims comprising said contiguous group as part of a general plan of exploration, improvements and development, and they tend to improve and develop each and all of said mining claims. The amount expended for and the value of said labor and improvements is more than One Hundred Dollars (\$100.00) for each of the mining claims and at least said amount was allocated to each of the mining claims. Said expenditure was made in good faith for the purpose of exploring, improving and developing said contiguous

groups of mining claims, and was intended as annual labor and improvements for each and all of the above-described unpatented mining claims for the assessment year ending at 12 o'clock Meridian, September 1, 1992.


For Phelps Dodge Corporation

STATE OF ARIZONA)
County of Greenlee) ss:

Subscribed and sworn to before me this 14th day of September, 1992, by Fred J. Menzer.




Notary Public

My Commission Expires:
My Commission Expires March 18, 1993

RECEIVED
P.L.M. AZ STATE OFFICE
OCT 5 1992
9:00 A.M.
PHOENIX, ARIZONA

RECEIVED
 C.L.M. AZ STATE OFFICE

EXHIBIT "A"

OCT 5 1992

10:00 A.M.
 PHOENIX, ARIZONA

Name of Claim	Recorded		Location Notice is Posted in			BLM Serial Number
	Book	Page	Section	Township	Range	
Ace 19A	414	31	Sec. 14,	T.6S.,	R.26E.	101253
Ace 20A	414	33	Sec. 14,	T.6S.,	R.26E.	101254
Ace No. 21	324	276	Sec. 1,	T.6S.,	R.26E.	101255
Ace No. 22	324	278	Sec. 1,	T.6S.,	R.26E.	101256
Ace No. 23	324	280	Sec. 1,	T.6S.,	R.26E.	101257
Ace No. 24	324	282	Sec. 1,	T.6S.,	R.26E.	101258
Ace No. 25	324	284	Sec. 1,	T.6S.,	R.26E.	101259
Ace No. 26	324	286	Sec. 1,	T.6S.,	R.26E.	101260
Ace No. 27	324	288	Sec. 1,	T.6S.,	R.26E.	101261
Ace No. 28	324	290	Sec. 1,	T.6S.,	R.26E.	101262
Ace No. 29	324	292	Sec. 1,	T.6S.,	R.26E.	101263
Ace No. 30	324	294	Sec. 1,	T.6S.,	R.26E.	101264
Ace No. 31	324	296	Sec. 1,	T.6S.,	R.26E.	101265
Ace No. 32	324	298	Sec. 6,	T.6S.,	R.27E.	101266
Ace No. 33	324	300	Sec. 6,	T.6S.,	R.27E.	101267
Ace No. 34	324	302	Sec. 6,	T.6S.,	R.27E.	101268
Ace No. 35	324	304	Sec. 1,	T.6S.,	R.26E.	101269
Ace No. 36	324	306	Sec. 1,	T.6S.,	R.26E.	101270
Ace No. 37	324	308	Sec. 6,	T.6S.,	R.27E.	101271
Ace No. 38	324	310	Sec. 6,	T.6S.,	R.27E.	101272
Ace No. 39	324	312	Sec. 6,	T.6S.,	R.27E.	101273
Ace No. 40	324	314	Sec. 6,	T.6S.,	R.27E.	101274
Ace No. 41	324	316	Sec. 6,	T.6S.,	R.27E.	101275
Ace No. 42	324	318	Sec. 6,	T.6S.,	R.27E.	101276
Ace No. 43	324	320	Sec. 6,	T.6S.,	R.27E.	101277
Ace No. 44	324	322	Sec. 6,	T.6S.,	R.27E.	101278
Ace No. 45	324	324	Sec. 6,	T.6S.,	R.27E.	101279
Ace No. 46	324	326	Sec. 6,	T.6S.,	R.27E.	101280
Ace No. 47	324	328	Sec. 6,	T.6S.,	R.27E.	101281
Ace 48-A	410	397	Sec. 11,	T.6S.,	R.26E.	101282
Ace 49-A	410	399	Sec. 11,	T.6S.,	R.26E.	101283
Ace 50-A	410	401	Sec. 11,	T.6S.,	R.26E.	101284
Ace 51-A	410	403	Sec. 11,	T.6S.,	R.26E.	101285
Ace 52-A	410	405	Sec. 11,	T.6S.,	R.26E.	101286
Ace 53-A	410	407	Sec. 11,	T.6S.,	R.26E.	101287
Ace 54-A	410	409	Sec. 2,	T.6S.,	R.26E.	101288
Ace 55-A	411	245	Sec. 2,	T.6S.,	R.26E.	267894
Ace 56-A	410	413	Sec. 1,	T.6S.,	R.26E.	101290
Ace 57-A	410	415	Sec. 1,	T.6S.,	R.26E.	101291
Ace 58-A	410	417	Sec. 1,	T.6S.,	R.26E.	101292
Ace 59-A	410	419	Sec. 1,	T.6S.,	R.26E.	101293
Ace 60-A	410	421	Sec. 1,	T.6S.,	R.26E.	101294
Ace 61-A	410	423	Sec. 1,	T.6S.,	R.26E.	101295
Ace 62-A	410	425	Sec. 1,	T.6S.,	R.26E.	101296
A-1A	410	469	Sec. 12,	T.6S.,	R.26E.	67596
Burgermeister-A	410	475	Sec. 11,	T.6S.,	R.26E.	67597
Bush 17A	53	371	Sec. 23,	T.6S.,	R.26E.	67600
Bush 18A	53	372	Sec. 23,	T.6S.,	R.26E.	67601
Bush 19A	53	373	Sec. 23,	T.6S.,	R.26E.	67602
Bush 20A	53	374	Sec. 23,	T.6S.,	R.26E.	67603
Bush 21A	53	375	Sec. 23,	T.6S.,	R.26E.	67604
Bush 22A	53	376	Sec. 23,	T.6S.,	R.26E.	67605
Bush 23A	53	377	Sec. 23,	T.6S.,	R.26E.	67606
Bush 24A	53	378	Sec. 23,	T.6S.,	R.26E.	67607
Bush 25A	53	379	Sec. 14,	T.6S.,	R.26E.	67608
Bush 26A	53	380	Sec. 14,	T.6S.,	R.26E.	67609
Bush 27A	53	381	Sec. 14,	T.6S.,	R.26E.	67610
Bush 28A	53	382	Sec. 14,	T.6S.,	R.26E.	67611
Bush 29A	53	383	Sec. 14,	T.6S.,	R.26E.	67612
Bush 30A	53	384	Sec. 14,	T.6S.,	R.26E.	67613
Bush 31A	53	385	Sec. 14,	T.6S.,	R.26E.	67614
Bush 32A	53	386	Sec. 14,	T.6S.,	R.26E.	67615
Bush 33A	53	387	Sec. 14,	T.6S.,	R.26E.	67616
Bush 34A	53	388	Sec. 14,	T.6S.,	R.26E.	67617

64

Name of Claim	Recorded		Location Notice is Posted in			BLM Serial Number
	Book	Page	Section	Township	Range	
Bush 35A	53	389	Sec. 14,	T.6S.,	R.26E.	67618
Bush 36A	53	390	Sec. 14,	T.6S.,	R.26E.	67619
Consolidated Metals No. 6R	411	241	Sec. 12,	T.6S.,	R.26E.	290504
Consolidated Metals No. 7R	411	243	Sec. 12,	T.6S.,	R.26E.	290505
Consolidated Metals No. 8-A	410	433	Sec. 12,	T.6S.,	R.26E.	67623
Consolidated Metals No. 9-A	410	435	Sec. 12,	T.6S.,	R.26E.	67624
Consolidated Metals No. 10-A	410	437	Sec. 12,	T.6S.,	R.26E.	67625
Consolidated Metals No. 11-A	410	439	Sec. 12,	T.6S.,	R.26E.	67626
Consolidated Metals No. 12-A	410	441	Sec. 12,	T.6S.,	R.26E.	67627
Consolidated Metals No. 15-A	410	443	Sec. 12,	T.6S.,	R.26E.	67628
Consolidated Metals No. 16-A	410	445	Sec. 12,	T.6S.,	R.26E.	67629
Consolidated Metals No. 17-A	410	447	Sec. 12,	T.6S.,	R.26E.	67630
Consolidated Metals No. 18-A	410	449	Sec. 12,	T.6S.,	R.26E.	67631
Consolidated Metals No. 20-A	410	451	Sec. 12,	T.6S.,	R.26E.	67633
Coors-A	410	471	Sec. 12,	T.6S.,	R.26E.	67634
Griesdieck-A	410	473	Sec. 12,	T.6S.,	R.26E.	67637
Ironwood-A	410	453	Sec. 12,	T.6S.,	R.26E.	67638
Ithaca No. 9-A	410	455	Sec. 12,	T.6S.,	R.26E.	67639
Ithaca No. 12-A	410	457	Sec. 12,	T.6S.,	R.26E.	67640
Ithaca No. 15-A	410	459	Sec. 12,	T.6S.,	R.26E.	67641
Ithaca No. 20-A	410	461	Sec. 12,	T.6S.,	R.26E.	67642
Knob Hill No. 20R	411	235	Sec. 12,	T.6S.,	R.26E.	290501
Knob Hill No. 22R	411	237	Sec. 12,	T.6S.,	R.26E.	290502
Lulu Belle-R	411	239	Sec. 12,	T.6S.,	R.26E.	290503
Mesquite-A	410	427	Sec. 12,	T.6S.,	R.26E.	67654
Pabst-A	414	37	Sec. 14,	T.6S.,	R.26E.	67655
Schlitz-A	414	35	Sec. 14,	T.6S.,	R.26E.	67656
LS-21	410	379	Sec. 12,	T.6S.,	R.26E.	289500
LS-22	410	381	Sec. 11,	T.6S.,	R.26E.	289501
LS-23	410	383	Sec. 12,	T.6S.,	R.26E.	289502
LS-24	410	385	Sec. 11,	T.6S.,	R.26E.	289503
LS-25	410	387	Sec. 12,	T.6S.,	R.26E.	289504
LS-26	410	389	Sec. 12,	T.6S.,	R.26E.	289505
LS-29	410	395	Sec. 1,	T.6S.,	R.26E.	289508
LS-30	414	39	Sec. 23,	T.6S.,	R.26E.	293492
LS-31	414	41	Sec. 23,	T.6S.,	R.26E.	293493
LS-32	414	43	Sec. 23,	T.6S.,	R.26E.	293494
LS-33	414	45	Sec. 23,	T.6S.,	R.26E.	293495
LS-34	414	47	Sec. 14,	T.6S.,	R.26E.	293496
LS-35	414	49	Sec. 14,	T.6S.,	R.26E.	293497
LS-36	414	51	Sec. 14,	T.6S.,	R.26E.	293498
LS-61	420	45	Sec. 6,	T.6S.,	R.27E.	298860

RECEIVED
B.L.M. AZ STATE OFFICE

OCT 5 1992
9:00 A.M.
PHOENIX, ARIZONA

42

RECEIVED
AZ STATE OFFICE
SEP 23 '91
9:00 A.M.
DENIX, ARIZONA

**AFFIDAVIT OF LABOR PERFORMED
AND IMPROVEMENTS MADE**

9-18-91 10:40 AM 14.00 4079

STATE OF ARIZONA, County of Graham, as Fee \$ _____ No. _____

I hereby certify that the within instrument was filed and recorded at request of Phelps Dodge

In Docket No. 439 Page 897-9 and indexed in ADL

Witness my hand and official seal this day and year aforesaid.

SHIRLEY ANGLE

COUNTY RECORDER BY Shirley Angle Deputy

STATE OF ARIZONA }
County of Greenlee } ss:



Fred J. Menzer, being first duly sworn, deposes and says that he is a citizen of the United States and more than eighteen (18) years of age, and resides in Morenci, County of Greenlee, State of Arizona, and is personally acquainted with the mining claims situated in the Lone Star Mining District, Graham County, Arizona, the names and books and pages of recording in the office of the County Recorder of Graham County, Arizona, and the Bureau of Land Management serial numbers and the location of the Notices of Location of which are described in Exhibit "A" attached hereto and by this reference incorporated herein.

101252
67866
289506
309596
SR
Lj

That between 12 o'clock noon September 1, 1990 and 12 o'clock noon September 1, 1991 at least One Hundred Dollars (\$100.00) worth of work and improvements were done and performed for the benefit of each of the aforementioned claims. Such work and improvements were made by and at the expense of Phelps Dodge Corporation, owners of said claims, whose address is 4521 State Hwy. 666, Morenci, Arizona, 85540-9795, for the purpose of complying with the laws of the United States pertaining to assessment or annual work and Drilling Services Company of Chandler, Arizona; CDS of Chandler, Arizona; and Arizona Longyear Company of Peoria, Arizona were the entities employed by said owner and who labored upon said claims, did said work and improvements, the same being as follows, to wit: Diamond drilling in exploration holes numbered LS-189 through LS-237 in excess of 10,000 feet were drilled, along with the construction of drill sites.

Said labor was performed and improvements made for the benefit of each and all of said mining claims comprising said contiguous group as part of a general plan of exploration, improvements and development, and they tend to improve and develop each and all of said mining claims. The amount expended for and the value of said labor and improvements is more than One Hundred Dollars (\$100.00) for each of the mining claims and at least said amount was allocated to each of the mining claims. Said expenditure was made in good

faith for the purpose of exploring, improving and developing said contiguous groups of mining claims, and was intended as annual labor and improvements for each and all of the above-described unpatented mining claims for the assessment year ending at 12 o'clock Meridian, September 1, 1991.

J. Mayer
For Phelps Dodge Corporation

STATE OF ARIZONA }
County of Greenlee } ss:

Subscribed and sworn to before me this 16th day of September, 1991, by Fred J. Menzer.



Linda M. Stacy
Notary Public

My Commission Expires:

My Commission Expires March 18, 1993

RECEIVED
BLM. AZ STATE OFFICE
SEP 23 '91
9:00 A.M.
PHOENIX, ARIZONA

EXHIBIT "A"

<u>Name of Claim</u>	<u>Recorded</u>		<u>Location Notice is Posted in</u>			<u>BLM Serial Number</u>
	<u>Book</u>	<u>Page</u>	<u>Section</u>	<u>Township</u>	<u>Range</u>	
Ace 18-A ✓	410	355	Sec. 18,	T.6S.,	R.27E.	101252 ✓
Beta 81R ✓	410	357	Sec. 18,	T.6S.,	R.27E.	289517 ✓
Beta 83A ✓	410	359	Sec. 18,	T.6S.,	R.27E.	67866 ✓
Beta 84A ✓	410	361	Sec. 18,	T.6S.,	R.27E.	67867 ✓
Beta 85R ✓	410	363	Sec. 18,	T.6S.,	R.27E.	289518 ✓
Beta 86A ✓	410	365	Sec. 18,	T.6S.,	R.27E.	67869 ✓
Beta 87R ✓	410	367	Sec. 18,	T.6S.,	R.27E.	289519 ✓
Beta 88A ✓	410	369	Sec. 18,	T.6S.,	R.27E.	67871 ✓
Beta 89R ✓	410	371	Sec. 18,	T.6S.,	R.27E.	289520 ✓
Beta 90R ✓	410	373	Sec. 18,	T.6S.,	R.27E.	289521 ✓
Beta 92R ✓	410	375	Sec. 18,	T.6S.,	R.27E.	289522 ✓
Beta 94 ✓	431	608	Sec. 18,	T.6S.,	R.27E.	309596 ✓
Gamma No. 83R ✓	410	345	Sec. 18,	T.6S.,	R.27E.	289512 ✓
Gamma No. 85R ✓	410	347	Sec. 18,	T.6S.,	R.27E.	289513 ✓
Gamma No. 87R ✓	410	349	Sec. 7,	T.6S.,	R.27E.	289514 ✓
Gamma No. 89R ✓	410	351	Sec. 7,	T.6S.,	R.27E.	289515 ✓
Gamma No. 91R ✓	410	353	Sec. 7,	T.6S.,	R.27E.	289516 ✓
Jinks 22A ✓	410	341	Sec. 7,	T.6S.,	R.27E.	67897 ✓
Jinks 23A ✓	410	343	Sec. 7,	T.6S.,	R.27E.	67898 ✓
Juanita A ✓	410	333	Sec. 7,	T.6S.,	R.27E.	67903 ✓
Round Ridge 1R ✓	410	335	Sec. 18,	T.6S.,	R.27E.	289509 ✓
Round Ridge 2R ✓	410	337	Sec. 18,	T.6S.,	R.27E.	289510 ✓
Round Ridge 3R ✓	410	339	Sec. 18,	T.6S.,	R.27E.	289511 ✓
LS-27 ✓	410	391	Sec. 7,	T.6S.,	R.27E.	289506 ✓
LS-28 ✓	410	393	Sec. 18,	T.6S.,	R.27E.	289507 ✓

9:00 AM
PHOENIX, ARIZONA

RECEIVED
BLM, AZ STATE OFFICE
SEP 23 '91

Form 1370-41
(March 1984)

UNITED STATES
DEPARTMENT OF THE INTERIOR
BUREAU OF LAND MANAGEMENT

RECEIPT AND ACCOUNTING ADVICE

NO. 1666628

SM/AZ 09/23/91

Subject: AFFIDAVITS OF ASSESSMENT WORK (25) 2 28 12 125.00

Applicant:

PHELPS DODGE CORPORATION
MORENCI BRANCH
P. O. BOX 187
MORENCI, ARIZONA 85540

SAME - CK #30218150
Remitter: 865-4521

Assignor:

LEASE MANAGEMENT DATA NEW UPDATE PAYMENT

ORIGINAL SERIAL NO.	ASG.	TYPE	ST.	CTY.	FUND SYMBOL	ACRES/UNITS	RATE
AMC 101252, ET AL							

AMOUNT	ANV. DATE	EXP. DATE	BILL CYC.	S/C	DISTRICT	NEXT BILL	MISC. DATA	U of M	ACTUAL UNITS

ASSIGNMENT SERIAL NO.	ASG.	TYPE	ST.	CTY.	FUND SYMBOL	ACRES/UNITS	RATE

AMOUNT	ANV. DATE	EXP. DATE	BILL CYC.	S/C	DISTRICT	NEXT BILL	MISC. DATA	U of M	ACTUAL UNITS

APPLY REMITTANCE

ACTION	FUND SYMBOL	CTY.	AMOUNT
FILING FEE			
RENTAL			
UNEARNED			
REFUND			
TOTAL			
AMOUNT DUE			

Remarks:

Ack. sym

BY:

DATE:

- Lease in Escrow?
- KGS?
- Auto Escalates?
- Auto Renew?

- Of Interest?
- Operating Rights?
- Operator
- Bond Filed?

FOR MMS USE ONLY

BILLEE	FOREST REFUGE
NUMBER	
OCS SECTION	
CODE	

CASE FOLDER COPY

**AFFIDAVIT OF LABOR PERFORMED
AND IMPROVEMENTS MADE**

RECEIVED
B.L.M. AZ STATE OFFICE
SEP 23 '91
9:00 AM
PHOENIX, ARIZONA
4077

9-18-91 10:40 AM

STATE OF ARIZONA, County of Graham, ss Fee \$14.00

I hereby certify that the within instrument was filed and recorded at request of Phelps Dodge

In Docket No. 439 Page 888-91 and indexed in ADL

Witness my hand and official seal the day and year aforesaid.
SHIRLEY ANGLE
COUNTY RECORDER BY Shirley Angle Deputy

STATE OF ARIZONA)
County of Greenlee) ss:



Fred J. Menzer, being first duly sworn, deposes and says that he is a citizen of the United States and more than eighteen (18) years of age, and resides in Morenci, County of Greenlee, State of Arizona, and is personally acquainted with the mining claims situated in the Lone Star Mining District, Graham County, Arizona, the names and books and pages of recording in the office of the County Recorder of Graham County, Arizona, and the Bureau of Land Management serial numbers and the location of the Notices of Location of which are described in Exhibit "A" attached hereto and by this reference incorporated herein.

101235; 66892
290501; 289500
293492
JN
LJ

That between 12 o'clock noon September 1, 1990 and 12 o'clock noon September 1, 1991 at least One Hundred Dollars (\$100.00) worth of work and improvements were done and performed for the benefit of each of the aforementioned claims. Such work and improvements were made by and at the expense of Phelps Dodge Corporation, owners of said claims, whose address is 4521 State Hwy. 666, Morenci, Arizona 85540-9795, for the purpose of complying with the laws of the United States pertaining to assessment or annual work and Drilling Services Company of Chandler, Arizona; CDS of Chandler, Arizona; and Arizona Longyear Company of Peoria, Arizona were the entities employed by said owner and who labored upon said claims, did said work and improvements, the same being as follows, to wit: Diamond drilling in exploration holes numbered LS-189 through LS-237 in excess of 10,000 feet were drilled, along with the construction of drill sites.

Said labor was performed and improvements made for the benefit of each and all of said mining claims comprising said contiguous group as part of a general plan of exploration, improvements and development, and they tend to improve and develop each and all of said mining claims. The amount expended for and the value of said labor and improvements is more than One Hundred Dollars (\$100.00) for each of the mining claims and at least said amount was allocated to each of the mining claims. Said expenditure was made in good

faith for the purpose of exploring, improving and developing said contiguous groups of mining claims, and was intended as annual labor and improvements for each and all of the above-described unpatented mining claims for the assessment year ending at 12 o'clock Meridian, September 1, 1991.

F. Menzer
For Phelps Dodge Corporation

STATE OF ARIZONA)
County of Greenlee) ss:

Subscribed and sworn to before me this 16th day of September, 1991, by Fred J. Menzer.



Linda M. Stacy
Notary Public

My Commission Expires:

My Commission Expires March 18, 1993.

RECEIVED
BLM, AZ STATE OFFICE
SEP 23 '91
9:00 AM
PHOENIX, ARIZONA

EXHIBIT "A"

RECEIVED
BLM AZ STATE OFFICE
SEP 23 9 00 AM
PHOENIX, ARIZONA

Name of Claim	Recorded		Location Notice is Posted in			Serial Number
	Book	Page	Section	Township	Range	
Ace 19A	414	31	Sec. 14,	T.6S.,	R.26E.	101253
Ace 20A	414	33	Sec. 14,	T.6S.,	R.26E.	101254
Ace No. 21	324	276	Sec. 1,	T.6S.,	R.26E.	101255
Ace No. 22	324	278	Sec. 1,	T.6S.,	R.26E.	101256
Ace No. 23	324	280	Sec. 1,	T.6S.,	R.26E.	101257
Ace No. 24	324	282	Sec. 1,	T.6S.,	R.26E.	101258
Ace No. 25	324	284	Sec. 1,	T.6S.,	R.26E.	101259
Ace No. 26	324	286	Sec. 1,	T.6S.,	R.26E.	101260
Ace No. 27	324	288	Sec. 1,	T.6S.,	R.26E.	101261
Ace No. 28	324	290	Sec. 1,	T.6S.,	R.26E.	101262
Ace No. 29	324	292	Sec. 1,	T.6S.,	R.26E.	101263
Ace No. 30	324	294	Sec. 1,	T.6S.,	R.26E.	101264
Ace No. 31	324	296	Sec. 1,	T.6S.,	R.26E.	101265
Ace No. 32	324	298	Sec. 6,	T.6S.,	R.27E.	101266
Ace No. 33	324	300	Sec. 6,	T.6S.,	R.27E.	101267
Ace No. 34	324	302	Sec. 6,	T.6S.,	R.27E.	101268
Ace No. 35	324	304	Sec. 1,	T.6S.,	R.26E.	101269
Ace No. 36	324	306	Sec. 1,	T.6S.,	R.26E.	101270
Ace No. 37	324	308	Sec. 6,	T.6S.,	R.27E.	101271
Ace No. 38	324	310	Sec. 6,	T.6S.,	R.27E.	101272
Ace No. 39	324	312	Sec. 6,	T.6S.,	R.27E.	101273
Ace No. 40	324	314	Sec. 6,	T.6S.,	R.27E.	101274
Ace No. 41	324	316	Sec. 6,	T.6S.,	R.27E.	101275
Ace No. 42	324	318	Sec. 6,	T.6S.,	R.27E.	101276
Ace No. 43	324	320	Sec. 6,	T.6S.,	R.27E.	101277
Ace No. 44	324	322	Sec. 6,	T.6S.,	R.27E.	101278
Ace No. 45	324	324	Sec. 6,	T.6S.,	R.27E.	101279
Ace No. 46	324	326	Sec. 6,	T.6S.,	R.27E.	101280
Ace No. 47	324	328	Sec. 6,	T.6S.,	R.27E.	101281
Ace 48-A	410	397	Sec. 11,	T.6S.,	R.26E.	101282
Ace 49-A	410	399	Sec. 11,	T.6S.,	R.26E.	101283
Ace 50-A	410	401	Sec. 11,	T.6S.,	R.26E.	101284
Ace 51-A	410	403	Sec. 11,	T.6S.,	R.26E.	101285
Ace 52-A	410	405	Sec. 11,	T.6S.,	R.26E.	101286
Ace 53-A	410	407	Sec. 11,	T.6S.,	R.26E.	101287
Ace 54-A	410	409	Sec. 2,	T.6S.,	R.26E.	101288
Ace 55-A	411	245	Sec. 2,	T.6S.,	R.26E.	267894
Ace 56-A	410	413	Sec. 1,	T.6S.,	R.26E.	101290
Ace 57-A	410	415	Sec. 1,	T.6S.,	R.26E.	101291
Ace 58-A	410	417	Sec. 1,	T.6S.,	R.26E.	101292
Ace 59-A	410	419	Sec. 1,	T.6S.,	R.26E.	101293
Ace 60-A	410	421	Sec. 1,	T.6S.,	R.26E.	101294
Ace 61-A	410	423	Sec. 1,	T.6S.,	R.26E.	101295
Ace 62-A	410	425	Sec. 1,	T.6S.,	R.26E.	101296
A-1A	410	469	Sec. 12,	T.6S.,	R.26E.	67596
Burgermeister-A	410	475	Sec. 11,	T.6S.,	R.26E.	67597
Bush 17A	53	371	Sec. 23,	T.6S.,	R.26E.	67600
Bush 18A	53	372	Sec. 23,	T.6S.,	R.26E.	67601
Bush 19A	53	373	Sec. 23,	T.6S.,	R.26E.	67602
Bush 20A	53	374	Sec. 23,	T.6S.,	R.26E.	67603
Bush 21A	53	375	Sec. 23,	T.6S.,	R.26E.	67604
Bush 22A	53	376	Sec. 23,	T.6S.,	R.26E.	67605
Bush 23A	53	377	Sec. 23,	T.6S.,	R.26E.	67606
Bush 24A	53	378	Sec. 23,	T.6S.,	R.26E.	67607
Bush 25A	53	379	Sec. 14,	T.6S.,	R.26E.	67608
Bush 26A	53	380	Sec. 14,	T.6S.,	R.26E.	67609
Bush 27A	53	381	Sec. 14,	T.6S.,	R.26E.	67610
Bush 28A	53	382	Sec. 14,	T.6S.,	R.26E.	67611
Bush 29A	53	383	Sec. 14,	T.6S.,	R.26E.	67612
Bush 30A	53	384	Sec. 14,	T.6S.,	R.26E.	67613
Bush 31A	53	385	Sec. 14,	T.6S.,	R.26E.	67614
Bush 32A	53	386	Sec. 14,	T.6S.,	R.26E.	67615
Bush 33A	53	387	Sec. 14,	T.6S.,	R.26E.	67616
Bush 34A	53	388	Sec. 14,	T.6S.,	R.26E.	67617

9:00 A.M.
PHOENIX, ARIZONA

RECEIVED
BLM. AZ STATE OFFICE
SEP 23 '91

Name of Claim	Recorded		Location Notice is Posted in			Serial Number
	Book	Page	Section	Township	Range	
Bush 35A	53	389	Sec. 14,	T.6S.,	R.26E.	67618
Bush 36A	53	390	Sec. 14,	T.6S.,	R.26E.	67619
Consolidated Metals No. 6R	411	241	Sec. 12,	T.6S.,	R.26E.	290504
Consolidated Metals No. 7R	411	243	Sec. 12,	T.6S.,	R.26E.	290505
Consolidated Metals No. 8-A	410	433	Sec. 12,	T.6S.,	R.26E.	67623
Consolidated Metals No. 9-A	410	435	Sec. 12,	T.6S.,	R.26E.	67624
Consolidated Metals No. 10-A	410	437	Sec. 12,	T.6S.,	R.26E.	67625
Consolidated Metals No. 11-A	410	439	Sec. 12,	T.6S.,	R.26E.	67626
Consolidated Metals No. 12-A	410	441	Sec. 12,	T.6S.,	R.26E.	67627
Consolidated Metals No. 15-A	410	443	Sec. 12,	T.6S.,	R.26E.	67628
Consolidated Metals No. 16-A	410	445	Sec. 12,	T.6S.,	R.26E.	67629
Consolidated Metals No. 17-A	410	447	Sec. 12,	T.6S.,	R.26E.	67630
Consolidated Metals No. 18-A	410	449	Sec. 12,	T.6S.,	R.26E.	67631
Consolidated Metals No. 20-A	410	451	Sec. 12,	T.6S.,	R.26E.	67633
Coors-A	410	471	Sec. 12,	T.6S.,	R.26E.	67634
Griesdieck-A	410	473	Sec. 12,	T.6S.,	R.26E.	67637
Ironwood-A	410	453	Sec. 12,	T.6S.,	R.26E.	67638
Ithaca No. 9-A	410	455	Sec. 12,	T.6S.,	R.26E.	67639
Ithaca No. 12-A	410	457	Sec. 12,	T.6S.,	R.26E.	67640
Ithaca No. 15-A	410	459	Sec. 12,	T.6S.,	R.26E.	67641
Ithaca No. 20-A	410	461	Sec. 12,	T.6S.,	R.26E.	67642
Knob Hill No. 20R	411	235	Sec. 12,	T.6S.,	R.26E.	290501
Knob Hill No. 22R	411	237	Sec. 12,	T.6S.,	R.26E.	290502
Lulu Belle-R	411	239	Sec. 12,	T.6S.,	R.26E.	290503
Mesquite-A	410	427	Sec. 12,	T.6S.,	R.26E.	67654
Pabst-A	414	37	Sec. 14,	T.6S.,	R.26E.	67655
Schlitz-A	414	35	Sec. 14,	T.6S.,	R.26E.	67656
LS-21	410	379	Sec. 12,	T.6S.,	R.26E.	289500
LS-22	410	381	Sec. 11,	T.6S.,	R.26E.	289501
LS-23	410	383	Sec. 12,	T.6S.,	R.26E.	289502
LS-24	410	385	Sec. 11,	T.6S.,	R.26E.	289503
LS-25	410	387	Sec. 12,	T.6S.,	R.26E.	289504
LS-26	410	389	Sec. 12,	T.6S.,	R.26E.	289505
LS-29	410	395	Sec. 1,	T.6S.,	R.26E.	289508
LS-30	414	39	Sec. 23,	T.6S.,	R.26E.	293492
LS-31	414	41	Sec. 23,	T.6S.,	R.26E.	293493
LS-32	414	43	Sec. 23,	T.6S.,	R.26E.	293494
LS-33	414	45	Sec. 23,	T.6S.,	R.26E.	293495
LS-34	414	47	Sec. 14,	T.6S.,	R.26E.	293496
LS-35	414	49	Sec. 14,	T.6S.,	R.26E.	293497
LS-36	414	51	Sec. 14,	T.6S.,	R.26E.	293498
LS-61	420	45	Sec. 6,	T.6S.,	R.27E.	298860

9:00 A.M.
PHOENIX, ARIZONA

RECEIVED
BLM. AZ STATE OFFICE
SEP 23 '91

UNITED STATES
DEPARTMENT OF THE INTERIOR
BUREAU OF LAND MANAGEMENT

RECEIPT AND ACCOUNTING ADVICE

NO. 1666630

SM/AZ

09/23/91

Subject: AFFIDAVITS OF ASSESSMENT WORK (106) 2 30 12 530.00

Applicant:

PHELPS DODGE CORPORATION
MORENCI BRANCH
P. O. BOX 187
MORENCI, ARIZONA 85540

SAME - CK #30218148

Remitter: 865-4521

Assignor:

LEASE MANAGEMENT DATA NEW UPDATE PAYMENT

ORIGINAL SERIAL NO.	ASG.	TYPE	ST.	CTY.	FUND SYMBOL	ACRES/UNITS	RATE
AMC 101253, ET AL							

AMOUNT	ANV. DATE	EXP. DATE	BILL CYC.	S/C	DISTRICT	NEXT BILL	MISC. DATA	U of M	ACTUAL UNITS

ASSIGNMENT SERIAL NO.	ASG.	TYPE	ST.	CTY.	FUND SYMBOL	ACRES/UNITS	RATE

AMOUNT	ANV. DATE	EXP. DATE	BILL CYC.	S/C	DISTRICT	NEXT BILL	MISC. DATA	U of M	ACTUAL UNITS

APPLY REMITTANCE

ACTION	FUND SYMBOL	CTY.	AMOUNT
FILING FEE			
RENTAL			
UNEARNED			
REFUND			
TOTAL			
AMOUNT DUE			

Remarks:

Ack. *sgm*

BY:

DATE:

- Lease in Escrow?
- KGS? Of Interest?
- Auto Escalates? Operating Rights?
- Auto Renew? Operator
- Bond Filed?

FOR MMS USE ONLY

BILLEE NUMBER	FOREST REFUGE
OCS SECTION CODE	

CASE FOLDER COPY



MORENCI INC. P.O. BOX 187 MORENCI, ARIZONA 85540 (602) 865-4521

RECEIVED
B.L.M. AZ STATE OFFICE

DEC 17 1990

7:45 A.M.
PHOENIX, ARIZONA

66892

December 13, 1990

293492

289500

144951

101235

118264

283327

249804

291882

270519

296318

78672

298849

19250

224951

165044

304200

78902

128680

308967

293157

Bureau of Land Management
U.S. Department of the Interior
P.O. Box 16563
Phoenix, AZ 85011

Attention: Mining Claims Division

Gentlemen:

As per our telephone conversation on December 7, 1990, in dealing with mining claims controlled by Phelps Dodge Corporation, Morenci Branch, the following address should be listed for any correspondence in regard to these claims.

Phelps Dodge Corporation
Morenci Branch
4521 St. Hwy. 666
Morenci, AZ 85540-9795
Attention: Geology Department

Attached is a list of the lead file numbers for the claims that currently are controlled from this department.

Your prompt action is requested in handling this request. Thank you.

Sincerely yours,


Fred P. Felkins
Geological Technician

FPF:lms

Attachment

c: F. J. Menzer/File G-025 (w/attach.)

MAILED

DEC 14 1990

ENTERED IN COMPUTER
2-21-91/4

RECEIVED
B.L.M. AZ STATE OFFICE

DEC 17 1990

7:45 A.M.
PHOENIX, ARIZONA

The following are BLM lead files for mining claims controlled by Phelps Dodge Corporation, Morenci Branch:

✓ 66892—67906 ✓
✓ 293492—293498 ✓
✓ ~~289524~~, 289500—289528 ✓
✓ 101235—101296 ✓
✓ 283327—283346 ✓
✓ 291882—291899 ✓
✓ 296318—296325 ✓
✓ 298849—298860 ✓
~~289500~~ ✓
✓ 224951—224964 ✓
✓ ~~78672—78901~~
✓ 304200 ✓
✓ 128680—128688 ✓
✓ 194951—194959 ✓
✓ 118264—118849 ✓
✓ 299804 ✓
270519—270526 ✓
78672—78901 ✓
19250—19290 ✓
165044—165063 ✓
~~165052~~
78902—79732 ✓
308967—308984 ✓
- 293157 ✓

FPF:lms
12-13-90

NOV 15 1990

7:45 A.M.
PHOENIX, ARIZO

66892
293157
298848
101235
267894
ss: 290501
289500
291882
293492

AFFIDAVIT OF LABOR PERFORMED
AND IMPROVEMENTS MADE

STATE OF ARIZONA
County of Greenlee



11-13-90 8:55 A.M. 14.00 437
STATE OF ARIZONA, County of Graham, ss Fee \$ No. _____
I hereby certify that the within instrument was filed and recorded
request of Phelps Dodge Corp
In Docket No. 430 Page 577-80 and indexed in Mini
Witness my hand and official seal the day and year aforesaid.
SHIRLEY ANGLE
COUNTY RECORDER BY Shirley Angle Dept

Fred J. Menzer, being first duly sworn, deposes and says that he is

a citizen of the United States and more than eighteen (18) years of age, and resides in Morenci, County of Greenlee, State of Arizona, and is personally acquainted with the mining claims situated in the Lone Star Mining District, Graham County, Arizona, the names and books and pages of recording in the office of the County Recorder of Graham County, Arizona, and the Bureau of Land Management serial numbers and the location of the Notices of Location of which are described in Exhibit "A" attached hereto and by this reference incorporated herein.

That between 12 o'clock noon September 1, 1989 and 12 o'clock noon September 1, 1990 at least One Hundred Dollars (\$100.00) worth of work and improvements were done and performed for the benefit of each of the aforementioned claims. Such work and improvements were made by and at the expense of Phelps Dodge Corporation, owners of said claims, whose address is 4521 St. Hwy. 666, Morenci, Arizona, 85540-9795, for the purpose of complying with the laws of the United States pertaining to assessment or annual work and Drilling Services Company of Chandler, Arizona was the entity employed by said owner and who labored upon said claims, did said work and improvements, the same being as follows; to wit: Diamond drilling in two exploration holes numbered LS-179 through LS-188. A total of 4,842 feet was drilled, along with the construction of ten drill sites.


Said labor was performed and improvements made at the expense of Phelps Dodge Corporation for the benefit of each and all of said mining claims comprising said contiguous group as part of a general plan of exploration, improvements and development, and they tend to explore, improve and develop each and all of said mining claims. The amount expended for and the value of said labor and improvements is more than One Hundred Dollars (\$100.00) for each of the mining claims and at least said amount was allocated to each of

the mining claims. Said expenditure was made in good faith for the purpose of exploring, improving and developing said contiguous groups of mining claims, and was intended as annual labor and improvements for each and all of the above-described unpatented mining claims for the assessment year ending at 12 o'clock Meridian, September 1, 1990.

F. Menzer
For Phelps Dodge Corporation

STATE OF ARIZONA }
County of Greenlee } ss:

Subscribed and sworn to before me this 8th day of November, 1990, by Fred J. Menzer.



Linda M. Stacy
Notary Public

My Commission Expires:

My Commission Expires March 16, 1993

RECEIVED
B.L.M. AZ STATE OFFICE
NOV 15 1990
7:45 A.M.
PHOENIX, ARIZONA

NOV 15 1990

7:45 A.M.
PHOENIX, ARIZONA

EXHIBIT "A"

Name of Claim	Recorded		Location Notice is Posted in			BLM Serial Number
	Book	Page	Section	Township	Range	
Ace 19A ✓	414	31	Sec. 14,	T.6S.,	R.26E.	101253 ✓
Ace 20A ✓	414	33	Sec. 14,	T.6S.,	R.26E.	101254 ✓
Ace No. 21	324	276	Sec. 1,	T.6S.,	R.26E.	101255 .
Ace No. 22	324	278	Sec. 1,	T.6S.,	R.26E.	101256 .
Ace No. 23	324	280	Sec. 1,	T.6S.,	R.26E.	101257 .
Ace No. 24	324	282	Sec. 1,	T.6S.,	R.26E.	101258 .
Ace No. 25	324	284	Sec. 1,	T.6S.,	R.26E.	101259 .
Ace No. 26	324	286	Sec. 1,	T.6S.,	R.26E.	101260 .
Ace No. 27	324	288	Sec. 1,	T.6S.,	R.26E.	101261 .
Ace No. 28	324	290	Sec. 1,	T.6S.,	R.26E.	101262 .
Ace No. 29	324	292	Sec. 1,	T.6S.,	R.26E.	101263 .
Ace No. 30	324	294	Sec. 1,	T.6S.,	R.26E.	101264 .
Ace No. 31	324	296	Sec. 1,	T.6S.,	R.26E.	101265 .
Ace No. 32	324	298	Sec. 6,	T.6S.,	R.27E.	101266 .
Ace No. 33 ✓	324	300	Sec. 6,	T.6S.,	R.27E.	101267 . ✓
Ace No. 34	324	302	Sec. 6,	T.6S.,	R.27E.	101268 .
Ace No. 35	324	304	Sec. 1,	T.6S.,	R.26E.	101269 .
Ace No. 36	324	306	Sec. 1,	T.6S.,	R.26E.	101270 .
Ace No. 37	324	308	Sec. 6,	T.6S.,	R.27E.	101271 .
Ace No. 38	324	310	Sec. 6,	T.6S.,	R.27E.	101272 .
Ace No. 39	324	312	Sec. 6,	T.6S.,	R.27E.	101273 .
Ace No. 40	324	314	Sec. 6,	T.6S.,	R.27E.	101274 .
Ace No. 41	324	316	Sec. 6,	T.6S.,	R.27E.	101275 .
Ace No. 42	324	318	Sec. 6,	T.6S.,	R.27E.	101276 .
Ace No. 43	324	320	Sec. 6,	T.6S.,	R.27E.	101277 .
Ace No. 44	324	322	Sec. 6,	T.6S.,	R.27E.	101278 .
Ace No. 45	324	324	Sec. 6,	T.6S.,	R.27E.	101279 .
Ace No. 46	324	326	Sec. 6,	T.6S.,	R.27E.	101280 .
Ace No. 47 ✓	324	328	Sec. 6,	T.6S.,	R.27E.	101281 ✓
Ace 48-A ✓	410	397	Sec. 11,	T.6S.,	R.26E.	101282 .
Ace 49-A ✓	410	399	Sec. 11,	T.6S.,	R.26E.	101283 .
Ace 50-A ✓	410	401	Sec. 11,	T.6S.,	R.26E.	101284 .
Ace 51-A ✓	410	403	Sec. 11,	T.6S.,	R.26E.	101285 .
Ace 52-A ✓	410	405	Sec. 11,	T.6S.,	R.26E.	101286 .
Ace 53-A ✓	410	407	Sec. 11,	T.6S.,	R.26E.	101287 .
Ace 54-A ✓	410	409	Sec. 2,	T.6S.,	R.26E.	101288 .
Ace 55-A ✓	411	245	Sec. 2,	T.6S.,	R.26E.	267894 ✓
Ace 56-A	410	413	Sec. 1,	T.6S.,	R.26E.	101290 .
Ace 57-A	410	415	Sec. 1,	T.6S.,	R.26E.	101291 . ✓
Ace 58-A	410	417	Sec. 1,	T.6S.,	R.26E.	101292 .
Ace 59-A	410	419	Sec. 1,	T.6S.,	R.26E.	101293 .
Ace 60-A	410	421	Sec. 1,	T.6S.,	R.26E.	101294 .
Ace 61-A	410	423	Sec. 1,	T.6S.,	R.26E.	101295 .
Ace 62-A ✓	410	425	Sec. 1,	T.6S.,	R.26E.	101296 .
A-1A ✓	410	469	Sec. 12,	T.6S.,	R.26E.	67598 . 67596
Burgermeister-A ✓	410	475	Sec. 11,	T.6S.,	R.26E.	67597 .
Bush 17A -	53	371	Sec. 23,	T.6S.,	R.26E.	67600 -
Bush 18A -	53	372	Sec. 23,	T.6S.,	R.26E.	67601 .
Bush 19A -	53	373	Sec. 23,	T.6S.,	R.26E.	67602 .
Bush 20A -	53	374	Sec. 23,	T.6S.,	R.26E.	67603 .
Bush 21A -	53	375	Sec. 23,	T.6S.,	R.26E.	67604 .
Bush 22A -	53	376	Sec. 23,	T.6S.,	R.26E.	67605 .
Bush 23A -	53	377	Sec. 23,	T.6S.,	R.26E.	67606 .
Bush 24A -	53	378	Sec. 23,	T.6S.,	R.26E.	67607 .
Bush 25A -	53	379	Sec. 14,	T.6S.,	R.26E.	67608 . ✓
Bush 26A -	53	380	Sec. 14,	T.6S.,	R.26E.	67609 .
Bush 27A -	53	381	Sec. 14,	T.6S.,	R.26E.	67610 .
Bush 28A -	53	382	Sec. 14,	T.6S.,	R.26E.	67611 .
Bush 29A -	53	383	Sec. 14,	T.6S.,	R.26E.	67612 .
Bush 30A -	53	384	Sec. 14,	T.6S.,	R.26E.	67613 .
Bush 31A -	53	385	Sec. 14,	T.6S.,	R.26E.	67614 .
Bush 32A -	53	386	Sec. 14,	T.6S.,	R.26E.	67615 .
Bush 33A -	53	387	Sec. 14,	T.6S.,	R.26E.	67616 .
Bush 34A -	53	388	Sec. 14,	T.6S.,	R.26E.	67617 .

NOV 15 1990

7:45 A.M.
PHOENIX, ARIZONA

-2-

Name of Claim	Recorded		Location Notice is Posted in			BLM Serial Number
	Book	Page	Section	Township	Range	
Bush 35A ✓	53	389	Sec. 14,	T.6S.,	R.26E.	67618 ✓
Bush 36A ✓	53	390	Sec. 14,	T.6S.,	R.26E.	67619 ✓
Consolidated Metals No. 6R ✓	411	241	Sec. 12,	T.6S.,	R.26E.	290504 ✓
Consolidated Metals No. 7R ✓	411	243	Sec. 12,	T.6S.,	R.26E.	290505 ✓
Consolidated Metals No. 8-A ✓	410	433	Sec. 12,	T.6S.,	R.26E.	67623 ✓
Consolidated Metals No. 9-A ✓	410	435	Sec. 12,	T.6S.,	R.26E.	67624 ✓
Consolidated Metals No. 10-A ✓	410	437	Sec. 12,	T.6S.,	R.26E.	67625 ✓
Consolidated Metals No. 11-A ✓	410	439	Sec. 12,	T.6S.,	R.26E.	67626 ✓
Consolidated Metals No. 12-A ✓	410	441	Sec. 12,	T.6S.,	R.26E.	67627 ✓
Consolidated Metals No. 15-A ✓	410	443	Sec. 12,	T.6S.,	R.26E.	67628 ✓
Consolidated Metals No. 16-A ✓	410	445	Sec. 12,	T.6S.,	R.26E.	67629 ✓
Consolidated Metals No. 17-A ✓	410	447	Sec. 12,	T.6S.,	R.26E.	67630 ✓
Consolidated Metals No. 18-A ✓	410	449	Sec. 12,	T.6S.,	R.26E.	67631 ✓
Consolidated Metals No. 20-A ✓	410	451	Sec. 12,	T.6S.,	R.26E.	67633 ✓
Coors-A ✓	410	471	Sec. 12,	T.6S.,	R.26E.	67634 ✓
Griesdieck-A ✓	410	473	Sec. 12,	T.6S.,	R.26E.	67637 ✓
Ironwood-A ✓	410	453	Sec. 12,	T.6S.,	R.26E.	67638 ✓
Ithaca No. 9-A ✓	410	455	Sec. 12,	T.6S.,	R.26E.	67639 ✓
Ithaca No. 12-A ✓	410	457	Sec. 12,	T.6S.,	R.26E.	67640 ✓
Ithaca No. 15-A ✓	410	459	Sec. 12,	T.6S.,	R.26E.	67641 ✓
Ithaca No. 20-A ✓	410	461	Sec. 12,	T.6S.,	R.26E.	67642 ✓
Knob Hill No. 20R ✓	411	235	Sec. 12,	T.6S.,	R.26E.	290501 ✓
Knob Hill No. 22R ✓	411	237	Sec. 12,	T.6S.,	R.26E.	290502 ✓
Lulubelle-R ✓	411	239	Sec. 12,	T.6S.,	R.26E.	290503 ✓
Mesquite-A ✓	410	427	Sec. 12,	T.6S.,	R.26E.	67654 ✓
Pabst-A ✓	414	37	Sec. 14,	T.6S.,	R.26E.	67655 ✓
Schlitz-A ✓	414	35	Sec. 14,	T.6S.,	R.26E.	67656 ✓
LS-21 ✓	410	379	Sec. 12,	T.6S.,	R.26E.	289500 ✓
LS-22 ✓	410	381	Sec. 11,	T.6S.,	R.26E.	289501 ✓
LS-23 ✓	410	383	Sec. 12,	T.6S.,	R.26E.	289502 ✓
LS-24 ✓	410	385	Sec. 11,	T.6S.,	R.26E.	289503 ✓
LS-25 ✓	410	387	Sec. 12,	T.6S.,	R.26E.	289504 ✓
LS-26 ✓	410	389	Sec. 12,	T.6S.,	R.26E.	289505 ✓
Relocated as LS-26R ✓ <i>closed</i>	412	826	Sec. 12,	T.6S.,	R.26E.	293157 ✓ <i>closed</i>
LS-29 ✓	410	395	Sec. 1,	T.6S.,	R.26E.	289508 ✓
Relocated as LS-29R ✓ <i>closed</i>	412	307	Sec. 1,	T.6S.,	R.26E.	291884 ✓ <i>closed</i>
LS-30 ✓	414	39	Sec. 23,	T.6S.,	R.26E.	293492 ✓
LS-31 ✓	414	41	Sec. 23,	T.6S.,	R.26E.	293493 ✓
LS-32 ✓	414	43	Sec. 23,	T.6S.,	R.26E.	293494 ✓
LS-33 ✓	414	45	Sec. 23,	T.6S.,	R.26E.	293495 ✓
LS-34 ✓	414	47	Sec. 14,	T.6S.,	R.26E.	293496 ✓
LS-35 ✓	414	49	Sec. 14,	T.6S.,	R.26E.	293497 ✓
LS-36 ✓	414	51	Sec. 14,	T.6S.,	R.26E.	293498 ✓
LS-61 ✓	420	45	Sec. 6,	T.6S.,	R.27E.	298860 ✓

Form 4370-41F
(March 1984)

UNITED STATES
DEPARTMENT OF THE INTERIOR
BUREAU OF LAND MANAGEMENT

RECEIPT AND ACCOUNTING ADVICE

NO. 1662193

SM/AZ 11/15/90

Subject: AFFIDAVITS OF ASSESSMENT WORK (108) ✓

2 15 12

540.00

Applicant:
PHELPS DODGE CORPORATION
MORENCI MINING
P. O. BOX 187
MORENCI, AZ 85540

Remitter: SAME - CK #30216438
865-4521

OK
Up

Assignor:

LEASE MANAGEMENT DATA									
<input type="checkbox"/> NEW <input type="checkbox"/> UPDATE <input type="checkbox"/> PAYMENT									
ORIGINAL SERIAL NO.	ASG.	TYPE	ST.	CTY.	FUND SYMBOL			ACRES/UNITS	RATE
AMC 101253, ET AL									
AMOUNT	ANV. DATE	EXP. DATE	BILL CYC.	S/C	DISTRICT	NEXT BILL	MISC. DATA	U of M	ACTUAL UNITS
ASSIGNMENT SERIAL NO.	ASG.	TYPE	ST.	CTY.	FUND SYMBOL			ACRES/UNITS	RATE
AMOUNT	ANV. DATE	EXP. DATE	BILL CYC.	S/C	DISTRICT	NEXT BILL	MISC. DATA	U of M	ACTUAL UNITS

APPLY REMITTANCE			
ACTION	FUND SYMBOL	CTY.	AMOUNT
FILING FEE			
RENTAL			
UNEARNED			
REFUND			
TOTAL			
AMOUNT DUE			

Remarks:

Accumulated 20m

BY:

DATE:

<input type="checkbox"/> Lease in Escrow?	Of Interest?
<input type="checkbox"/> KGS?	Operating Rights?
<input type="checkbox"/> Auto Escalates?	Operator
<input type="checkbox"/> Auto Renew?	Bond Filed?

FOR MMS USE ONLY		
BILLEE	NUMBER	FOREST REFUGE
OCS SECTION	CODE	

ACCOUNTING ADVICE COPY

NOV 15 199

7:45 A.M.
PHOENIX, ARIZ

AFFIDAVIT OF LABOR PERFORMED
AND IMPROVEMENTS MADE

STATE OF ARIZONA }
County of Greenlee }

101235
289500
291882
66892



11-13-90 8:55 A.M. 14.00 No. 43

STATE OF ARIZONA, County of Graham, ss Fee \$

I hereby certify that the within instrument was filed and record
request of Phelps Dodge Corp

In Docket No. 430 Page 581-4 and indexed Mini

Witness my hand and official seal the day and year afores
SHIRLEY ANGLE

COUNTY RECORDER BY Jamie Dunson

Fred J. Menzer, being first duly sworn, deposes and says that he is a citizen of the United States and more than eighteen (18) years of age, and resides in Morenci, County of Greenlee, State of Arizona, and is personally acquainted with the mining claims situated in the Lone Star Mining District, Graham County, Arizona, the names and books and pages of recording in the office of the County Recorder of Graham County, Arizona, and the Bureau of Land Management serial numbers and the location of the Notices of Location of which are described in Exhibit "A" attached hereto and by this reference incorporated herein.

That between 12 o'clock noon September 1, 1989 and 12 o'clock noon September 1, 1990 at least One Hundred Dollars (\$100.00) worth of work and improvements were done and performed for the benefit of each of the aforementioned claims. Such work and improvements were made by and at the expense of Phelps Dodge Corporation, owners of said claims, whose address is 4521 St. Hwy. 666, Morenci, Arizona, 85540-9795, for the purpose of complying with the laws of the United States pertaining to assessment or annual work and Drilling Services Company of Chandler, Arizona was the entity employed by said owner and who labored upon said claims, did said work and improvements, the same being as follows; to wit: Diamond drilling in two exploration holes numbered LS-179 through LS-188. A total of 4,842 feet was drilled, along with the construction of ten drill sites.


Said labor was performed and improvements made at the expense of Phelps Dodge Corporation for the benefit of each and all of said mining claims comprising said contiguous group as part of a general plan of exploration, improvements and development, and they tend to explore, improve and develop each and all of said mining claims. The amount expended for and the value of said labor and improvements is more than One Hundred Dollars (\$100.00) for each of the mining claims and at least said amount was allocated to each of

the mining claims. Said expenditure was made in good faith for the purpose of exploring, improving and developing said contiguous groups of mining claims, and was intended as annual labor and improvements for each and all of the above-described unpatented mining claims for the assessment year ending at 12 o'clock Meridian, September 1, 1990.


For Phelps Dodge Corporation

STATE OF ARIZONA }
County of Greenlee } ss:

Subscribed and sworn to before me this 8th day of November, 1990, by Fred J. Menzer.


My Commission Expires:
My Commission Expires March 16, 1993


Notary Public

RECEIVED
B.L.M. AZ STATE OFFICE
NOV 15 1990
7:45 A.M.
PHOENIX, ARIZONA

NOV 15 1990

7:45 A.M.
PHOENIX, ARIZONA

EXHIBIT "A"

Name of Claim	Recorded		Location Notice is Posted in			Serial Number
	Book	Page	Section	Township	Range	
Ace 18-A ✓	410	355	Sec. 18,	T.6S.,	R.27E.	x101252 -
Beta 81R ✓	410	357	Sec. 18,	T.6S.,	R.27E.	x289517 ✓
Relocated as Beta 81R ✓ <i>closed</i>	412	325	Sec. 18,	T.6S.,	R.27E.	291893 ✓ <i>closed</i>
Beta 83A ✓	410	359	Sec. 18,	T.6S.,	R.27E.	x67866 ✓
Beta 84A ✓	410	361	Sec. 18,	T.6S.,	R.27E.	x 67867 <i>67867</i> ✓
Beta 85R ✓	410	363	Sec. 18,	T.6S.,	R.27E.	x289518 ✓
Relocated as Beta 85R ✓ <i>closed</i>	412	327	Sec. 18,	T.6S.,	R.27E.	291894 ✓ <i>closed</i>
Beta 86A ✓	410	365	Sec. 18,	T.6S.,	R.27E.	x67869 ✓
Beta 87R ✓	410	367	Sec. 18,	T.6S.,	R.27E.	x289519 ✓
Relocated as Beta 87R ✓ <i>closed</i>	412	329	Sec. 18,	T.6S.,	R.27E.	291895 ✓ <i>closed</i>
Beta 88A ✓	410	369	Sec. 18,	T.6S.,	R.27E.	x67871 ✓
Beta 89R ✓	410	371	Sec. 18,	T.6S.,	R.27E.	x289520 ✓
Relocated as Beta 89R ✓ <i>closed</i>	412	331	Sec. 18,	T.6S.,	R.27E.	291896 ✓ <i>closed</i>
Beta 90R ✓	410	373	Sec. 18,	T.6S.,	R.27E.	x289521 ✓
Relocated as Beta 90R ✓ <i>closed</i>	412	333	Sec. 18,	T.6S.,	R.27E.	291897 ✓ <i>closed</i>
Beta 92R ✓	410	375	Sec. 18,	T.6S.,	R.27E.	x289522 ✓
Relocated as Beta 92R ✓ <i>closed</i>	412	335	Sec. 18,	T.6S.,	R.27E.	291898 ✓ <i>closed</i>
Beta 94R ✓ <i>closed</i> <i>8-19-1990</i>	410	379	Sec. 18,	T.6S.,	R.27E.	289523 ✓ <i>closed</i>
Relocated as Beta 94R ✓ <i>closed</i>	412	337	Sec. 18,	T.6S.,	R.27E.	291899 ✓ <i>closed</i>
Gamma No. 83R ✓	410	345	Sec. 18,	T.6S.,	R.27E.	x289512 ✓
Relocated as Gamma 83R ✓ <i>closed</i>	412	315	Sec. 18,	T.6S.,	R.27E.	291888 ✓ <i>closed</i>
Gamma No. 85R ✓	410	347	Sec. 18,	T.6S.,	R.27E.	x289513 ✓
Relocated as Gamma 85R ✓ <i>closed</i>	412	319	Sec. 18,	T.6S.,	R.27E.	291889 ✓ <i>closed</i>
Gamma No. 87R ✓	410	349	Sec. 7,	T.6S.,	R.27E.	x289514 ✓
Relocated as Gamma 87R ✓ <i>closed</i>	412	319	Sec. 7,	T.6S.,	R.27E.	291890 ✓ <i>closed</i>
Gamma No. 89R ✓	410	351	Sec. 7,	T.6S.,	R.27E.	x289515 ✓
Relocated as Gamma 89R ✓ <i>closed</i>	412	321	Sec. 7,	T.6S.,	R.27E.	291891 ✓ <i>closed</i>
Gamma No. 91R ✓	410	353	Sec. 7,	T.6S.,	R.27E.	x289516 ✓
Relocated as Gamma 91R ✓ <i>closed</i>	412	323	Sec. 7,	T.6S.,	R.27E.	291892 ✓ <i>closed</i>
Jinks 22A ✓	410	341				x67897 ✓
Jinks 23A ✓	410	343	Sec. 7,	T.6S.,	R.27E.	x67898 ✓
Juanita A ✓	410	333	Sec. 7,	T.6S.,	R.27E.	x67903 ✓
Round Ridge No. 1R ✓	410	335	Sec. 18,	T.6S.,	R.27E.	x289509 ✓
Relocated as Round Ridge 1R ✓ <i>closed</i>	412	309	Sec. 18,	T.6S.,	R.27E.	291885 ✓ <i>closed</i>
Round Ridge No. 2R ✓	410	337	Sec. 18,	T.6S.,	R.27E.	x289510 ✓
Relocated as Round Ridge 2R ✓ <i>closed</i>	412	311	Sec. 18,	T.6S.,	R.27E.	291886 ✓ <i>closed</i>
Round Ridge No. 3R ✓	410	339	Sec. 18,	T.6S.,	R.27E.	x289511 ✓
Relocated as Round Ridge 3R ✓ <i>closed</i>	412	313	Sec. 18,	T.6S.,	R.27E.	291887 ✓ <i>closed</i>
LS-27 ✓	410	391	Sec. 7,	T.6S.,	R.27E.	x289506 ✓
Relocated as LS-27R ✓	412	303	Sec. 7,	T.6S.,	R.27E.	x291882 ✓
LS-28 ✓	410	393	Sec. 18,	T.6S.,	R.27E.	x289507 ✓
Relocated as LS-28R ✓	412	305	Sec. 18,	T.6S.,	R.27E.	x291883 ✓

UNITED STATES
DEPARTMENT OF THE INTERIOR
BUREAU OF LAND MANAGEMENT

RECEIPT AND ACCOUNTING ADVICE

NO. 13,000
SM/AZ 11/15/90

Subject: AFFIDAVITS OF ASSESSMENT WORK (42)

2 16 12

210.00

Applicant:

PHELPS DODGE CORPORATION
MORENCI MINING
P. O. BOX 187
MORENCI, AZ 85540

SAME - CK #30216435
Remitter: 865-4521

ok y

Assignor:

LEASE MANAGEMENT DATA NEW UPDATE PAYMENT

ORIGINAL SERIAL NO.	ASG.	TYPE	ST.	CTY.	FUND SYMBOL	ACRES/UNITS	RATE
AMC 101252, ET AL							

AMOUNT	ANV. DATE	EXP. DATE	BILL CYC.	S/C	DISTRICT	NEXT BILL	MISC. DATA	U of M	ACTUAL UNITS

ASSIGNMENT SERIAL NO.	ASG.	TYPE	ST.	CTY.	FUND SYMBOL	ACRES/UNITS	RATE

AMOUNT	ANV. DATE	EXP. DATE	BILL CYC.	S/C	DISTRICT	NEXT BILL	MISC. DATA	U of M	ACTUAL UNITS

APPLY REMITTANCE

ACTION	FUND SYMBOL	CTY.	AMOUNT
FILING FEE			
RENTAL			
UNEARNED			
REFUND			
TOTAL			
AMOUNT DUE			

Remarks:

Acknowledged 2/20/91

BY:

DATE:

- Lease in Escrow?
- KGS?
- Auto Escalates?
- Auto Renew?

- Of Interest?
- Operating Rights?
- Operator
- Bond Filed?

FOR MMS USE ONLY

BILLEE		FOREST REFUGE
NUMBER		
OCS SECTION		
CODE		

ACCOUNTING ADVICE COPY

**AFFIDAVIT OF LABOR PERFORMED
AND IMPROVEMENTS MADE**

15.00 4981

STATE OF ARIZONA)
County of Greenlee) ss:



STATE OF ARIZONA, County of Graham, ss Fee \$ _____ No. _____
I hereby certify that the within instrument was filed and recorded at
request of Phelps Dodge 11-8-89 12:45 PM
In Docket No. 421 Page 347-52 and Indexed in Mining
Witness my hand and official seal the day and year aforesaid.
SHIRLEY ANGLE
COUNTY RECORDER BY [Signature] Deputy

101253
267894
67586
290501
289500
②
90

Fred J. Menzer, being first duly sworn, deposes and says that he is a citizen of the United States and more than eighteen (18) years of age, and resides in Morenci, County of Greenlee, State of Arizona, and is personally acquainted with the mining claims situated in the Lone Star Mining District, Graham County, Arizona, the names and books and pages of recording in the office of the County Recorder of Graham County, Arizona, and the Bureau of Land Management serial numbers and the location of the Notices of Location of which are described in Exhibit "A" attached hereto and by this reference incorporated herein.

That between 12 o'clock noon September 1, 1988 and 12 o'clock noon September 1, 1989 at least Ten Thousand One Hundred Dollars (\$10,100.00) worth of work and improvements were done and performed for the benefit of each of the aforementioned claims. Such work and improvements were made by and at the expense of Phelps Dodge Corporation, owners of said claims, whose address is P. O. Box 187, Morenci, Arizona, 85540, for the purpose of complying with the laws of the United States pertaining to assessment or annual work and CBC Drilling Company of Tucson, Arizona was the entity employed by said owner and who labored upon said claims, did said work and improvements, the same being as follows, to wit: Diamond drilling in two exploration holes numbered LS-177 and LS-178, from the surface to a final depth of 2556 feet and 850 feet respectively.

Said labor was performed and improvements made at the expense of Phelps Dodge Corporation for the benefit of each and all of said mining claims comprising said contiguous group as part of a general plan of exploration, improvements and development, and they tend to explore, improve and develop each and all of said mining claims. The amount expended for and the value of

RECEIVED
B.L.M. AZ STATE OFFICE

NOV 14 1989
7:45 A.M.
PHOENIX, ARIZONA

DOCKET 421 PAGE 347

said labor and improvements is more than One Hundred Dollars (\$100.00) for each of the mining claims and at least said amount was allocated to each of the mining claims. Said expenditure was made in good faith for the purpose of exploring, improving and developing said contiguous groups of mining claims, and was intended as annual labor and improvements for each and all of the above-described unpatented mining claims for the assessment year ending at 12 o'clock Meridian, September 1, 1989.

F. Menzer
For Phelps Dodge Corporation

STATE OF ARIZONA)
County of Greenlee) ss:

Subscribed and sworn to before me this 8th day of November, 1989, by Fred J. Menzer.



Linda M. Stacy
Notary Public

My Commission Expires:

My Commission Expires March 16, 1993

RECEIVED
B.L.M. AZ STATE OFFICE

NOV 14 1989
7:45 A.M.
PHOENIX, ARIZONA

10 # 35
Lead

RECEIVED
 B.L.M. AZ STATE OFFICE

NOV 14 1989

7:45 A.M.
 PHOENIX, ARIZONA

EXHIBIT "A"

Name of Claim	Recorded		Location Notice is Posted in			BLM Serial Number
	Book	Page	Section	Township	Range	
Ace No. 19	324	272	Sec. 14,	T.6S.,	R.26E.	101253 ✓
Ace No. 20	324	274	Sec. 14,	T.6S.,	R.26E.	101254 ✓
Ace No. 21	324	276	Sec. 1,	T.6S.,	R.26E.	101255 ✓
Ace No. 22	324	278	Sec. 1,	T.6S.,	R.26E.	101256 ✓
Ace No. 23	324	280	Sec. 1,	T.6S.,	R.26E.	101257 ✓
Ace No. 24	324	282	Sec. 1,	T.6S.,	R.26E.	101258 ✓
Ace No. 25	324	284	Sec. 1,	T.6S.,	R.26E.	101259 ✓
Ace No. 26	324	286	Sec. 1,	T.6S.,	R.26E.	101260 ✓
Ace No. 27	324	288	Sec. 1,	T.6S.,	R.26E.	101261 ✓
Ace No. 28	324	290	Sec. 1,	T.6S.,	R.26E.	101262 ✓
Ace No. 29	324	292	Sec. 1,	T.6S.,	R.26E.	101263 ✓
Ace No. 30	324	294	Sec. 1,	T.6S.,	R.26E.	101264 ✓
Ace No. 31	324	296	Sec. 1,	T.6S.,	R.26E.	101265 ✓
Ace No. 32	324	298	Sec. 6,	T.6S.,	R.27E.	101266 ✓
Ace No. 33	324	300	Sec. 6,	T.6S.,	R.27E.	101267 ✓
Ace No. 34	324	302	Sec. 6,	T.6S.,	R.27E.	101268 ✓
Ace No. 35	324	304	Sec. 1,	T.6S.,	R.26E.	101269 ✓
Ace No. 36	324	306	Sec. 1,	T.6S.,	R.26E.	101270 ✓
Ace No. 37	324	308	Sec. 6,	T.6S.,	R.27E.	101271 ✓
Ace No. 38	324	310	Sec. 6,	T.6S.,	R.27E.	101272 ✓
Ace No. 39	324	312	Sec. 6,	T.6S.,	R.27E.	101273 ✓
Ace No. 40	324	314	Sec. 6,	T.6S.,	R.27E.	101274 ✓
Ace No. 41	324	316	Sec. 6,	T.6S.,	R.27E.	101275 ✓
Ace No. 42	324	318	Sec. 6,	T.6S.,	R.27E.	101276 ✓
Ace No. 43	324	320	Sec. 6,	T.6S.,	R.27E.	101277 ✓
Ace No. 44	324	322	Sec. 6,	T.6S.,	R.27E.	101278 ✓
Ace No. 45	324	324	Sec. 6,	T.6S.,	R.27E.	101279 ✓
Ace No. 46	324	326	Sec. 6,	T.6S.,	R.27E.	101280 ✓
Ace No. 47	324	328	Sec. 6,	T.6S.,	R.27E.	101281 ✓
Ace No. 48	324	330	Sec. 11,	T.6S.,	R.26E.	101282 ✓
Amended	394	966				
Ace No. 48-A -	410	397	Sec. 11,	T.6S.,	R.26E.	
Ace No. 49	324	332	Sec. 11,	T.6S.,	R.26E.	101283 ✓
Amended	394	968				
Ace No. 49-A -	410	399	Sec. 11,	T.6S.,	R.26E.	
Ace No. 50	324	334	Sec. 11,	T.6S.,	R.26E.	101284 ✓
Amended	394	970				
Ace No. 50-A -	410	401	Sec. 11,	T.6S.,	R.26E.	
Ace No. 51	324	336	Sec. 11,	T.6S.,	R.26E.	101285 ✓
Amended	394	972				
Ace No. 51-A -	410	403	Sec. 11,	T.6S.,	R.26E.	
Ace No. 52	324	338	Sec. 11,	T.6S.,	R.26E.	101286 ✓
Amended	394	974	Sec. 11,	T.6S.,	R.26E.	101286
Ace No. 52-A -	410	405	Sec. 11,	T.6S.,	R.26E.	
Ace No. 53	324	340	Sec. 11,	T.6S.,	R.26E.	101286 ✓
Amended	394	976				101287 ✓
Ace No. 53-A -	410	407	Sec. 11,	T.6S.,	R.26E.	
Ace No. 54	324	342	Sec. 2,	T.6S.,	R.26E.	101288 ✓
Amended	394	978				
Ace No. 54-A -	410	409	Sec. 2,	T.6S.,	R.26E.	
Ace No. 55	324	344	Sec. 2,	T.6S.,	R.26E.	101289 ✓
Relocated	394	964				267894 ✓
Ace No. 55-A -	411	245	Sec. 2,	T.6S.,	R.26E.	
Ace No. 56	324	346	Sec. 1,	T.6S.,	R.26E.	101290 ✓
Amended	394	980				
Ace No. 56-A -	410	413	Sec. 1,	T.6S.,	R.26E.	
Ace No. 57	324	348	Sec. 1,	T.6S.,	R.26E.	101291 ✓
Amended	394	982				
Ace No. 57-A -	410	415	Sec. 1,	T.6S.,	R.26E.	
Ace No. 58	324	350	Sec. 1,	T.6S.,	R.26E.	101292 ✓
Amended	394	984				
Ace No. 58-A -	410	417	Sec. 1,	T.6S.,	R.26E.	
Ace No. 59	324	352	Sec. 1,	T.6S.,	R.26E.	101293 ✓
Amended	394	986				
Ace No. 59-A -	410	419	Sec. 1,	T.6S.,	R.26E.	

42

43

NOV 14 1989

7:45 A.M.
PHOENIX, ARIZONA

-2-

Name of Claim	Recorded		Location Notice is Posted in			BLM Serial Number
	Book	Page	Section	Township	Range	
Ace No. 60	324	354	Sec. 1,	T.6S.,	R.26E.	101294
Amended	394	988				
Ace No. 60-A —	410	421	Sec. 1,	T.6S.,	R.26E.	
Ace No. 61 .	324	358	Sec. 1,	T.6S.,	R.26E.	101295
Amended	394	990	Sec. 1,	T.6S.,	R.26E.	101295
Ace No. 61-A —	410	423	Sec. 1,	T.6S.,	R.26E.	
Ace No. 62	324	358	Sec. 1,	T.6S.,	R.26E.	101296 .
Amended	394	992				
Ace No. 62-A —	410	425	Sec. 12,	T.6S.,	R.26E.	
A-1	41	242	Sec. 12,	T.6S.,	R.26E.	67596
Amended	83	132				
A-1A —	410	469	Sec. 12,	T.6S.,	R.26E.	
Burgermeister	45	7	Sec. 11,	T.6S.,	R.26E.	67597
Amended	83	135				
Burgermeister-A —	410	475	Sec. 11,	T.6S.,	R.26E.	
Bush No. 15	53	369	Sec. 23,	T.6S.,	R.26E.	67598
Bush No. 16	53	370	Sec. 23,	T.6S.,	R.26E.	67599
Bush No. 17	53	371	Sec. 23,	T.6S.,	R.26E.	67600
Bush No. 18	53	372	Sec. 23,	T.6S.,	R.26E.	67601
Bush No. 19	53	373	Sec. 23,	T.6S.,	R.26E.	67602
Bush No. 20	53	374	Sec. 23,	T.6S.,	R.26E.	67603
Bush No. 21	53	375	Sec. 23,	T.6S.,	R.26E.	67604
Bush No. 22	53	376	Sec. 23,	T.6S.,	R.26E.	67605
Bush No. 23	53	377	Sec. 23,	T.6S.,	R.26E.	67606
Bush No. 24	53	378	Sec. 23,	T.6S.,	R.26E.	67607
Bush No. 25	53	379	Sec. 14,	T.6S.,	R.26E.	67608
Bush No. 26	53	380	Sec. 14,	T.6S.,	R.26E.	67609
Bush No. 27	53	381	Sec. 14,	T.6S.,	R.26E.	67610
Bush No. 28	53	382	Sec. 14,	T.6S.,	R.26E.	67611
Bush No. 29	53	383	Sec. 14,	T.6S.,	R.26E.	67612
Bush No. 30	53	384	Sec. 14,	T.6S.,	R.26E.	67613
Bush No. 31	53	385	Sec. 14,	T.6S.,	R.26E.	67614
Bush No. 32	53	386	Sec. 14,	T.6S.,	R.26E.	67615
Bush No. 33	53	387	Sec. 14,	T.6S.,	R.26E.	67616
Bush No. 34	53	388	Sec. 14,	T.6S.,	R.26E.	67617
Bush No. 35	53	389	Sec. 14,	T.6S.,	R.26E.	67618
Bush No. 36	53	390	Sec. 14,	T.6S.,	R.26E.	67619
Consolidated Metals No. 6	31,Mines	583	Sec. 12,	T.6S.,	R.26E.	67621 .
Consolidated Metals No. 6R	411	241	Sec. 12,	T.6S.,	R.26E.	290504 .
Consolidated Metals No. 7	31,Mines	584	Sec. 12,	T.6S.,	R.26E.	67622 .
Consolidated Metals No. 7R	410	431	Sec. 12,	T.6S.,	R.26E.	289525 <i>Closed</i>
Consolidated Metals No. 7R	411	243	Sec. 12,	T.6S.,	R.26E.	290505 .
Consolidated Metals No. 8	31,Mines	585	Sec. 12,	T.6S.,	R.26E.	67623 .
Consolidated Metals No. 8-A —	410	433	Sec. 12,	T.6S.,	R.26E.	—
Consolidated Metals No. 9	31,Mines	586	Sec. 12,	T.6S.,	R.26E.	67624 .
Consolidated Metals No. 9-A —	410	435	Sec. 12,	T.6S.,	R.26E.	—
Consolidated Metals No. 10	31,Mines	587	Sec. 12,	T.6S.,	R.26E.	67625 .
Consolidated Metals No. 10-A —	410	437	Sec. 12,	T.6S.,	R.26E.	—
Consolidated Metals No. 11 —	31,Mines	588	Sec. 12,	T.6S.,	R.26E.	67626 .
Amended	87	314				

(36)

23

NOV 14 1989

7:45 A.M.
 PHOENIX, ARIZONA

Name of Claim	Recorded		Location Notice is Posted in			BLM Serial Number
	Book	Page	Section	Township	Range	
Consolidated Metals No. 11-A	410	439	Sec. 12,	T.6S.,	R.26E.	
Consolidated Metals No. 12	31,Mines	589	Sec. 12,	T.6S.,	R.26E.	67627
Consolidated Metals No. 12-A -	410	441	Sec. 12,	T.6S.,	R.26E.	
Consolidated Metals No. 15	31,Mines	592	Sec. 12,	T.6S.,	R.26E.	67628
Consolidated Metals No. 15-A -	410	443	Sec. 12,	T.6S.,	R.26E.	
Consolidated Metals No. 16	31,Mines	593	Sec. 12,	T.6S.,	R.26E.	67629
Consolidated Metals No. 16-A -	410	445	Sec. 12,	T.6S.,	R.26E.	
Consolidated Metals No. 17	31,Mines	594	Sec. 12,	T.6S.,	R.26E.	67630
Consolidated Metals No. 17-A -	410	447	Sec. 12,	T.6S.,	R.26E.	
Consolidated Metals No. 18	31,Mines	595	Sec. 12,	T.6S.,	R.26E.	67631
Consolidated Metals No. 18-A -	410	449	Sec. 12,	T.6S.,	R.26E.	
Consolidated Metals No. 20	31,Mines	597	Sec. 12,	T.6S.,	R.26E.	67633
Amended	81	458				
Consolidated Metals No. 21-A -	410	451	Sec. 12,	T.6S.,	R.26E.	
Coors	41	241	Sec. 12,	T.6S.,	R.26E.	67634
Coors-A -	410	471	Sec. 12,	T.6S.,	R.26E.	
Griesdieck	45	5	Sec. 12,	T.6S.,	R.26E.	67637
Griesdieck-A -	410	473	Sec. 12,	T.6S.,	R.26E.	
Ironwood	45	6	Sec. 12,	T.6S.,	R.26E.	67638
Amended	87	303				
Ironwood-A -	410	453	Sec. 12,	T.6S.,	R.26E.	
Ithaca No. 9	Notice not filed before Amendment		Sec. 12,	T.6S.,	R.26E.	67639
Amended	42	130				
Ithaca No. 9-A -	410	455	Sec. 12,	T.6S.,	R.26E.	
Ithaca No. 12	41	237	Sec. 12,	T.6S.,	R.26E.	67640
Amended	42	133				
Ithaca No. 12-A -	410	457	Sec. 12,	T.6S.,	R.26E.	
Ithaca No. 15	41	236	Sec. 12,	T.6S.,	R.26E.	67641
Ithaca No. 15-A -	410	459	Sec. 12,	T.6S.,	R.26E.	
Ithaca No. 20	41	235	Sec. 12,	T.6S.,	R.26E.	67642
Amended	81	474				
Ithaca No. 20-A -	410	461	Sec. 12,	T.6S.,	R.26E.	
Knob Hill No. 20 -	42	63	Sec. 12,	T.6S.,	R.26E.	67643
Knob Hill No. 20R -	411	235	Sec. 12,	T.6S.,	R.26E.	290501
Knob Hill No. 22 -	42	65	Sec. 12,	T.6S.,	R.26E.	67644
Knob Hill No. 22R -	411	237	Sec. 12,	T.6S.,	R.26E.	290502
Lulubelle -	40	266	Sec. 12,	T.6S.,	R.26E.	67652
Lulubelle-R -	411	239	Sec. 12,	T.6S.,	R.26E.	290503
Mesquite	24,Mines	308	Sec. 12,	T.6S.,	R.26E.	67654
Mesquite-A -	410	427	Sec. 12,	T.6S.,	R.26E.	
Pabst -	41	246	Sec. 14,	T.6S.,	R.26E.	67655
Schlitz -	41	246	Sec. 14,	T.6S.,	R.26E.	67656
LS-21 -	410	379	Sec. 12,	T.6S.,	R.26E.	289500
LS-22 -	410	381	Sec. 11,	T.6S.,	R.26E.	289501
LS-23 -	410	383	Sec. 11,	T.6S.,	R.26E.	289502
LS-24 -	410	385	Sec. 11,	T.6S.,	R.26E.	289503
LS-25 -	410	387	Sec. 12,	T.6S.,	R.26E.	289504

25

<u>Name of Claim</u>	<u>Recorded</u>		<u>Location Notice is Posted in</u>			<u>BLM Serial Number</u>
	<u>Book</u>	<u>Page</u>	<u>Section</u>	<u>Township</u>	<u>Range</u>	
LS-26	410	389	Sec. 12,	T.6S.,	R.26E.	289505
LS-29	410	395	Sec. 1,	T.6S.,	R.26E.	289508

RECEIVED
B.L.M. AZ STATE OFFICE

NOV 14 1989


7:45 A.M.
PHOENIX, ARIZONA



**AFFIDAVIT OF LABOR PERFORMED
AND IMPROVEMENTS MADE**

101252
62864
289506
CD
gr

STATE OF ARIZONA)
County of Greenlee) ss:



STATE OF ARIZONA, County of Graham, ss Fee \$ 14.00 No. 4983
I hereby certify that the within instrument was filed and recorded at
request of Phelps Dodge 11-8-89 12:45 PM
In Docket No. 421 Page 58-60 and indexed in Mining
Witness my hand and official seal the day and year aforesaid.
SHIRLEY ANGLE
COUNTY RECORDER *Shirley Angle*

Fred J. Menzer, being first duly sworn, deposes and says that he is a citizen of the United States and more than eighteen (18) years of age, and resides in Morenci, County of Greenlee, State of Arizona, and is personally acquainted with the mining claims situated in the Lone Star Mining District, Graham County, Arizona, the names and books and pages of recording in the office of the County Recorder of Graham County, Arizona, and the Bureau of Land Management serial numbers and the location of the Notices of Location of which are described in Exhibit "A" attached hereto and by this reference incorporated herein.

That between 12 o'clock noon September 1, 1988 and 12 o'clock noon September 1, 1989 at least Two Thousand Six Hundred Dollars (\$2,600.00) worth of work and improvements were done and performed for the benefit of each of the aforementioned claims. Such work and improvements were made by and at the expense of Phelps Dodge Corporation, owners of said claims, whose address is P.O. Box 187, Morenci, Arizona, 85540, for the purpose of complying with the laws of the United States pertaining to assessment or annual work and CBC Drilling Company of Tucson, Arizona was the entity employed by said owner and who labored upon said claims, did said work and improvements, the same being as follows, to wit: Diamond drilling in two exploration holes numbered LS-177 and LS-178, from the surface to a final depth of 2556 feet and 850 feet respectively.

Said labor was performed and improvements made at the expense of Phelps Dodge Corporation for the benefit of each and all of said mining claims comprising said contiguous group as part of a general plan of exploration, improvements and development, and they tend to explore, improve and develop each and all of said mining claims. The amount expended for and the value of said labor and improvements is more than One Hundred Dollars (\$100.00) for each of the mining claims and at least said amount was allocated to each of

RECEIVED
B.L.M. AZ STATE OFFICE

DOCKET 421 PAGE 358

NOV 14 1989


7:45 A.M.
PHOENIX, ARIZONA

the mining claims. Said expenditure was made in good faith for the purpose of exploring, improving and developing said contiguous groups of mining claims, and was intended as annual labor and improvements for each and all of the above-described unpatented mining claims for the assessment year ending at 12 o'clock Meridian, September 1, 1989.

F. J. Menzer
For Phelps Dodge Corporation

STATE OF ARIZONA)
) ss:
County of Greenlee)

Subscribed and sworn to before me this 8th day of November, 1989, by Fred J. Menzer.



Linda M. Stacy
Notary Public

My Commission Expires:
My Commission Expires March 16, 1993

RECEIVED
B.L.M. AZ STATE OFFICE
NOV 14 1989
7:45 A.M.
PHOENIX, ARIZONA

EXHIBIT "A"

<u>Name of Claim</u>	<u>Recorded</u>		<u>Location Notice is Posted in</u>			<u>BLM Serial Number</u>
	<u>Book</u>	<u>Page</u>	<u>Section</u>	<u>Township</u>	<u>Range</u>	
Ace No. 18	324	270	Sec. 18,	T.6S.,	R.27E.	101252 ✓
Ace No. 18-A -	410	355	Sec. 18,	T.6S.,	R.27E.	
Beta No. 81 -	46	338	Sec. 18,	T.6S.,	R.27E.	67864 ✓
Beta No. 81R -	410	357	Sec. 18,	T.6S.,	R.27E.	289517 ✓
Beta No. 83	46	340	Sec. 18,	T.6S.,	R.27E.	67866 ✓
Beta No. 83A -	410	359	Sec. 18,	T.6S.,	R.27E.	
Beta No. 84	46	341	Sec. 18,	T.6S.,	R.27E.	67867 ✓
Beta No. 84A -	410	361	Sec. 18,	T.6S.,	R.27E.	
Beta No. 85 -	46	342	Sec. 18,	T.6S.,	R.27E.	67868 ✓
Amended	83	138				
Beta No. 85R -	410	363	Sec. 18,	T.6S.,	R.27E.	289518 ✓
Beta No. 86	46	343	Sec. 18,	T.6S.,	R.27E.	67869 ✓
Amended	83	139				
Beta No. 86A -	410	365	Sec. 18,	T.6S.,	R.27E.	
Beta No. 87 -	51	474	Sec. 18,	T.6S.,	R.27E.	67870 ✓
Beta No. 87R -	410	367	Sec. 18,	T.6S.,	R.27E.	289519 ✓
Beta No. 88	51	475	Sec. 18,	T.6S.,	R.27E.	67871 ✓
Amended	81	460				
Beta No. 88A -	410	369	Sec. 18,	T.6S.,	R.27E.	
Beta No. 89 -	46	346	Sec. 18,	T.6S.,	R.27E.	67872 ✓
Beta No. 89R -	410	371	Sec. 18,	T.6S.,	R.27E.	289520 ✓
Beta No. 90 -	46	347	Sec. 18,	T.6S.,	R.27E.	67873 ✓
Beta No. 90R -	410	373	Sec. 18,	T.6S.,	R.27E.	289521 ✓
Beta No. 92 -	46	349	Sec. 18,	T.6S.,	R.27E.	67874 ✓
Beta No. 92R -	410	375	Sec. 18,	T.6S.,	R.27E.	289522 ✓
Beta No. 93 -	51	476	Sec. 18,	T.6S.,	R.27E.	67875 ✓
Beta No. 94	51	477	Sec. 18,	T.6S.,	R.27E.	67876 ✓
Amended	81	461				
Beta No. 94A -	410	377	Sec. 18,	T.6S.,	R.27E.	
Gamma No. 83 -	51	458	Sec. 18,	T.6S.,	R.27E.	67888 ✓
Gamma No. 83R -	410	347	Sec. 18,	T.6S.,	R.27E.	289512 ✓
Gamma No. 85 -	51	460	Sec. 18,	T.6S.,	R.27E.	67889 ✓
Gamma No. 85R -	410	349	Sec. 18,	T.6S.,	R.27E.	289513 ✓
Gamma No. 87 -	51	461	Sec. 7,	T.6S.,	R.27E.	67890 ✓
Gamma No. 87R -	410	349	Sec. 7,	T.6S.,	R.27E.	289514 ✓
Gamma No. 89 -	51	462	Sec. 7,	T.6S.,	R.27E.	67891 ✓
Gamma No. 89R -	410	351	Sec. 7,	T.6S.,	R.27E.	289515 ✓
Gamma No. 91 -	51	463	Sec. 7,	T.6S.,	R.27E.	67892 ✓
Amended	81	464				
Gamma No. 91R -	410	353	Sec. 7,	T.6S.,	R.27E.	289516 ✓
Jinks No. 22	50	143	Sec. 18,	T.6S.,	R.27E.	67897 ✓
Amended	81	466				
Jinks No. 22A -	410	341				
Jinks No. 23	50	144	Sec. 18,	T.6S.,	R.27E.	67898 ✓
Amended	81	467				
Jinks No. 23A -	410	343	Sec. 7,	T.6S.,	R.27E.	
Juanita	40	344	Sec. 7,	T.6S.,	R.27E.	67903 ✓
Juanita A -	410	333	Sec. 7,	T.6S.,	R.27E.	
Round Ridge No. 1 -	40	382	Sec. 18,	T.6S.,	R.27E.	67904 ✓
Round Ridge No. 1R -	410	335	Sec. 18,	T.6S.,	R.27E.	289509 ✓
Round Ridge No. 2 -	40	383	Sec. 18,	T.6S.,	R.27E.	67905 ✓
Round Ridge No. 2R -	410	337	Sec. 18,	T.6S.,	R.27E.	289510 ✓
Round Ridge No. 3 -	40	384	Sec. 18,	T.6S.,	R.27E.	67906 ✓
Round Ridge No. 3R -	410	339	Sec. 18,	T.6S.,	R.27E.	289511 ✓
LS-27 -	410	391	Sec. 7,	T.6S.,	R.27E.	289506 ✓
LS-28 -	410	393	Sec. 18,	T.6S.,	R.27E.	289507 ✓

289517

RECEIVED
B.L.M. AZ STATE OFFICE

NOV 14 1989

7:45 A.M.
PHOENIX, ARIZONA

(72)

(40)

NOTICE!!

These documents have been scanned!


Do not place un-scanned documents beneath this notice!

Do not remove this notice from this file!

GPO Jacket No. 560-102
Print Order 61540
Rise Business Services, LLC
Job=AZ15 8/2/2019



Box Number= AZ15199



Claim Begin-End: AMC289500-AMC289528

5 Miscellaneous



AZ15199-5

AMC288506-AMC289500

**NO
DOCUMENTS
FOUND**

**NO DOCUMENTS FOUND
NO DOCUMENTS FOUND**

NOTICE!!

These documents have been scanned!

Do not place un-scanned documents beneath this notice!

Do not remove this notice from this file!

GPO Jacket No. 560-102
Print Order 61540
Rise Business Services, LLC
Job=AZ15 8/2/2019




Box Number= AZ15199



Claim Begin-End: AMC289500-AMC289528

6 Location Notices-Amendments and Supporting Documents

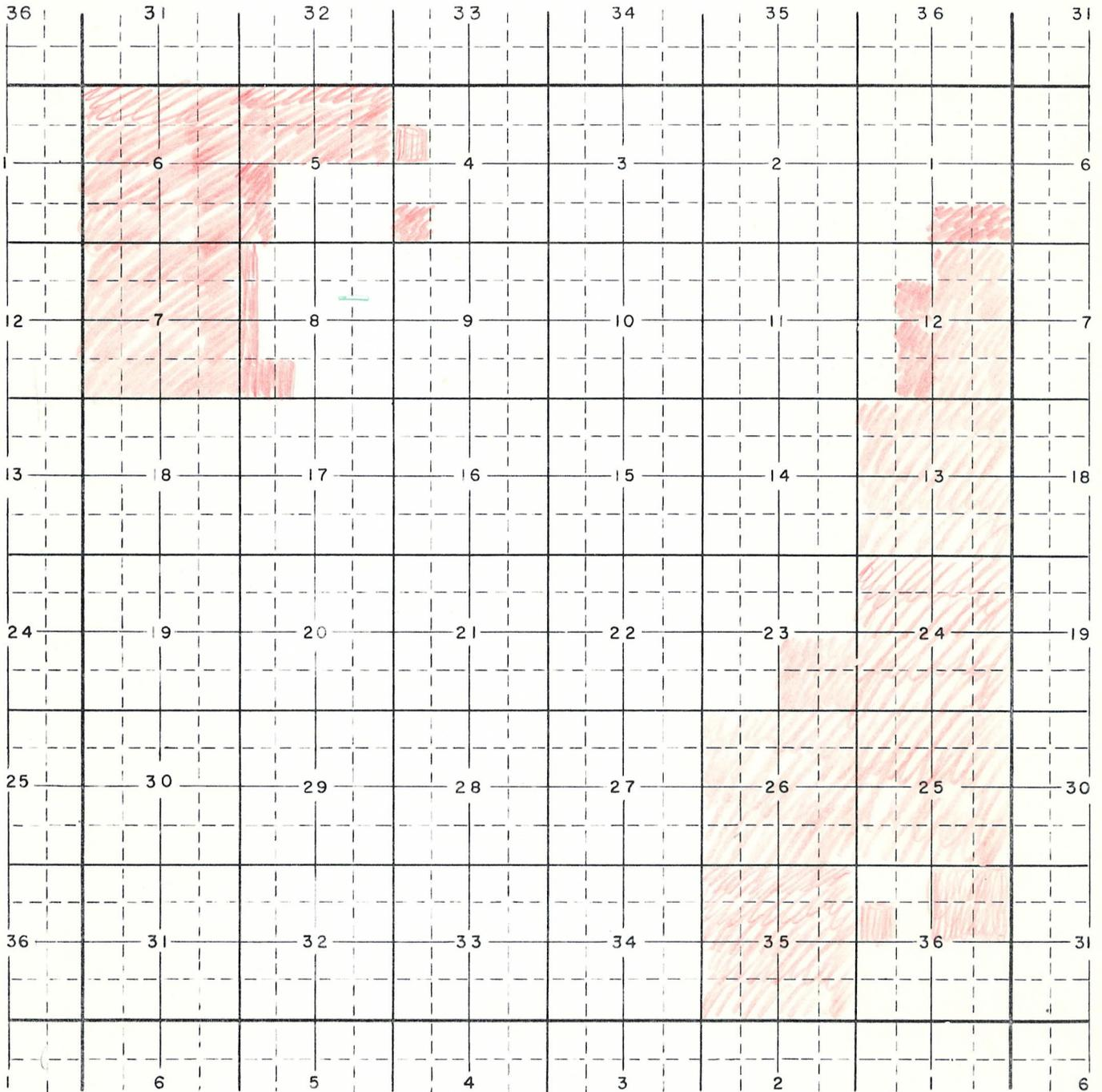


AZ15199-5

AMC288506-AMC289500

BUREAU OF LAND MANAGEMENT

TOWNSHIP 6S, RANGE 26E, 38R MER.
STATE AZ



CA 450

289505, 4, 7, 8, 9, 10, 11, 12, 13, 14, 15
16, 17, 18, 19, 20, 21, 22, 23

289524 - 28

Fee

7S-26E

See 12

EY2

8044

6S-26E
S1/2SE-1
NE-12

6S-27E

SE-7

~~NE~~-18

NY2

SE-18

UNITED STATES
DEPARTMENT OF THE INTERIOR
BUREAU OF LAND MANAGEMENT

TOWNSHIP 6S, RANGE 27E, 38N MER.
STATE AZ

36	31	32	33	34	35	36	31
6	5	4	3	2	1	6	6
12	7	8	9	10	11	12	7
18	13	14	15	16	17	18	13
24	19	20	21	22	23	24	19
30	25	26	27	28	29	30	25
36	31	32	33	34	35	36	31
6	5	4	3	2	1	6	6

CL A450



Morenci Branch, Morenci, Arizona 85540 • (602) 865-4521

October 11, 1988

Amc 289500

State Director
Bureau of Land Management
Arizona State Office
P. O. Box 16563
Phoenix, AZ 85011

Dear Director:

RE: Juanita A, Round Ridge 1R Round Ridge 3R inclusive; Jinks 22A, Jinks 23A, Gamma 83R, Gamma 85R, Gamma 87R, Gamma 89R, Gamma 91R, Ace 18A, Beta 81R, Beta 83A, Beta 84A, Beta 85R, Beta 86A, Beta 87R, Beta 88A, Beta 89R, Beth 90R, Beta 92R, Beta 94R, LS-21 - LS-29 inclusive; Ace 48A - Ace 62A inclusive; Mesquite A, Consolidated Metals No. 6R - Consolidated Metals No. 12A inclusive; Consolidated Metals No. 15A - Consolidated Metals No. 18A inclusive; Consolidated Metals No. 20, Ironwood A, Ithica No. 20A, Ithica No. 9A, Ithica No. 12A, Ithica No. 15A, Knob Hill No. 20R, Knob Hill No. 22R, Lulu Belle R, A-1A, Coors A, Griesdieck A, Burgermeister A

Enclosed for filing with your office on behalf of Phelps Dodge Corporation are copies of the official record of Notices of Location, Notices of Relocation; and Amended Lode Claims indicated in the above caption. Please stamp with your office's date time stamp and return to me copies of each Notice of Location, Relocation and Amended Lode Claims.

Find our check in the amount of \$181.00 which will cover the filing fee and copies of all of the enclosed.

Sincerely,

D. K. Biles

D. K. Biles
Property Administrator

DKB:mgb (4)
Enclosures (72)
xc: J. L. Madson (w/o encs.)
E. M. Schern "
F. J. Menzer "
K. C. Bennett "
M. R. Pawlowski "

RECEIVED
B.L.M. AZ STATE OFFICE
OCT 13 1988
7:45 A.M.
PHOENIX, ARIZONA

ARIZONA
NOTICE OF LOCATION
(Lode Claim)

A MC 289500

Notice is hereby given that Phelps Dodge Corporation, whose mailing address in P. O. Box 187, Morenci, AZ 85540, by its undersigned agent, makes this location of the LS-21 lode mining claim in the Lone Star Mining District, County of Graham, State of Arizona.

The general course of the claim is from East to West, and said claim is located within the SW Quarter of Section 12 and the SE Quarter of Section 11, and the NE Quarter of Section 14, Township 6 South, Range 26 East, Gila and Salt River Meridian, Arizona.

This Notice is posted upon a location monument on the centerline of the claim, said monument being located approximately 61.55 feet South and 220.64 feet West from the NE corner of Section 14, Township 6 South, Range 26 East, G&SRM, Arizona. This claim is 1500 feet in length, running 1495 feet in a easterly direction and 5 feet in a westerly direction from said location monument and 600 feet in width (300 feet on either side of the centerline of the claim), forming a claim in the shape of a parallelogram.

Starting at the location monument, thence S89°15'00"W 5.00 feet to the West center end of the claim, thence N 0°30'00"E 300.00 feet to the NW corner, thence N89°15'00"E 1475.00 feet, to the NE corner, thence S 0°30'00"W 300.00 feet to the East center end, thence S 0°30'00"W 300.00 feet to to the SE corner, thence S89°15'00"W 1475.00 feet to the SW corner, thence N 0°30'00"E 300.00 feet to the West center end.

The location monument is in Section 14, Township 6 South, Range 26 East, G&SRM, Graham County, Arizona.

The undersigned claims the ground as depicted on the attached map or sketch.

This claim has been monumented in accordance with State and Federal law.

Located, dated and posed on the ground this 9th day of August, 1988. Time: 2:29 PM.

PHELPS DODGE CORPORATION

By Ray E. Therman
Agent
Sandra B. Hulme
Witness

DOC. NO. 410 PAGE 379



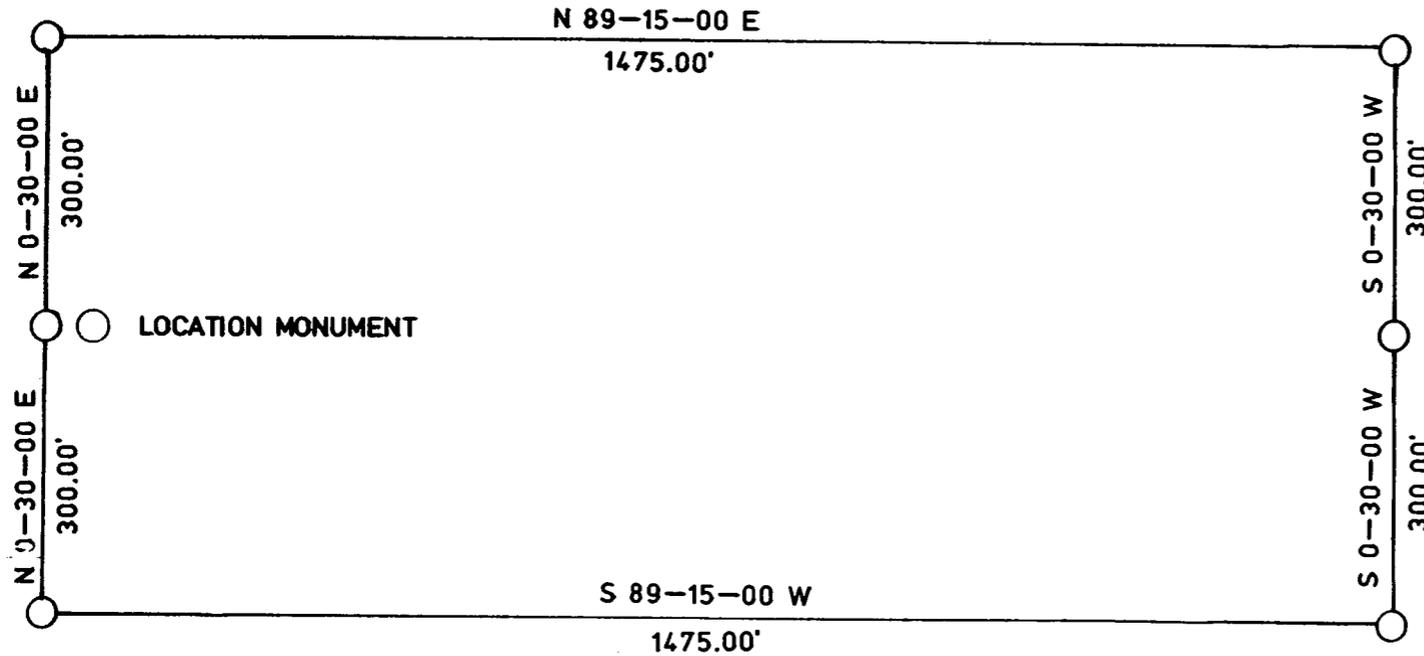
STATE OF ARIZONA, County of Graham, ss Fee \$ 9.00 No. 4111
I hereby certify that the within instrument was filed and recorded at
request of Phelps Dodge 10-11-88 11:15 AM
In Doc. No. 410 Page 379-80
Witness my hand and official seal the day of October in Mining
County of Graham
SHIRLEY JANGLE
COUNTY RECORDER BY Shirley Jangle Deputy

RECEIVED
B.L.M. AZ STATE OFFICE

OCT 13 1988
7:45 A.M.
PHOENIX, ARIZONA

A MC 289500

N



410 PAGE 380

LOCATION MONUMENT LOCATED APPROXIMATLY 61.55 FEET SOUTH AND 220.64 FEET WEST FROM THE NE CORNER OF SEC.14, T 6 S, R 26 E, G&SRM, GRAHAM COUNTY, ARIZONA.

THE LOCATION MONUMENT, CENTER END MONUMENTS AND CORNER MONUMENTS ARE MARKED 2"X2"X5' WOODEN POSTS.

TITLE	LS-21
	LODE CLAIM
	NOTICE OF LOCATION



Drawn by:
Scale: NONE Date:
No.

RECEIVED
B.L.M. AZ STATE OFFICE

OCT 13 1988

7:45 A.M.
PHOENIX, ARIZONA

ARIZONA
NOTICE OF LOCATION
(Lode Claim)

Notice is hereby given that Phelps Dodge Corporation, whose mailing address in P. O. Box 187, Morenci, AZ 85540, by its undersigned agent, makes this location of the LS-22 lode mining claim in the Lone Star Mining District, County of Graham, State of Arizona.

The general course of the claim is from North to South, and said claim is located within the NW & SW Quarter's of Section 12, & the NE & SE Quarter's of Section 11, Township 6 South, Range 26 East, Gila and Salt River Meridian, Arizona.

This Notice is posted upon a location monument on the centerline of the claim, said monument being located approximately 616.16 feet North and 79.68 feet West from the E 1/4 corner of Section 11, Township 6 South, Range 26 East, G&SRM, Arizona. This claim is 1500 feet in length, running 1495 feet in a southerly direction and 5 feet in a northerly direction from said location monument and 600 feet in width (300 feet on either side of the centerline of the claim), forming a claim in the shape of a parallelogram.

Starting at the location monument, thence N 3°04'00"E 5.00 feet to the North center end of the claim, thence S87°50'00"E 300.00 feet to the NE corner, thence S 3°04'00"W 1474.63 feet to the SE corner, thence N87°50'00"W 300.00 feet to the South center end, thence N87°50'00"W 300.00 feet to to the SW corner, thence N3°04'00"W 1474.63 feet to the NW corner, thence S87°50'00"E 300.00 feet to the North center end.

The location monument is in Section 11, Township 6 South, Range 26 East, G&SRM, Graham County, Arizona.

The undersigned claims the ground as depicted on the attached map or sketch.

This claim has been monumented in accordance with State and Federal law.

Located, dated and posed on the ground this 10th day of August, 1988. Time: 7:51AM.

PHELPS DODGE CORPORATION

By Ray E. Thesier
Agent

Sandra B. Salva
Witness

A MC 289501

BOOK 410 PAGE 381

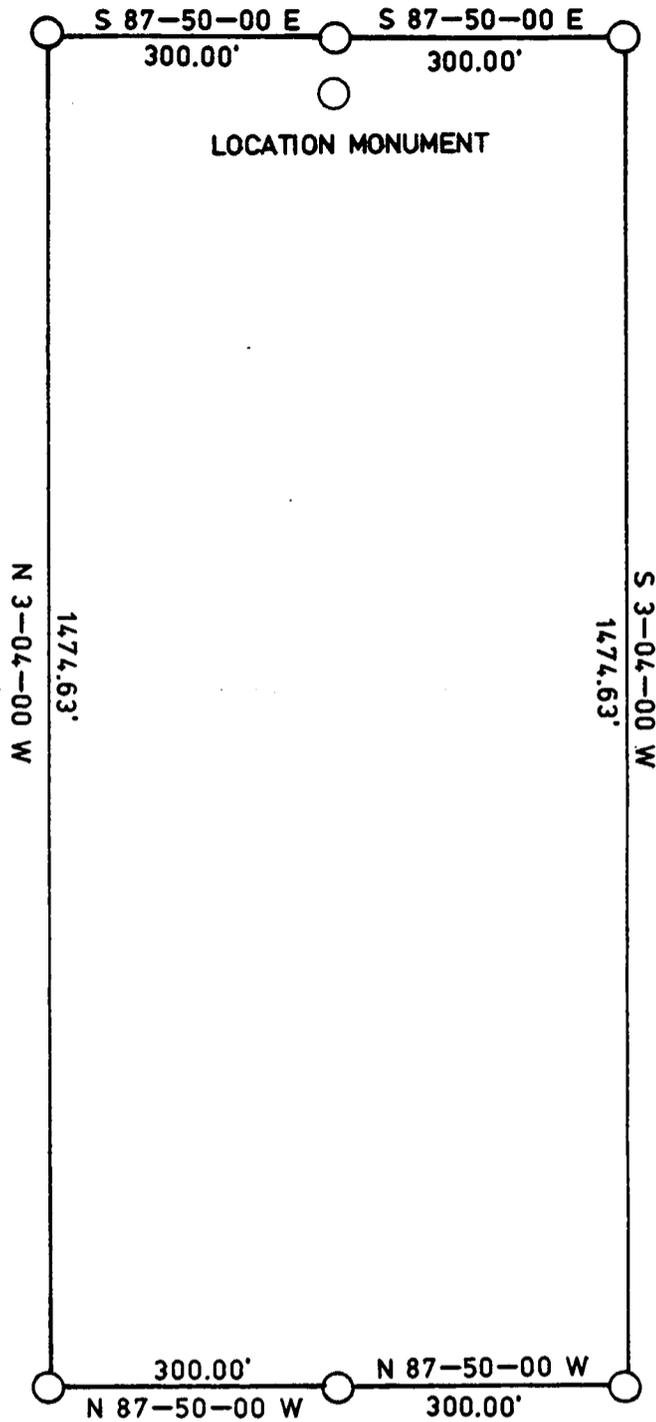
STATE OF ARIZONA, County of Graham, ss Fee \$ 9.00 No. 4112
I hereby certify that the foregoing instrument was filed and recorded at request of Phelps Dodge 10-11-88 11:15 AM
In Docket No. 410 381-2 and indexed in Mining
Witness my hand and official seal this 10th day of August, 1988.
SHIRLEY ANGLE
COUNTY RECORDER BY Shirley Angle Deputy



RECEIVED
B.L.M. AZ STATE OFFICE

OCT 13 1988

7:45 A.M.
PHOENIX, ARIZONA



A MC 289501

LOCATION MONUMENT LOCATED APPROXIMATELY 616.16' FEET NORTH AND 79.68 FEET WEST FROM THE E 1/4 CORNER OF SEC. 11, T 6 S, R 26 E, G&SRM, GRAHAM COUNTY, ARIZONA.

THE LOCATION MONUMENT, CENTER END MONUMENTS AND CORNER MONUMENTS ARE MARKED 2"X2"X5' WOODEN POSTS.

TITLE <u>LS-22</u> <u>LODE CLAIM</u> <u>NOTICE OF LOCATION</u>	PHELPS DODGE CORPORATION ENGINEERING AND GEOLOGICAL SERVICES MORENCI BRANCH Date _____	Drawn by
		Scale NONE
		No.

RECEIVED
B.L.M. AZ STATE OFFICE

OCT 13 1988

7:45 A.M.
PHOENIX, ARIZONA

ARIZONA
NOTICE OF LOCATION
(Lode Claim)

Notice is hereby given that Phelps Dodge Corporation, whose mailing address in P. O. Box 187, Morenci, AZ 85540, by its undersigned agent, makes this location of the LS-23 lode mining claim in the Lone Star Mining District, County of Graham, State of Arizona.

The general course of the claim is from East to West, and said claim is located within the SW Quarter of Section 1, and the NW Quarter of Section 12, Township 6 South, Range 26 East, Gila and Salt River Meridian, Arizona.

This Notice is posted upon a location monument on the centerline of the claim, said monument being located approximately 11.18 feet South and 676.38 feet West from the S 1/4 corner of Section 1, Township 6 South, Range 26 East, G&SRM, Arizona. This claim is 1500 feet in length, running 1495 feet in a westerly direction and 5 feet in a easterly direction from said location monument and 600 feet in width (300 feet on either side of the centerline of the claim), forming a claim in the shape of a parallelogram.

Starting at the location monument, thence S87°50'00"E 5.00 feet to the East center end of the claim, thence S 0°06'00"W 300.00 feet to the SE corner, thence N87°50'00"W 1482.92 feet, to the SW corner, thence N 0°06'00"E 300.00 feet to the West center end, thence N 0°06'00"E 299.80 feet to to the NW corner, thence S87°50'00"E 1482.92 feet to the NE corner, thence S 0°06'00"W 299.80 feet to the East center end.

The location monument is in Section 1, Township 6 South, Range 26 East, G&SRM, Graham County, Arizona.

The undersigned claims the ground as depicted on the attached map or sketch.

This claim has been monumented in accordance with State and Federal law.

Located, dated and posed on the ground this 10TH day of August, 1988. Time: 12:41 PM.

PHELPS DODGE CORPORATION

By Ray E. Hussis
Agent

Gordon B. Holmes
Witness

BOOK 410 PAGE 383



STATE OF ARIZONA, County of Graham, ss Fee \$ 9.00 No. 4113
I hereby certify that the above described claim was located, recorded, at
Phelps Dodge 10-11-88 11:15 AM
In Book No. 410 Page 383-4 entered in Mining
Witness my hand and official seal the 11th day of August, 1988.
SHIRLEY ANGLE
COUNTY RECORDER BY Shirley Angle Deputy

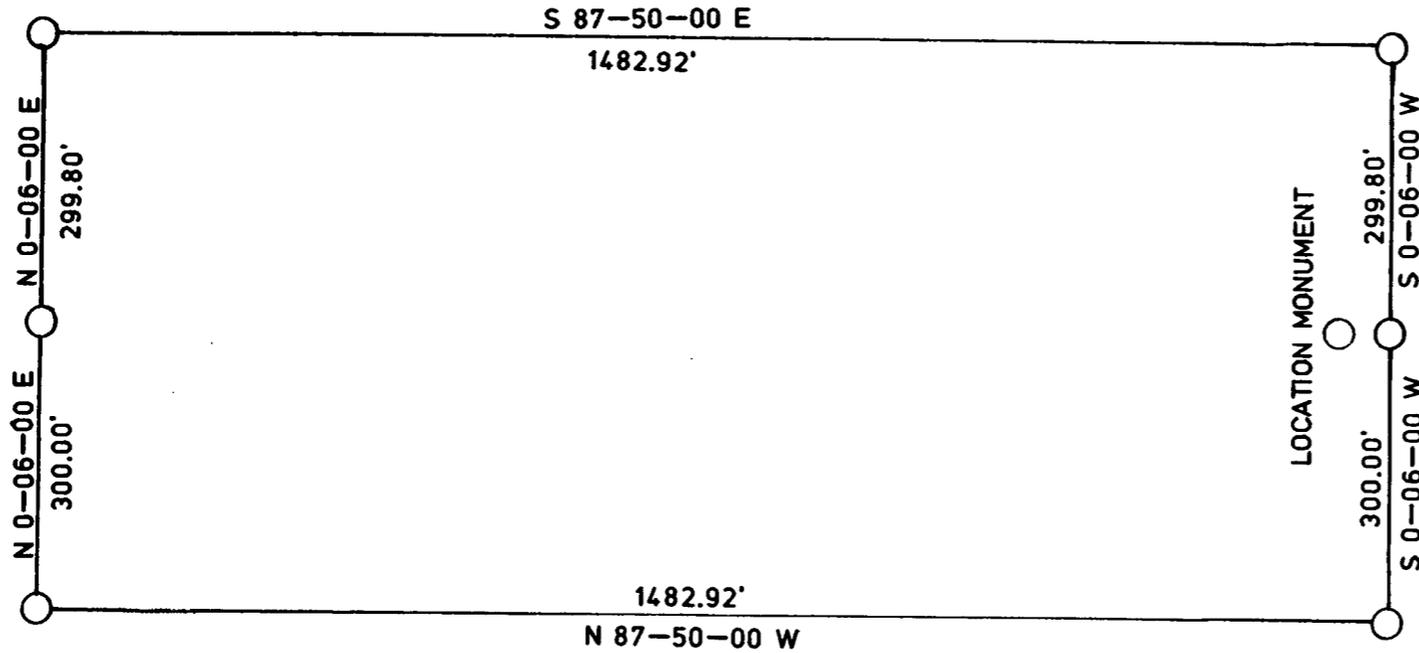
RECEIVED
B.L.M. AZ STATE OFFICE

OCT 13 1988

7:45 A.M.
PHOENIX, ARIZONA

A MC 289502

A MC 289502



410
 No. 354

LOCATION MONUMENT LOCATED APPROXIMATELY 11.18 FEET SOUTH AND 676.38 FEET WEST FROM THE S 1/4 CORNER OF SEC. 1, T 6 S, R 26 E, G&SRM, GRAHAM COUNTY, ARIZONA.

THE LOCATION MONUMENT, CENTER END MONUMENTS AND CORNER MONUMENTS ARE MARKED 2"X2"X5' WOODEN POSTS.

RECEIVED
 B.L.M. AZ STATE OFFICE

OCT 13 1988

7:45 A.M.
 PHOENIX, ARIZONA

TITLE LS-23
LODE CLAIM
NOTICE OF LOCATION



Drawn by:

Scale: NONE Date:

No.

ARIZONA
NOTICE OF LOCATION
(Lode Claim)

Notice is hereby given that Phelps Dodge Corporation, whose mailing address in P. O. Box 187, Morenci, AZ 85540, by its undersigned agent, makes this location of the LS-24 lode mining claim in the Lone Star Mining District, County of Graham, State of Arizona.

The general course of the claim is from North to South, and said claim is located within the NW Quarter of Section 12, & the NE Quarter of Section 11, Township 6 South, Range 26 East, Gila and Salt River Meridian, Arizona.

This Notice is posted upon a location monument on the centerline of the claim, said monument being located approximately 2102.00 feet North and 189.52 feet East from the W 1/4 corner of Section 12, Township 6 South, Range 26 East, G&SRM, Arizona. This claim is 1500 feet in length, running 1495 feet in a southerly direction and 5 feet in a northerly direction from said location monument and 600 feet in width (300 feet on either side of the centerline of the claim), forming a claim in the shape of a parallelogram.

Starting at the location monument, thence N 1°11'04"W 5.00 feet to the North center end of the claim, thence S87°50'00"E 300.00 feet to the NE corner, thence S 1°11'04"E 1497.51 feet, to the SE corner, thence N87°50'00"W 300.00 feet to the South center end, thence N87°50'00"W 300.00 feet to to the SW corner, thence N1°11'04"W 1497.51 feet to the NW corner, thence S87°50'00"E 300.00 feet to the North center end.

The location monument is in Section 12, Township 6 South, Range 26 East, G&SRM, Graham County, Arizona.

The undersigned claims the ground as depicted on the attached map or sketch.

This claim has been monumented in accordance with State and Federal law.

Located, dated and posed on the ground this 10th day of August, 1988. Time: 1:08 PM.

PHELPS DODGE CORPORATION

By Ray E. Theisen
Agent

Gordon B. Adams
Witness

A MC 289503

BOOK 410 PAGE 235



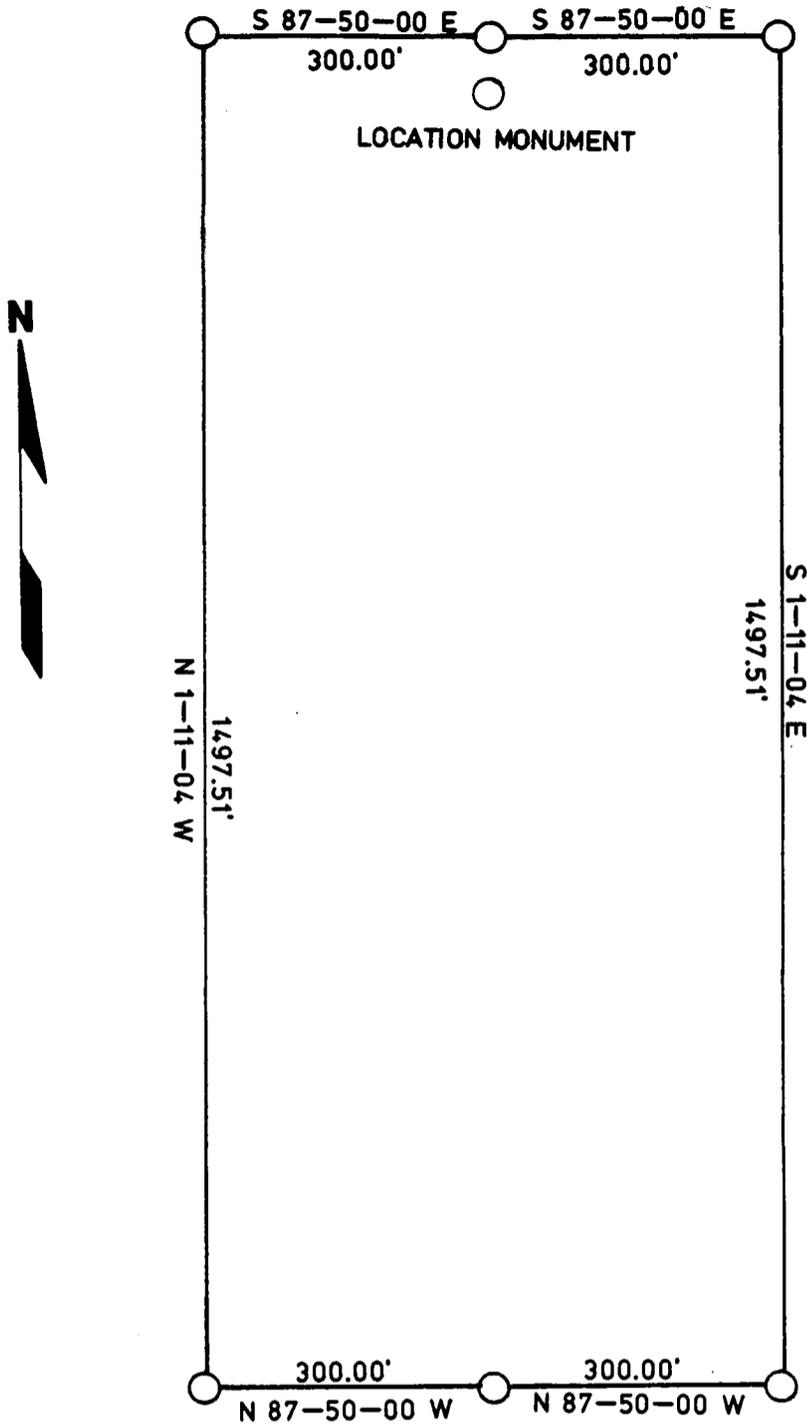
STATE OF ARIZONA, County of Graham, ss Fee \$ 9.00 No. 4114
I hereby certify that this notice was filed and recorded at
request of Phelps Dodge 10-11-88 11:15 AM
in Docket No. 410 p. 385-6 and indexed in Mining
Witness my hand and official seal of office this 10th day of August, 1988.
SHIRLEY ANGLE
COUNTY RECORDER BY Shirley Angle Deputy

RECEIVED
B.L.M. AZ STATE OFFICE

OCT 13 1988

7:45 A.M.
PHOENIX, ARIZONA

A MC 289503



LOCATION MONUMENT LOCATED APPROXIMATELY 2102.00 FEET NORTH AND 189.52 FEET EAST FROM THE W 1/4 CORNER OF SEC. 12, T 6 S, R 26 E, G&SRM, GRAHAM COUNTY, ARIZONA.

THE LOCATION MONUMENT, CENTER END MONUMENTS AND CORNER MONUMENTS ARE MARKED 2"X2"X5' WOODEN POSTS.

TITLE <u>LS-24</u> <u>LODE CLAIM</u> <u>NOTICE OF LOCATION</u>	PHELPS DODGE CORPORATION ENGINEERING AND GEOLOGICAL SERVICES MORENCI BRANCH Date _____	Drawn by
		Scale NONE
		No.

RECEIVED
B.L.M. AZ STATE OFFICE

OCT 13 1988

7:45 A.M.
PHOENIX, ARIZONA

ARIZONA
NOTICE OF LOCATION
(Lode Claim)

Notice is hereby given that Phelps Dodge Corporation, whose mailing address in P. O. Box 187, Morenci, AZ 85540, by its undersigned agent, makes this location of the LS-25 lode mining claim in the Lone Star Mining District, County of Graham, State of Arizona.

The general course of the claim is from North to South, and said claim is located within the NW Quarter of Section 12, the SW Quarter of Section 1, the SE Quarter of Section 2, & the NE Quarter of Section 11, Township 6 South, Range 26 East, Gila and Salt River Meridian, Arizona.

This Notice is posted upon a location monument on the centerline of the claim, said monument being located approximately 2112.00 feet North and 189.42 feet East from the W 1/4 corner of Section 12, Township 6 South, Range 26 East, G&SRM, Arizona. This claim is 900 feet in length, running 895 feet in a northerly direction and 5 feet in a southerly direction from said location monument and 600 feet in width (300 feet on either side of the centerline of the claim), forming a claim in the shape of a parallelogram.

Starting at the location monument, thence S 0°06'00"W 5.00 feet to the South center end of the claim, thence N87°50'00"W 300.00 feet to the SW corner, thence N 0°06'00"E 899.60 feet, to the NW corner, thence S87°50'00"E 300.00 feet to the North center end, thence S87°50'00"E 300.00 feet to to the NE corner, thence S0°06'00"W 899.60 feet to the SE corner, thence N87°50'00"W 300.00 feet to the South center end.

The location monument is in Section 12, Township 6 South, Range 26 East, G&SRM, Graham County, Arizona.

The undersigned claims the ground as depicted on the attached map or sketch.

This claim has been monumented in accordance with State and Federal law.

Located, dated and posed on the ground this 10th day of August, 1988. Time: 1:12 PM.

PHELPS DODGE CORPORATION

By Ray E. Thessen
Agent

Boston B. Adams
Witness



410 PAGE 387

STATE OF ARIZONA, County of Graham, ss Fee \$ 9.00 No. 4115
I hereby certify that the within instrument was filed and recorded at request of Phelps Dodge 10-11-88 11:15 AM
in Book No. 410 Page 387-8 and indexed in Mining
Witness my hand and official seal of the County of Graham, Arizona, this 11th day of October, 1988.
SHIRLEY ANGLE
COUNTY RECORDER BY Shirley Angle Deputy

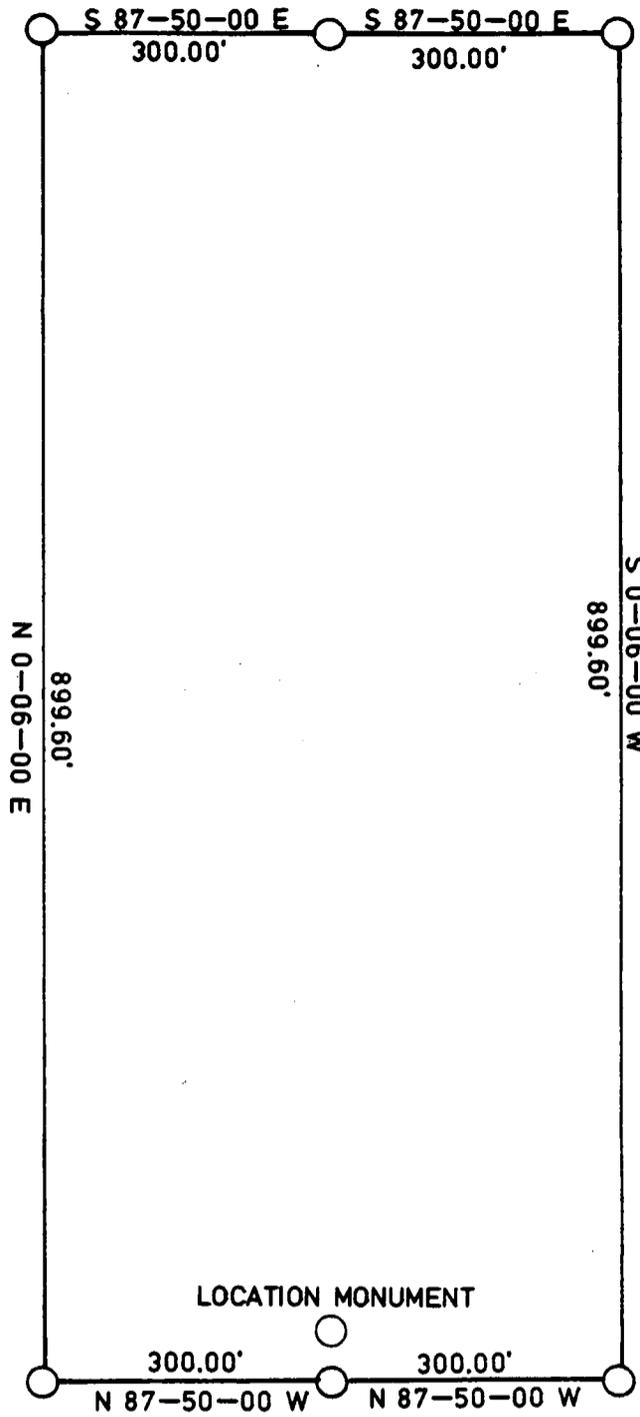
A MC 289504

RECEIVED
B.L.M. AZ STATE OFFICE

OCT 13 1988

7:45 A.M.
PHOENIX, ARIZONA

A M C 289504



LOCATION MONUMENT LOCATED APPROXIMATELY 2112.00 FEET NORTH AND 189.42 FEET EAST FROM THE W 1/4 CORNER OF SEC. 12, T 6 S, R 26 E, G&SRM, GRAHAM COUNTY, ARIZONA.

THE LOCATION MONUMENT, CENTER END MONUMENTS AND CORNER MONUMENTS ARE MARKED 2"X2"X5' WOODEN POSTS.

TITLE LS-25
LODE CLAIM
NOTICE OF LOCATION

PHELPS DODGE CORPORATION
ENGINEERING AND GEOLOGICAL
SERVICES
 MORENCI BRANCH Date _____

Drawn by _____
 Scale NONE
 No. _____

RECEIVED
 B.L.M. AZ STATE OFFICE

OCT 13 1988

7:45 A.M.
 PHOENIX, ARIZONA

ARIZONA
NOTICE OF LOCATION
(Lode Claim)

Notice is hereby given that Phelps Dodge Corporation, whose mailing address in P. O. Box 187, Morenci, AZ 85540, by its undersigned agent, makes this location of the LS-26 lode mining claim in the Lone Star Mining District, County of Graham, State of Arizona.

The general course of the claim is from North to South, and said claim is located within the NE Quarter of Section 12, Township 6 South, Range 26 East, Gila and Salt River Meridian, Arizona.

This Notice is posted upon a location monument on the centerline of the claim, said monument being located approximately 655.07 feet North and 323.73 feet West from the E 1/4 corner of Section 12, Township 6 South, Range 26 East, G&SRM, Arizona. This claim is 1200 feet in length, running 1195 feet in a northerly direction and 5 feet in a southerly direction from said location monument and 400 feet in width (200 feet on either side of the centerline of the claim), forming a claim in the shape of a parallelogram.

Starting at the location monument, thence S 4°15'00"W 5.00 feet to the South center end of the claim, thence S88°01'30"W 200.00 feet to the SW corner, thence N 4°15'00"E 1200.00 feet, to the NW corner, thence N88°01'30"E 200.00 feet to the North center end, thence N88°01'30"E 200.00 feet to to the NE corner, thence S04°15'00"W 1200.00 feet to the SE corner, thence S88°01'30"W 200.00 feet to the South center end.

The location monument is in Section 12, Township 6 South, Range 26 East, G&SRM, Graham County, Arizona.

The undersigned claims the ground as depicted on the attached map or sketch.

This claim has been monumented in accordance with State and Federal law.

Located, dated and posed on the ground this 9th day of August, 1988. Time: 10:38 AM.

PHELPS DODGE CORPORATION

By Ray E. Thurman
Agent

Robert B. Helmer
Witness



BOOK 410 PAGE 389

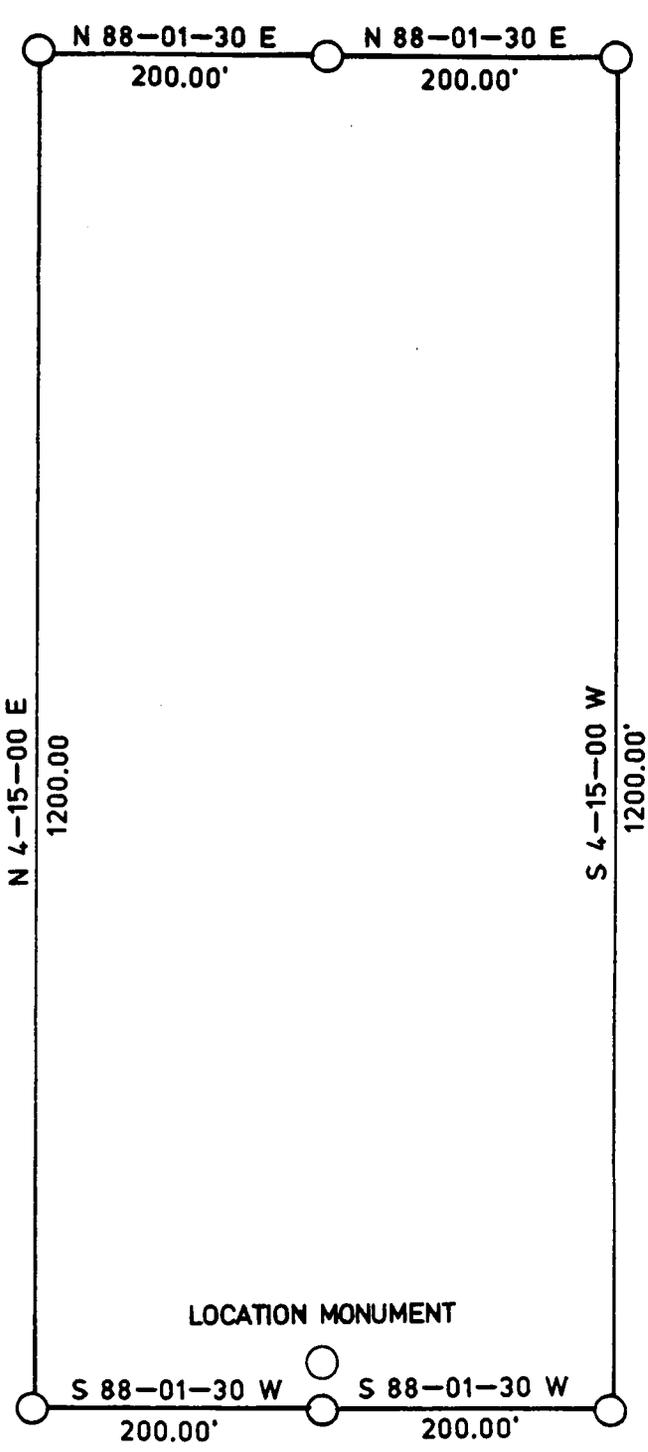
RECEIVED
B.L.M. AZ STATE OFFICE

OCT 13 1988

7:45 A.M.
PHOENIX, ARIZONA

STATE OF ARIZONA, County of Graham, ss Fee \$ 9.00 No. 4116
I hereby certify that the within instrument was filed and recorded at
request of Phelps Dodge 10-11-88 11:15 AM
In Docket No. 410 Page 389-90 and indexed in Mining
Witness my hand and official seal of the County and State aforesaid.
SHIRLEY ANGLE
COUNTY RECORDER BY Shirley Angle Deputy

A MC 289505



A MC 289505

LOCATION MONUMENT LOCATED APPROXIMATELY 655.07 FEET NORTH AND 323.73 FEET WEST FROM THE E 1/4 CORNER OF SEC. 12, T 6 S, R 26 E, G&SRM, GRAHAM COUNTY, ARIZONA.

THE LOCATION MONUMENT, CENTER END MONUMENTS AND CORNER MONUMENTS ARE MARKED 2"X2"X5' WOODEN POSTS.

TITLE <u>LS-26</u> <u>LODE CLAIM</u> <u>NOTICE OF LOCATION</u>	PHELPS DODGE CORPORATION ENGINEERING AND GEOLOGICAL SERVICES MORENCI BRANCH Date _____	Drawn by _____
		Scale NONE
		No. _____

RECEIVED
 B.L.M. AZ STATE OFFICE

OCT 13 1988

7:45 A.M.
 PHOENIX, ARIZONA

ARIZONA
NOTICE OF LOCATION
(Lode Claim)

Notice is hereby given that Phelps Dodge Corporation, whose mailing address in P. O. Box 187, Morenci, AZ 85540, by its undersigned agent, makes this location of the LS-27 lode mining claim in the Lone Star Mining District, County of Graham, State of Arizona.

The general course of the claim is from North to South, and said claim is locted within the SE Quarter(s) of Section 7, Township 6 South, Range 27 East, Gila and Salt River Meridian, Arizona.

This Notice is posted upon a location monument on the centerline of the claim, said monument being located approximately 2067.14 feet North and 1327.27 feet West from the SE corner of Section 7, Township 6 South, Range 27 East, G&SRM, Arizona. This claim is 1500 feet in length, running 5 feet in a direction northerly and 1495 feet in a Southerly direction from said location monument and 30 feet in width (15 feet on either side of the centerline of the claim), forming a claim in the shape of a parallelogram.

Starting at the location monument, thence N10°48'00"W 5.00 feet to the North center end of the claim, thence N79°10'12"E 8.00 feet to the NE corner, thence S10°48'00"E 1500.00 feet, to the SE corner, thence S79°10'12"W 8.00 feet to the South center end, thence S79°10'12"W 8.00 feet to to the SW corner, thence N10°48'00'W 1500.00 feet to the NW corner, thence N79°10'12"E 8.00 feet to the North center end.

The location monument is in Section 7, Township 6 South, Range 27 East, G&SRM, Graham County, Arizona.

The undersigned claims the ground as depicted on the attached map or sketch.

This claim has been monumented in accordance with State and Federal law.

Located, dated and posed on the ground this 18th day of July, 1988. Time: 1:37 P.M..

PHELPS DODGE CORPORATION

By Ray E. Thies
Agent

Norm B. Habme
Witness

DOC. 410 PAG. 391




STATE OF ARIZONA, County of Graham, ss Fee \$ 9.00 No. 4117
I hereby certify that the within instrument was filed and recorded at
request of Phelps Dodge 10-11-88 11:15 AM
Docket No. 410 Page 391-2 recorded in Mining
Witness my hand and official seal this day and year aforesaid.
SHIRLEY ANGLE
COUNTY RECORDER BY Shirley Angle

RECEIVED
B.L.M. AZ STATE OFFICE

OCT 13 1988

7:45 A.M.
PHOENIX, ARIZONA

A MC 289506



A MC 289506



LOCATION MONUMENT LOCATED APPROXIMATELY 2067.14 FEET NORTH AND 1327.27 FEET WEST FROM THE SE CORNER OF SEC. , T 6 S, R 26 E, G&SRM, GRAHAM COUNTY, ARIZONA.

THE LOCATION MONUMENT, CENTER END MONUMENTS AND CORNER MONUMENTS ARE MARKED 2"X2"X5' WOODEN POSTS.

TITLE <u>LS-27</u>	PHELPS DODGE CORPORATION ENGINEERING AND GEOLOGICAL SERVICES MORENCI BRANCH Date _____	Drawn by
LODE CLAIM		Scale NONE
NOTICE OF LOCATION		No.

RECEIVED
 B.L.M. AZ STATE OFFICE
 OCT 13 1988
 7:45 A.M.
 PHOENIX, ARIZONA

ARIZONA
NOTICE OF LOCATION
(Lode Claim)

Notice is hereby given that Phelps Dodge Corporation, whose mailing address in P. O. Box 187, Morenci, AZ 85540, by its undersigned agent, makes this location of the LS-28 lode mining claim in the Lone Star Mining District, County of Graham, State of Arizona.

The general course of the claim is from North to South, and said claim is locted within the NE Quarter(s) of Section 18, Township 6 South, Range 27 East, Gila and Salt River Meridian, Arizona.

This Notice is posted upon a location monument on the centerline of the claim, said monument being located approximately 2098.57 feet South and 674.30 feet East from the N1/4 corner of Section 18, Township 6 South, Range 27 East, G&SRM, Arizona. This claim is 1500 feet in length, running 6 feet in a direction Southerly and 1494 feet in a Northerly direction from said location monument and 30 feet in width (15 feet on either side of the centerline of the claim), forming a claim in the shape of a parallelogram.

Starting at the location monument, thence S20°20'00"W 5.00 feet to the South center end of the claim, thence N67°30'00"W 7.33 feet to the SW corner, thence N20°20'00"E 1492.66 feet, to the NW corner, thence S67°30'00"E 7.33 feet to the North center end, thence S67°30'00"E 7.30 feet to to the NE corner, thence S20°20'00'W 1492.66 feet to the SE corner, thence N67°30'00"W 7.30 feet to the South center end.

The location monument is in Section 18, Township 6 South, Range 27 East, G&SRM, Graham County, Arizona.

The undersigned claims the ground as depicted on the attached map or sketch.

This claim has been monumented in accordance with State and Federal law.

Located, dated and posed on the ground this 20th day of July, 1988. Time: 12:15 P.M..

PHELPS DODGE CORPORATION

By Ray E. Anderson
Agent

Sarda B. Holme
Witness

410 PAGE 393

RECEIVED
B.L.M. AZ STATE OFFICE

OCT 13 1988

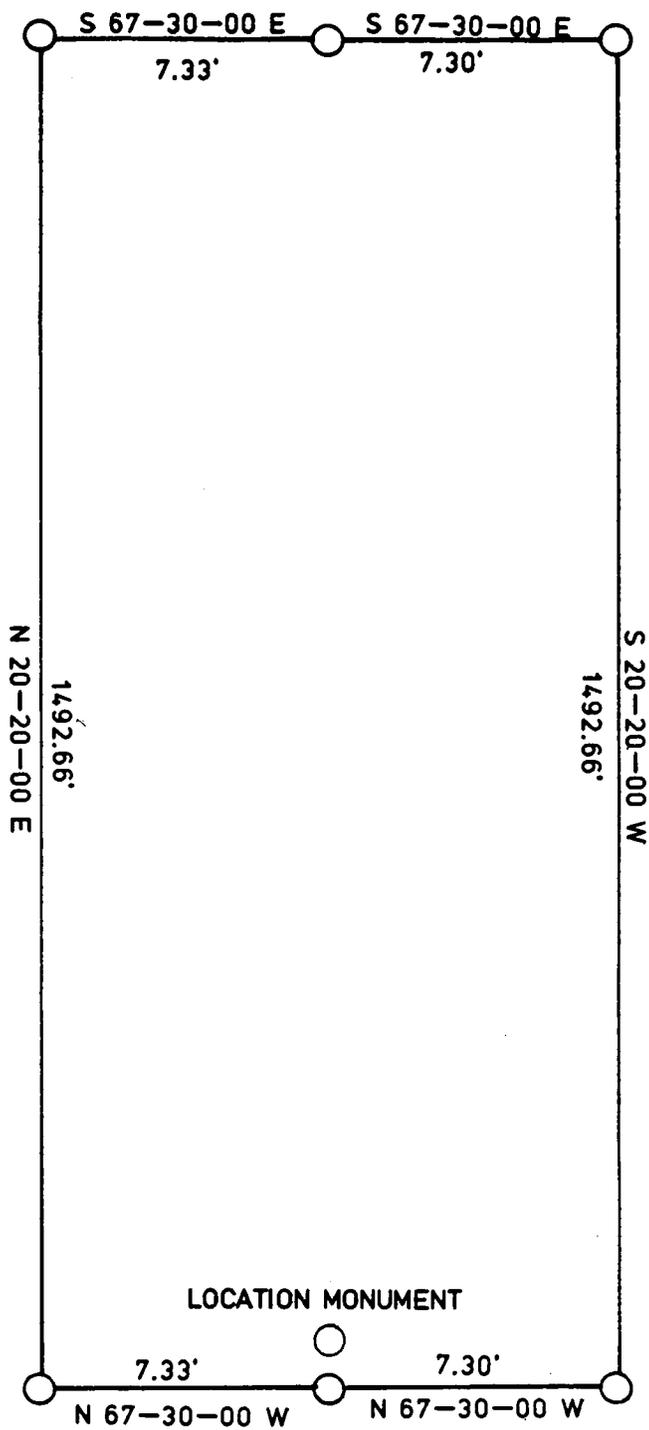
7:45 A.M.
PHOENIX, ARIZONA



STATE OF ARIZONA, County of Graham, ss Fee \$ 9.00 No. 4118
I hereby certify that the within instrument was filed and recorded at request of Phelps Dodge 10-11-88 11:15 AM
In Docket No. 410 Page 393-4 and indexed in Mining
Witness my hand and official seal this 20th day of July 1988.
SHIRLEY ANGLE
COUNTY RECORDER BY Shirley Angle

A MC 289507

A MC 289507



LOCATION MONUMENT LOCATED APPROXIMATELY 2098.57 FEET SOUTH AND 674.30 FEET EAST FROM THE N4 CORNER OF SEC. 18, T 6 S, R 26 E, G&SRM, GRAHAM COUNTY, ARIZONA.

THE LOCATION MONUMENT, CENTER END MONUMENTS AND CORNER MONUMENTS ARE MARKED 2"X2"X5' WOODEN POSTS.

TITLE	LS-28	PHELPS DODGE CORPORATION ENGINEERING AND GEOLOGICAL SERVICES MORENCI BRANCH Date _____	Drawn by
	LODE CLAIM		Scale NONE
	NOTICE OF LOCATION		No.

RECEIVED
B.L.M. AZ STATE OFFICE

OCT 13 1988

7:45 A.M.
PHOENIX, ARIZONA

ARIZONA
NOTICE OF LOCATION
(Lode Claim)

Notice is hereby given that Phelps Dodge Corporation, whose mailing address in P. O. Box 187, Morenci, AZ 85540, by its undersigned agent, makes this location of the LS-29 lode mining claim in the Lone Star Mining District, County of Graham, State of Arizona.

The general course of the claim is from East to West, and said claim is located within the SE Quarter of Section 1, Township 6 South, Range 26 East, Gila and Salt River Meridian, Arizona.

This Notice is posted upon a location monument on the centerline of the claim, said monument being located approximately 1009.35 feet North and 157.05 feet West from the SE corner of Section 1, Township 6 South, Range 26 East, G&SRM, Arizona. This claim is 1500 feet in length, running 1495 feet in a westerly direction and 5 feet in a easterly direction from said location monument and 600 feet in width (300 feet on either side of the centerline of the claim), forming a claim in the shape of a parallelogram.

Starting at the location monument, thence S89°42'06"E 5.00 feet to the East center end of the claim, thence S 0°01'44"E 300.00 feet to the SE corner, thence N89°42'06"W 1500.00 feet, to the SW corner, thence N 0°01'44"W 300.00 feet to the West center end, thence N 0°01'44"W 300.00 feet to to the NW corner, thence S89°44'06"E 1500.00 feet to the NE corner, thence S 0°01'44"E 300.00 feet to the East center end.

The location monument is in Section 1, Township 6 South, Range 26 East, G&SRM, Graham County, Arizona.

The undersigned claims the ground as depicted on the attached map or sketch.

This claim has been monumented in accordance with State and Federal law.

Located, dated and posed on the ground this 10th day of August, 1988. Time: 1:55 PM.

PHELPS DODGE CORPORATION

By Ray E. Thressin
Agent

Gordon B. Holmes
Witness

A MC 289508

BOOK 410 PAGE 395

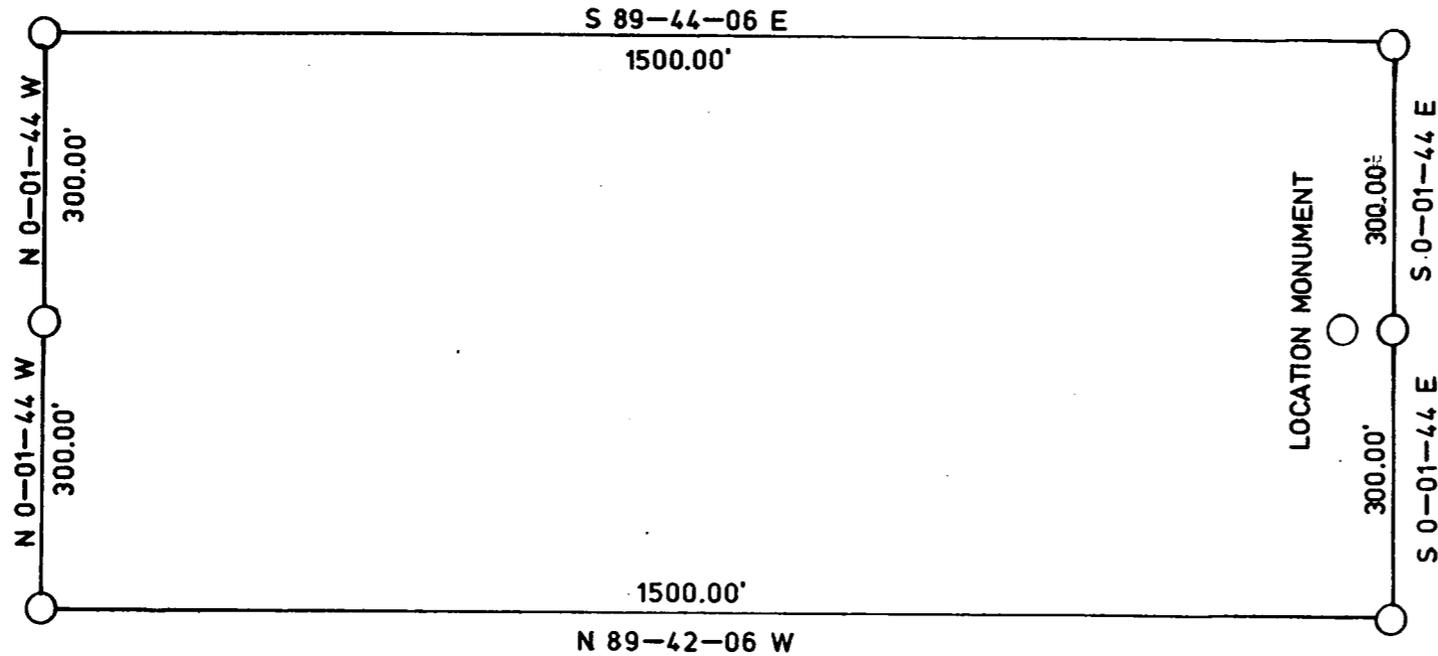
RECEIVED
B.L.M. AZ STATE OFFICE

OCT 13 1988
7:45 A.M.
PHOENIX, ARIZONA



STATE OF ARIZONA, County of Graham, ss Fee \$ 9.00 No. 4119
I hereby certify that the foregoing was filed and recorded at
request of Phelps Dodge 10-11-88 11:15 AM
In Docket No. 410 395-6 and indexed in Mining
Witness my hand and official seal this 11th day of October, 1988.
SHIRLEY ANGLE
COUNTY RECORDER BY Shirley Angle Deputy

A MC 289508



N



410 PAGE 396

LOCATION MONUMENT LOCATED APPROXIMATELY 1009.35 FEET NORTH AND 157.05 FEET WEST FROM THE SEC CORNER OF SEC. 1, T 6 S, R 26 E, G&SRM, GRAHAM COUNTY, ARIZONA.

THE LOCATION MONUMENT, CENTER END MONUMENTS AND CORNER MONUMENTS ARE MARKED 2"X2"X5' WOODEN POSTS.

TITLE	LS-29
	LODE CLAIM
	NOTICE OF LOCATION



Drawn by:
Scale: NONE Date:
No.

RECEIVED
B.L.M. AZ STATE OFFICE

OCT 13 1988

7:45 A.M.
PHOENIX, ARIZONA



ARIZONA
GRAHAM COUNTY
NOTICE OF RELOCATION
(Lode Claim)

STATE OF ARIZONA, County of Graham, ss Fee \$ 9.00 No. 4089
I hereby certify that the within instrument was filed and recorded at
request of Phelps Dodge 10-11-88 11:15 AM
In Docket No. 410 Page 335-6 and indexed in Mining
Witness my hand and official seal this day and year 1988.
SHIRLEY ANGLE
COUNTY RECORDER BY Shirley Angle

Notice is hereby given that Phelps Dodge Corporation, whose mailing address in P. O. Box 187, Morenci, AZ 85540, by its undersigned agent, makes this relocation of the ROUND RIDGE 1R lode mining claim in the Lone Star Mining District, County of Graham, State of Arizona.

The general course of the claim is from North to South, and said claim is located within the NW & NE Quarter(s) of Section 18, Township 6 South, Range 27 East, Gila and Salt River Meridian, Arizona.

This Notice is posted upon a location monument on the centerline of the claim, said monument being located approximately 608.13 feet South and 22.47 feet West from the N 1/4 corner of Section 18, Township 6 South, Range 27 East, G&SRM, Arizona. This claim is 1500 feet in length, running 6 feet in a Southwesterly direction and 1494 feet in a Northwesterly direction from said location monument and 600 feet in width (300 feet on either side of the centerline of the claim), forming a claim in the shape of a parallelogram.

Starting at the location monument, thence S32°30'00"E 5.00 feet to the South center end of the claim, thence S57°30'00"W 299.00 feet to the SW corner, thence N32°30'00"W 1490.00 feet, to the NW corner, thence N57°30'00"E 299.00 feet to the North center end, thence N57°30'00"E 299.00 feet to to the NE corner, thence S32°30'00'E 1490.00 feet to the SE corner, thence S57°30'00"W 299.00 feet to the South center end.

The location monument is in Section 18, Township 6 South, Range 27 East, G&SRM, Graham County, Arizona.

The undersigned claims the ground as depicted on the attached map or sketch.

This claim has been monumented in accordance with State and Federal law.

This claim is intended as a relocation of the ROUND RIDGE NO. 1 lode mining claim, covering all or a part of the same ground included in the ROUND RIDGE NO. 1 lode mining claim. The original location notice and amended location notice(s), if any, for the ROUND RIDGE NO.1 lode mining claim are recorded in the Official Records of Graham County, Arizona, and filed with the Bureau of Land Management, Department of Interior, as follows:

Name of Claim	Date	Recorded Doc	Page	BLM Serial Number
ROUND RIDGE NO.1	5/24/1956	40	382	AMC 67904

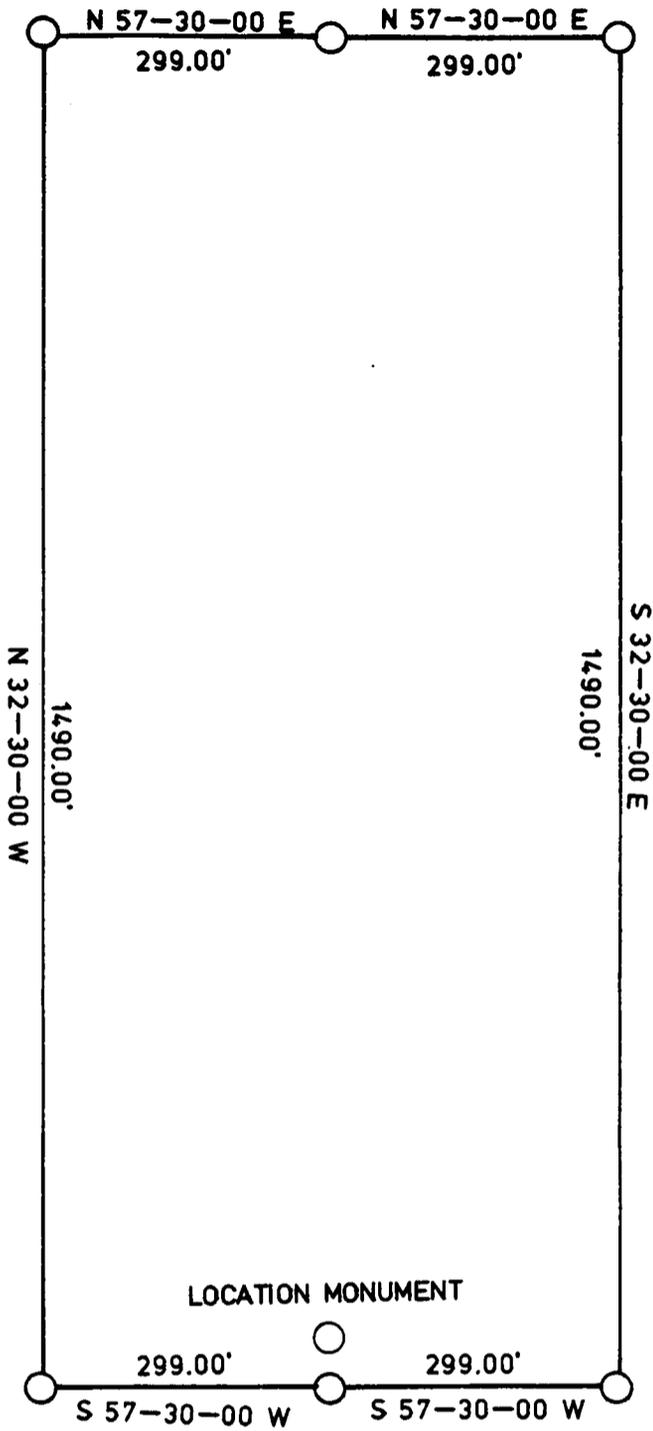
All of the requirements of law relating to the location of mining claims have been or will be timely complied with by this relocation, but the locator by this relocation does not waive or abandon any rights it may have under and by virtue of said original location.

Relocated, dated and posed on the ground this 18th day of JULY, 1988. Time: 11:35 AM.

RECEIVED
B.L.M. AZ STATE OFFICE
OCT 13 1988
7:45 A.M.
PHOENIX, ARIZONA

PHELPS DODGE CORPORATION
Owner
By Roy E. Thurman
Agent
Sonda B. Holme
Witness

A MC 289509



A MC 289509

LOCATION MONUMENT LOCATED APPROXIMATELY 608.13 FEET SOUTH AND 22.47 FEET WEST FROM THE N4 CORNER OF SEC. 18, T 6 S, R 26 E, G&SRM, GRAHAM COUNTY, ARIZONA.

THE LOCATION MONUMENT, CENTER END MONUMENTS AND CORNER MONUMENTS ARE MARKED 2"X2"X5' WOODEN POSTS.

TITLE ROUND RIDGE 1R LODE CLAIM NOTICE OF RELOCATION	PHELPS DODGE CORPORATION ENGINEERING AND GEOLOGICAL SERVICES MORENCI BRANCH	Drawn by
		Scale NONE
		No.

RECEIVED
B.L.M. AZ STATE OFFICE

OCT 13 1988

7:45 A.M.
PHOENIX, ARIZONA



ARIZONA
NOTICE OF RELOCATION
(Lode Claim)

STATE OF ARIZONA, County of Graham, ss Fee \$ 9.00 No. 4090
I hereby certify that the within instrument was filed and recorded at
request of Phelps Dodge 10-11-88 11:15 AM
In Docket No. 410 Page 337-8 and indexed in Mining
Witness my hand and official seal this day and year aforesaid.
SHIRLEY ANGLE
COUNTY RECORDER BY Shirley Angle Deputy

Notice is hereby given that Phelps Dodge Corporation, whose mailing address in P. O. Box 187, Morenci, AZ 85540, by its undersigned agent, makes this relocation of the ROUND RIDGE 2R lode mining claim in the Lone Star Mining District, County of Graham, State of Arizona.

The general course of the claim is from North to South, and said claim is located within the NW Quarter(s) of Section 18, Township 6 South, Range 27 East, Gila and Salt River Meridian, Arizona.

This Notice is posted upon a location monument on the centerline of the claim, said monument being located approximately 929.44 feet South and 526.82 feet West from the N 1/4 corner of Section 18, Township 6 South, Range 27 East, G&SRM, Arizona. This claim is 1500 feet in length, running 6 feet in a Southwesterly direction and 1494 feet in a Northwesterly direction from said location monument and 600 feet in width (300 feet on either side of the centerline of the claim), forming a claim in the shape of a parallelogram.

Starting at the location monument, thence S32°30'00"E 5.00 feet to the South center end of the claim, thence S57°30'00"W 299.00 feet to the SW corner, thence N32°30'00"W 1490.00 feet, to the NW corner, thence N57°30'00"E 299.00 feet to the North center end, thence N57°30'00"E 299.00 feet to to the NE corner, thence S32°30'00'E 1490.00 feet to the SE corner, thence S57°30'00"W 299.00 feet to the South center end.

The location monument is in Section 18, Township 6 South, Range 27 East, G&SRM, Graham County, Arizona.

The undersigned claims the ground as depicted on the attached map or sketch.

This claim has been monumented in accordance with State and Federal law.

This claim is intended as a relocation of the ROUND RIDGE NO. 2 lode mining claim, covering all or a part of the same ground included in the ROUND RIDGE NO. 2 lode mining claim. The original location notice and amended location notice(s), if any, for the ROUND RIDGE NO.2 lode mining claim are recorded in the Official Records of Graham County, Arizona, and filed with the Bureau of Land Management, Department of Interior, as follows:

Name of Claim	Date	Recorded Doc	Page	BLM Serial Number
ROUND RIDGE NO.2	5/24/1956	40	383	AMC 67905

All of the requirements of law relating to the location of mining claims have been or will be timely complied with by this relocation, but the locator by this relocation does not waive or abandon any rights it may have under and by virtue of said original location.

Relocated, dated and posed on the ground this 10th day of July, 1988. Time: 11:56AM.

PHELPS DODGE CORPORATION
Owner

By Ray E. Hession
Agent



Gordon B. Hulme
Witness

RECEIVED
B.L.M. AZ STATE OFFICE

OCT 13 1988

7:45 A.M.
PHOENIX, ARIZONA

A MC 289510



A MC 289510

LOCATION MONUMENT LOCATED APPROXIMATELY 929.44 FEET SOUTH AND 526.82 FEET WEST FROM THE N4 CORNER OF SEC.18, T 6 S, R 26 E, G&SRM, GRAHAM COUNTY, ARIZONA.
 THE LOCATION MONUMENT, CENTER END MONUMENTS AND CORNER MONUMENTS ARE MARKED 2'X2'X5' WOODEN POSTS.

TITLE ROUND RIDGE 2R LODE CLAIM NOTICE OF RELOCATION	PHELPS DODGE CORPORATION ENGINEERING AND GEOLOGICAL SERVICES MORENCI BRANCH	Drawn by
		Scale NONE
		No.
	Date	

RECEIVED
 B.L.M. AZ STATE OFFICE

OCT 13 1988

7:45 A.M.
 PHOENIX, ARIZONA



ARIZONA
GRAHAM COUNTY
NOTICE OF RELOCATION
(Lode Claim)

STATE OF ARIZONA, County of Graham, ss Fee \$ 9.00 No. 4091
I hereby certify that the within instrument was filed and recorded at
request of Phelps Dodge 10-11-88 11:15 AM
In Docket No. 410 Page 339-40 and indexed in Mining
Witness my hand and official seal this day and year of 1988:
SHIRLEY ANGLE
COUNTY RECORDER DE Shirley Angle Deputy

Notice is hereby given that Phelps Dodge Corporation, whose mailing address in P. O. Box 187, Morenci, AZ 85540, by its undersigned agent, makes this relocation of the ROUND RIDGE 3R lode mining claim in the Lone Star Mining District, County of Graham, State of Arizona.

The general course of the claim is from North to South, and said claim is locted within the NW Quarter(s) of Section 18, Township 6 South, Range 27 East, Gila and Salt River Meridian, Arizona.

This Notice is posted upon a location monument on the centerline of the claim, said monument being located approximately 1250.74 feet South and 1031.16 feet West from the N 1/4 corner of Section 18, Township 6 South, Range 27 East, G&SRM, Arizona. This claim is 1500 feet in length, running 6 feet in a Southwesterly direction and 1494 feet in a Northwesterly direction from said location monument and 600 feet in width (300 feet on either side of the centerline of the claim), forming a claim in the shape of a parallelogram.

Starting at the location monument, thence S32°30'00"E 5.00 feet to the South center end of the claim, thence S57°30'00"W 299.00 feet to the SW corner, thence N32°30'00"W 1490.00 feet, to the NW corner, thence N57°30'00"E 299.00 feet to the North center end, thence N57°30'00"E 299.00 feet to to the NE corner, thence S32°30'00'E 1490.00 feet to the SE corner, thence S57°30'00"W 299.00 feet to the South center end.

The location monument is in Section 18, Township 6 South, Range 27 East, G&SRM, Graham County, Arizona.

The undersigned claims the ground as depicted on the attached map or sketch.

This claim has been monumented in accordance with State and Federal law.

This claim is intended as a relocation of the ROUND RIDGE NO. 3 lode mining claim, covering all or a part ot the same ground included in the ROUND RIDGE NO. 3 lode mining claim. The original location notice and amended location notice(s), if any, for the ROUND RIDGE NO.3 lode mining claim are recorded in the Official Records of Graham County, Arizona, and filed with the Bureau of Land Management, Department of Interior, as follows:

Name of Claim	Date	Recorded Doc	Page	BLM Serial Number
ROUND RIDGE NO.3	5/24/1956	40	384	AMC 67906

All of the requirements of law relating to the location of mining claims have been or will be timely complied with by this relocation, but the locator by this relocation does not waive or abandon any rights it may have under and by virtue of said original location.

Relocated, dated and posed on the ground this 18TH day of JULY, 1988. Time: 12:02 P.M.

PHELPS DODGE CORPORATION
Owner

By Ray E. Thessin
Agent

Sandra B. Adams
Witness

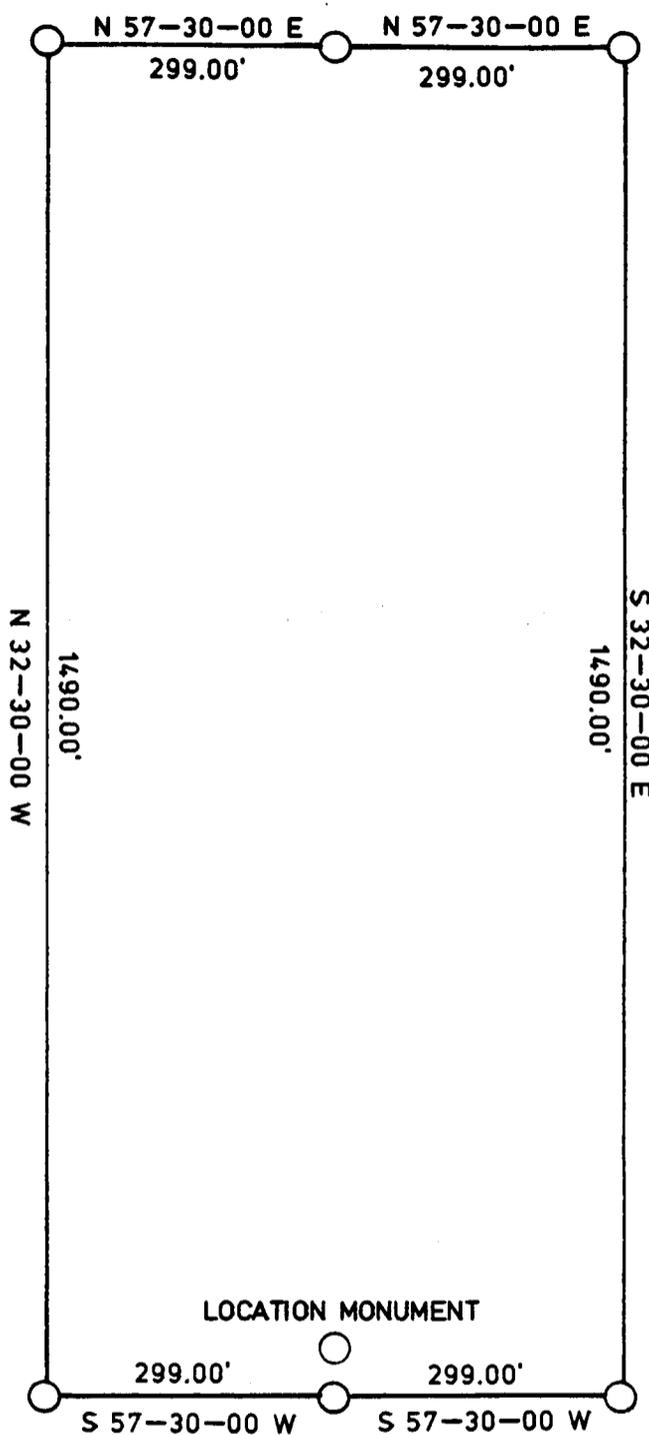
RECEIVED
B.L.M. AZ STATE OFFICE

OCT 13 1988

7:45 A.M.
PHOENIX, ARIZONA

DOCKET 410 PAGE 339

A MC 289511



A MC 289511

LOCATION MONUMENT LOCATED APPROXIMATELY 1250.74 FEET SOUTH AND 1031.16 FEET WEST FROM THE N4 CORNER OF SEC. 18, T 6 S, R 26 E, G&SRM, GRAHAM COUNTY, ARIZONA.

THE LOCATION MONUMENT, CENTER END MONUMENTS AND CORNER MONUMENTS ARE MARKED 2"X2"X5' WOODEN POSTS.

TITLE ROUND RIDGE 3R
LODE CLAIM
NOTICE OF RELOCATION

PHELPS DODGE CORPORATION
ENGINEERING AND GEOLOGICAL
SERVICES
 MORENCI BRANCH Date _____

Drawn by _____
 Scale NONE
 No. _____

RECEIVED
 B.L.M. AZ STATE OFFICE

OCT 13 1988

7:45 A.M.
 PHOENIX, ARIZONA



ARIZONA COUNTY
 NOTICE OF RELOCATION
 (Lode Claim)

STATE OF ARIZONA, County Graham, ss Fee \$ 9.00 No. 4094
 I hereby certify that the instrument was filed and recorded at
 request of Phelps Dodge 10-11-88 11:15 AM
 In Docket No. 410 Page 345-6 and indexed in Mining
 Witness my hand and official seal the day and year aforesaid.
 SHIRLEY ANGLE
 COUNTY RECORDER BY Shirley Angle Deputy

Notice is hereby given that Phelps Dodge Corporation, whose mailing address in P. O. Box 187, Morenci, AZ 85540, by its undersigned agent, makes this relocation of the GAMMA 83R lode mining claim in the Lone Star Mining District, County of Graham, State of Arizona.

The general course of the claim is from North to South, and said claim is located within the NE Quarter(s) of Section 18, Township 6 South, Range 27 East, Gila and Salt River Meridian, Arizona.

This Notice is posted upon a location monument on the centerline of the claim, said monument being located approximately 721.18 feet South and 493.30 feet West from the NE corner of Section 18, Township 6 South, Range 27 East, G&SRM, Arizona. This claim is 1000 feet in length, running 6 feet in a Southerly direction and 994 feet in a Northerly direction from said location monument and 600 feet in width (300 feet on either side of the centerline of the claim), forming a claim in the shape of a parallelogram.

Starting at the location monument, thence S27°00'00"W 5.00 feet to the South center end of the claim, thence N65°30'00"W 290.00 feet to the SW corner, thence N27°00'00"E 1000.00 feet, to the NW corner, thence S65°30'00"E 290.00 feet to the North center end, thence S65°30'00"E 290.00 feet to to the NE corner, thence S27°00'00'W 1000.00 feet to the SE corner, thence N65°30'00"W 290.00 feet to the South center end.

The location monument is in Section 18, Township 6 South, Range 27 East, G&SRM, Graham County, Arizona.

The undersigned claims the ground as depicted on the attached map or sketch.

This claim has been monumented in accordance with State and Federal law.

This claim is intended as a relocation of the GAMMA NO. 83 lode mining claim, covering all or a part of the same ground included in the GAMMA NO. 83 lode mining claim. The original location notice and amended location notice(s), if any, for the GAMMA NO. 83 lode mining claim are recorded in the Official Records of Graham County, Arizona, and filed with the Bureau of Land Management, Department of Interior, as follows:

Name of Claim	Date	Recorded Doc	Page	BLM Serial Number
GAMMA NO. 83	12/6/1957	51	458	AMC 67888

All of the requirements of law relating to the location of mining claims have been or will be timely complied with by this relocation, but the locator by this relocation does not waive or abandon any rights it may have under and by virtue of said original location.

Relocated, dated and posed on the ground this 21st day of July, 1988. Time: 9:10 A.M.

PHELPS DODGE CORPORATION
 Owner

By Ray E. Thresher
 Agent

John B. Helmer
 Witness

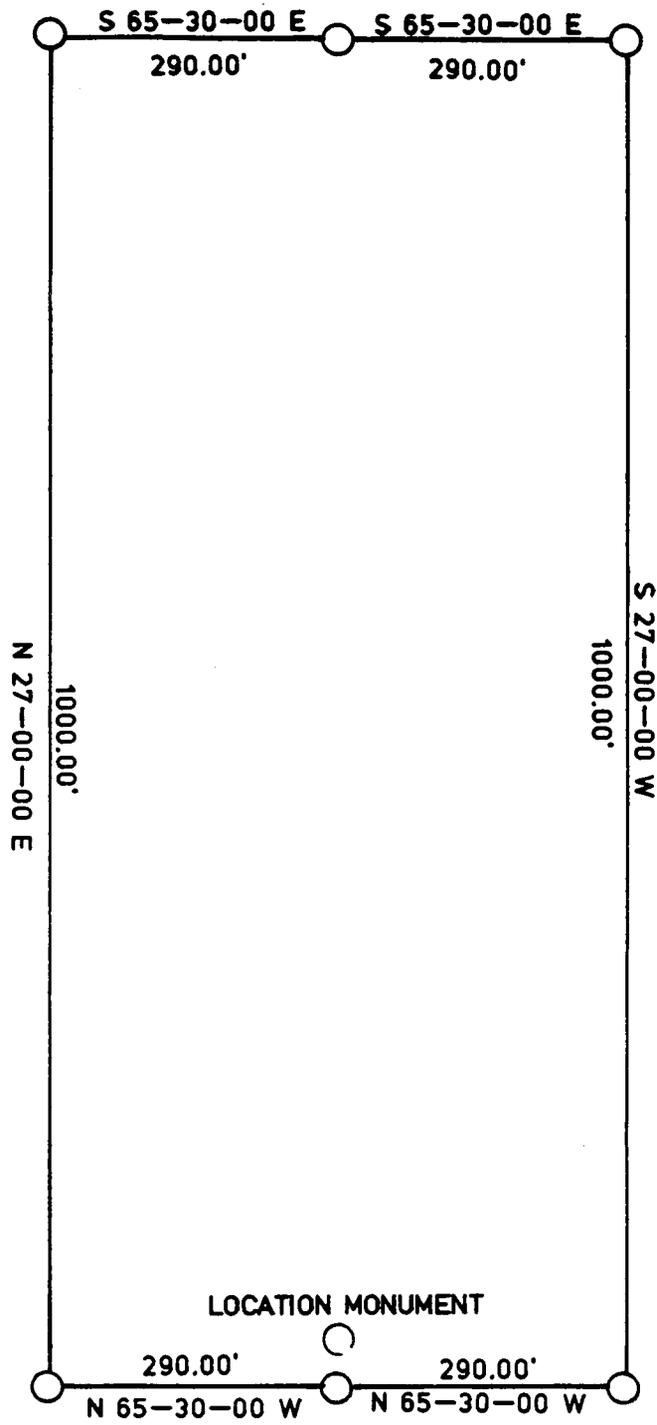
RECEIVED
 B.L.M. AZ STATE OFFICE

OCT 13 1988

7:45 A.M.
 PHOENIX, ARIZONA

DOCKET 410 PAGE 345

A MC 289512



A MC 289512

LOCATION MONUMENT LOCATED APPROXIMATELY 721.18 FEET SOUTH AND 493.30 FEET WEST FROM THE NE CORNER OF SEC. 18, T 6 S, R 26 E, G&SRM, GRAHAM COUNTY, ARIZONA.
 THE LOCATION MONUMENT, CENTER END MONUMENTS AND CORNER MONUMENTS ARE MARKED 2"X2"X5' WOODEN POSTS.

TITLE	GAMMA 83R	PHELPS DODGE CORPORATION ENGINEERING AND GEOLOGICAL SERVICES	Drawn by
	LODE CLAIM		Scale NONE
	NOTICE OF RELOCATION		No.
		MORENCI BRANCH	Date

RECEIVED
 B.L.M. AZ STATE OFFICE
 OCT 13 1988
 7:45 A.M.
 PHOENIX, ARIZONA



ARIZONA
NOTICE OF RELOCATION
(Lode Claim)

STATE OF ARIZONA, County of Graham, ss Fee \$ 9.00 No. 4095
I hereby certify that the within instrument was filed and recorded at
request of Phelps Dodge 10-11-88 11:15 AM
In Docket No. 410 Page 347-8 and indexed in Mining
Witness my hand and official seal this day and year 1988.
SHIRLEY ANGLE
COUNTY RECORDER BY Shirley Angle

Notice is hereby given that Phelps Dodge Corporation, whose mailing address in P. O. Box 187, Morenci, AZ 85540, by its undersigned agent, makes this relocation of the GAMMA 85R lode mining claim in the Lone Star Mining District, County of Graham, State of Arizona.

The general course of the claim is from North to South, and said claim is located within the NE Quarter(s) of Section 18, Township 6 South, Range 27 East, Gila and Salt River Meridian, Arizona.

This Notice is posted upon a location monument on the centerline of the claim, said monument being located approximately 480.66 feet South and 1021.08 feet West from the NE corner of Section 18, Township 6 South, Range 27 East, G&SRM, Arizona. This claim is 1000 feet in length, running 6 feet in a Southerly direction and 994 feet in a Northerly direction from said location monument and 600 feet in width (300 feet on either side of the centerline of the claim), forming a claim in the shape of a parallelogram.

Starting at the location monument, thence S27°00'00"W 5.00 feet to the South center end of the claim, thence N65°30'00"W 290.00 feet to the SW corner, thence N27°00'00"E 1000.00 feet, to the NW corner, thence S65°30'00"E 290.00 feet to the North center end, thence S65°30'00"E 290.00 feet to to the NE corner, thence S27°00'00"W 1000.00 feet to the SE corner, thence N65°30'00"W 290.00 feet to the South center end.

The location monument is in Section 18, Township 6 South, Range 27 East, G&SRM, Graham County, Arizona.

The undersigned claims the ground as depicted on the attached map or sketch.

This claim has been monumented in accordance with State and Federal law.

This claim is intended as a relocation of the GAMMA NO. 85 lode mining claim, covering all or a part of the same ground included in the GAMMA NO. 85 lode mining claim. The original location notice and amended location notice(s), if any, for the GAMMA NO. 85 lode mining claim are recorded in the Official Records of Graham County, Arizona, and filed with the Bureau of Land Management, Department of Interior, as follows:

Name of Claim	Date	Recorded Doc	Page	BLM Serial Number
GAMMA NO. 85	12/6/1957	51	460	AMC 67889

All of the requirements of law relating to the location of mining claims have been or will be timely complied with by this relocation, but the locator by this relocation does not waive or abandon any rights it may have under and by virtue of said original location.

Relocated, dated and posed on the ground this 19th day of July, 1988. Time: 10:12 A.M.

PHELPS DODGE CORPORATION
Owner

By Ray E. Thessier
Agent
Roderic B. Johnson
Witness

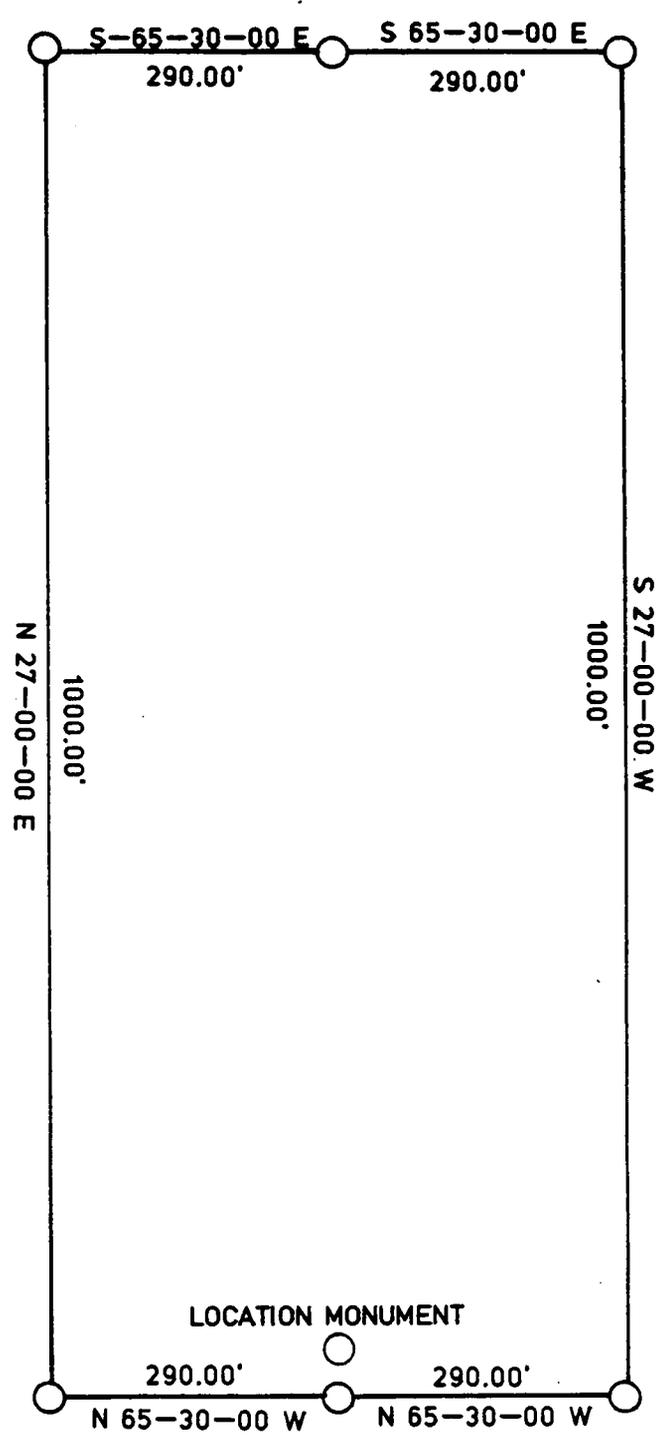
RECEIVED
B.L.M. AZ STATE OFFICE

OCT 13 1988

7:45 A.M.
PHOENIX, ARIZONA

410 PAGE 347

A MC 289513



A MC 289513

LOCATION MONUMENT LOCATED APPROXIMATELY 480.66' FEET SOUTH AND 1021.08 FEET WEST FROM THE NE CORNER OF SEC. 18, T 6 S, R 26 E, G&SRM, GRAHAM COUNTY, ARIZONA.
 THE LOCATION MONUMENT, CENTER END MONUMENTS AND CORNER MONUMENTS ARE MARKED 2'X2'X5' WOODEN POSTS.

TITLE <u>GAMMA 85R</u> <u>LODE CLAIM</u> <u>NOTICE OF RELOCATION</u>	PHELPS DODGE CORPORATION ENGINEERING AND GEOLOGICAL SERVICES MORENCI BRANCH Date _____	Drawn by _____
		Scale NONE
		No. _____

RECEIVED
 B.L.M. AZ STATE OFFICE
 OCT 13 1988
 7:45 A.M.
 PHOENIX, ARIZONA



ARIZONA
NOTICE OF RELOCATION
(Lode Claim)

9.00 4096
STATE OF ARIZONA County of Graham, ss Fee \$ _____ No. _____
I hereby certify that the within instrument was filed and recorded at
request of Phelps Dodge 10-11-88 11:15 AM
In Docket No. 410 Page 349-50 and indexed in Mining
Witness my hand and official seal the day and year aforesaid.
SHIRLEY ANGLE
COUNTY RECORDER BY: Shirley Angle Deputy

Notice is hereby given that Phelps Dodge Corporation, whose mailing address in P. O. Box 187, Morenci, AZ 85540, by its undersigned agent, makes this relocation of the GAMMA 87R lode mining claim in the Lone Star Mining District, County of Graham, State of Arizona.

The general course of the claim is from North to South, and said claim is located within the NE Quarter(s) of Section 18, and the SE Quarter of Section 7, Township 6 South, Range 27 East, Gila and Salt River Meridian, Arizona.

This Notice is posted upon a location monument on the centerline of the claim, said monument being located approximately 525.00 feet South and 1548.86 feet West from the NE corner of Section 18, Township 6 South, Range 27 East, G&SRM, Arizona. This claim is 1000 feet in length, running 6 feet in a Southerly direction and 994 feet in a Northerly direction from said location monument and 600 feet in width (300 feet on either side of the centerline of the claim), forming a claim in the shape of a parallelogram.

Starting at the location monument, thence S27°00'00"W 5.00 feet to the South center end of the claim, thence N65°30'00"W 290.00 feet to the SW corner, thence N27°00'00"E 1000.00 feet, to the NW corner, thence S65°30'00"E 290.00 feet to the North center end, thence S65°30'00"E 290.00 feet to the NE corner, thence S27°00'00"W 1000.00 feet to the SE corner, thence N65°30'00"W 290.00 feet to the South center end.

The location monument is in Section 18, Township 6 South, Range 27 East, G&SRM, Graham County, Arizona.

The undersigned claims the ground as depicted on the attached map or sketch.

This claim has been monumented in accordance with State and Federal law.

This claim is intended as a relocation of the GAMMA NO. 87 lode mining claim, covering all or a part of the same ground included in the GAMMA NO. 87 lode mining claim. The original location notice and amended location notice(s), if any, for the GAMMA NO. 87 lode mining claim are recorded in the Official Records of Graham County, Arizona, and filed with the Bureau of Land Management, Department of Interior, as follows:

Name of Claim	Date	Recorded Doc	Page	BLM Serial Number
GAMMA NO. 87	12/6/1957	51	461	AMC 67890

All of the requirements of law relating to the location of mining claims have been or will be timely complied with by this relocation, but the locator by this relocation does not waive or abandon any rights it may have under and by virtue of said original location.

Relocated, dated and posed on the ground this 19th day of July, 1988. Time: 10:35 A.M.

PHELPS DODGE CORPORATION
Owner

By Ray E. Therrien
Agent

Jordan B. Adams
Witness

RECEIVED
B.L.M. AZ STATE OFFICE

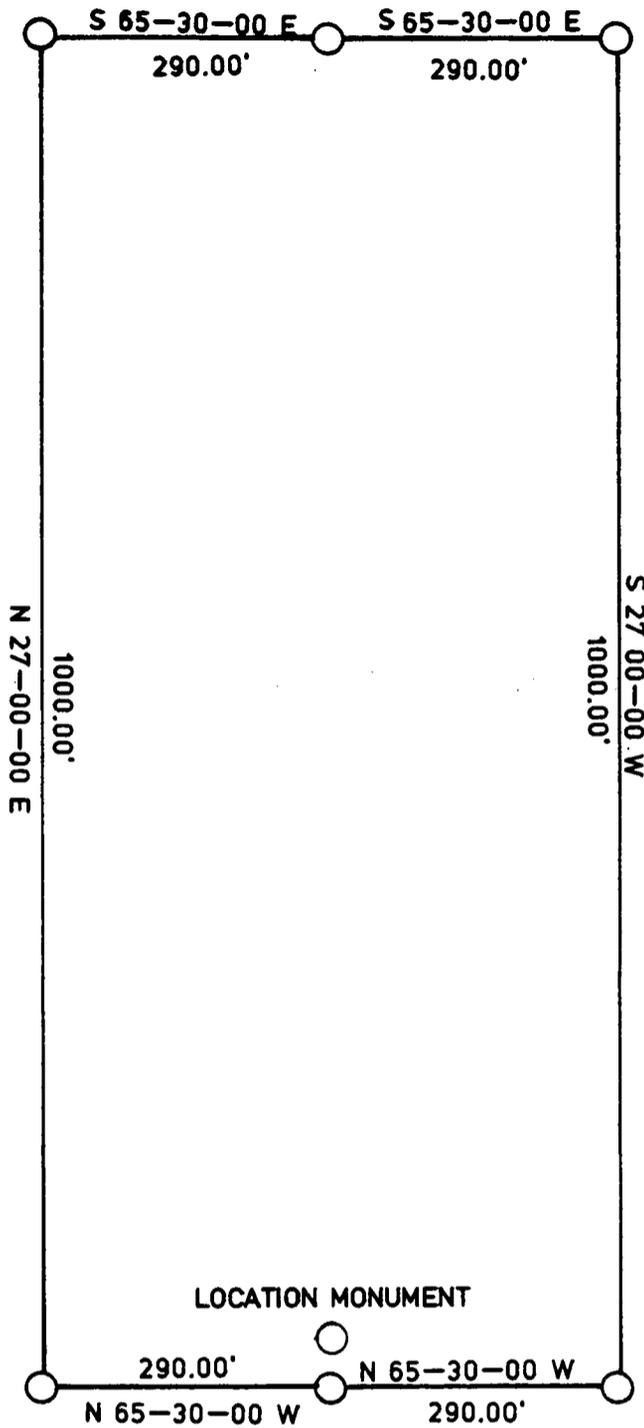
OCT 13 1988

7:45 A.M.
PHOENIX, ARIZONA

DOCKET 410 PAGE 349

A MC 289514

A MC 289514



LOCATION MONUMENT LOCATED APPROXIMATELY 525.00 FEET SOUTH AND 1548.86 FEET WEST FROM THE NE CORNER OF SEC. 18, T 6 S, R 26 E, G&SRM, GRAHAM COUNTY, ARIZONA.

THE LOCATION MONUMENT, CENTER END MONUMENTS AND CORNER MONUMENTS ARE MARKED 2"X2"X5' WOODEN POSTS.

TITLE GAMMA 87R LOSE CLAIM NOTICE OF RELOCATION	PHELPS DODGE CORPORATION ENGINEERING AND GEOLOGICAL SERVICES MORENCI BRANCH	Drawn by
		Scale NONE
		No.
Date _____		

RECEIVED
B.L.M. AZ STATE OFFICE

OCT 13 1988

7:45 A.M.
PHOENIX, ARIZONA



ARIZONA
NOTICE OF RELOCATION
(Lode Claim)

STATE OF ARIZONA County of Graham, ss Fee \$ 9.00 No. 4097
 This document was filed and recorded at
 request of Phelps Dodge 10-11-88 11:15 AM
 In Docket No. 410 Page 351-2 and indexed in Mining
 Witness my hand and official seal the day and year aforesaid.
 SHIRLEY ANGLE
 COUNTY RECORDER BY *Shirley Angle*

Notice is hereby given that Phelps Dodge Corporation, whose mailing address in P. O. Box 187, Morenci, AZ 85540, by its undersigned agent, makes this relocation of the GAMMA 89R lode mining claim in the Lone Star Mining District, County of Graham, State of Arizona.

The general course of the claim is from North to South, and said claim is located within the NE Quarter(s) of Section 18, and the SE Quarter of Section 7, Township 6 South, Range 27 East, Gila and Salt River Meridian, Arizona.

This Notice is posted upon a location monument on the centerline of the claim, said monument being located approximately 0.39 feet North and 2076.63 feet West from the SE corner of Section 7, Township 6 South, Range 27 East, G&SRM, Arizona. This claim is 1000 feet in length, running 6 feet in a Southerly direction and 994 feet in a Northerly direction from said location monument and 600 feet in width (300 feet on either side of the centerline of the claim), forming a claim in the shape of a parallelogram.

Starting at the location monument, thence S27°00'00"W 5.00 feet to the South center end of the claim, thence N65°30'00"W 290.00 feet to the SW corner, thence N27°00'00"E 1000.00 feet, to the NW corner, thence S65°30'00"E 290.00 feet to the North center end, thence S65°30'00"E 290.00 feet to to the NE corner, thence S27°00'00'W 1000.00 feet to the SE corner, thence N65°30'00"W 290.00 feet to the South center end.

The location monument is in Section 7, Township 6 South, Range 27 East, G&SRM, Graham County, Arizona.

The undersigned claims the ground as depicted on the attached map or sketch.

This claim has been monumented in accordance with State and Federal law.

This claim is intended as a relocation of the GAMMA NO. 89 lode mining claim, covering all or a part of the same ground included in the GAMMA NO. 89 lode mining claim. The original location notice and amended location notice(s), if any, for the GAMMA NO. 89 lode mining claim are recorded in the Official Records of Graham County, Arizona, and filed with the Bureau of Land Management, Department of Interior, as follows:

Name of Claim	Date	Recorded Doc	Page	BLM Serial Number
GAMMA NO. 89	12/6/1957	51	462	AMC 67891

All of the requirements of law relating to the location of mining claims have been or will be timely complied with by this relocation, but the locator by this relocation does not waive or abandon any rights it may have under and by virtue of said original location.

Relocated, dated and posed on the ground this 19th day of July, 1988. Time: 12:23 P.M.

PHELPS DODGE CORPORATION
Owner

By *Ray E. Thresher*
Agent

Jordan B. Palmer
Witness

RECEIVED
B.L.M. AZ STATE OFFICE

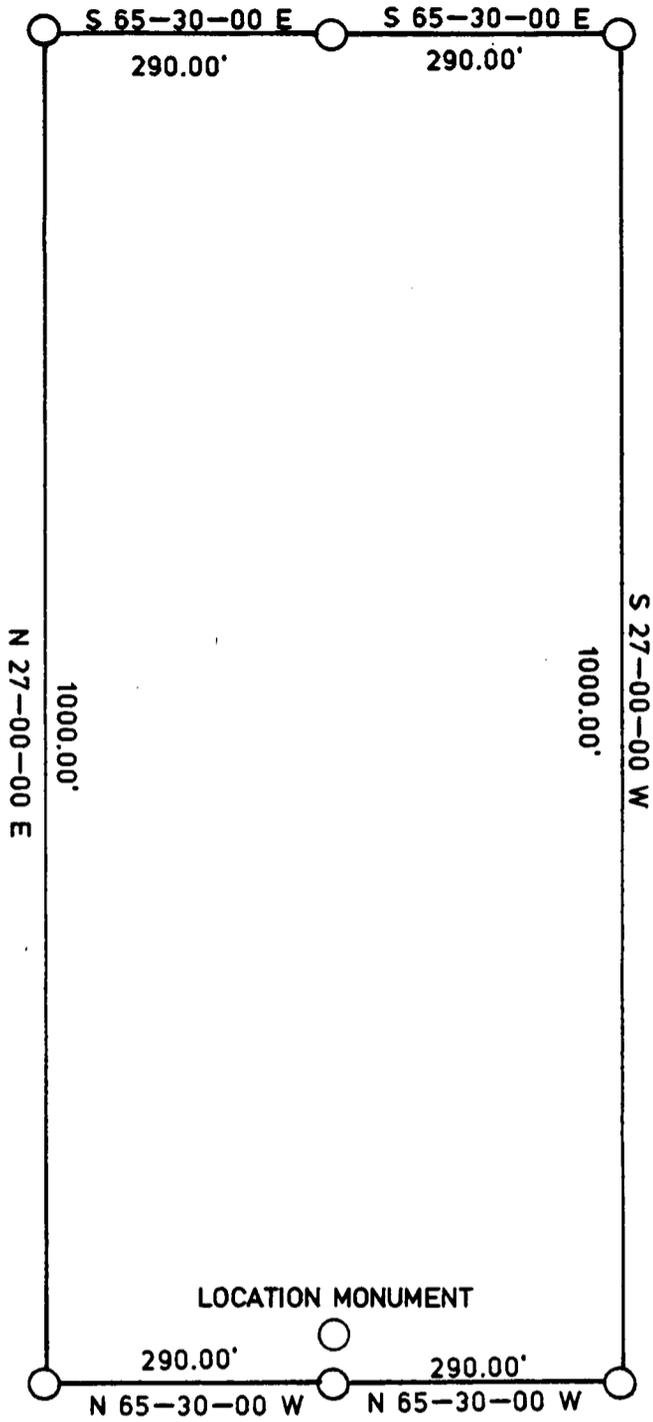
OCT 13 1988

7:45 A.M.
PHOENIX, ARIZONA

DOC 410 PAGE 351

A MC 289515

A MC 289515



LOCATION MONUMENT LOCATED APPROXIMATELY 0.39 FEET NORTH AND 2076.63 FEET WEST FROM THE SE CORNER OF SEC. 7, T 6 S, R 26 E, G&SRM, GRAHAM COUNTY, ARIZONA.

THE LOCATION MONUMENT, CENTER END MONUMENTS AND CORNER MONUMENTS ARE MARKED 2"X2"X5' WOODEN POSTS.

TITLE <u>GAMMA 89R</u> <u>LOCE CLAIM</u> <u>NOTICE OF RELOCATION</u>	PHELPS DODGE CORPORATION ENGINEERING AND GEOLOGICAL SERVICES MORENCI BRANCH Date _____	Drawn by
		Scale NONE
		No.

RECEIVED
B.L.M. AZ STATE OFFICE

OCT 13 1988

7:45 A.M.
PHOENIX, ARIZONA



STATE OF ARIZONA, County of Graham, ss Fee \$ 9.00 No. 4098
 I hereby certify that the within instrument was filed and recorded at
 request of Phelps Dodge 10-11-88 11:15 AM
 In Docket No. 410 Page 353-4 and indexed in Mining
 Witness my hand and official seal the day and year aforesaid.
 SHIRLEY ANGLE
 COUNTY RECORDER BY [Signature] Deputy

ARIZONA
 NOTICE OF RELOCATION
 (Lode Claim)

Notice is hereby given that Phelps Dodge Corporation, whose mailing address in P. O. Box 187, Morenci, AZ 85540, by its undersigned agent, makes this relocation of the GAMMA 91R lode mining claim in the Lone Star Mining District, County of Graham, State of Arizona.

The general course of the claim is from North to South, and said claim is located within the NW & NE Quarter(s) of Section 18, and the SE Quarter of Section 7, Township 6 South, Range 27 East, Gila and Salt River Meridian, Arizona.

This Notice is posted upon a location monument on the centerline of the claim, said monument being located approximately 163.28 feet South and 100.27 feet West from the N 1/4 corner of Section 18, Township 6 South, Range 27 East, G&SRM, Arizona. This claim is 860 feet in length, running 6 feet in a Southerly direction and 854 feet in a Northerly direction from said location monument and 600 feet in width (300 feet on either side of the centerline of the claim), forming a claim in the shape of a parallelogram.

Starting at the location monument, thence S29°00'00"W 5.00 feet to the South center end of the claim, thence N67°30'00"W 295.00 feet to the SW corner, thence N29°00'00"E 850.00 feet, to the NW corner, thence S67°30'00"E 295.00 feet to the North center end, thence S67°30'00"E 295.00 feet to to the NE corner, thence S29°00'00'W 850.00 feet to the SE corner, thence N67°30'00"W 295.00 feet to the South center end.

The location monument is in Section 18, Township 6 South, Range 27 East, G&SRM, Graham County, Arizona.

The undersigned claims the ground as depicted on the attached map or sketch.

This claim has been monumented in accordance with State and Federal law.

This claim is intended as a relocation of the GAMMA NO. 91 lode mining claim, covering all or a part of the same ground included in the GAMMA NO. 91 lode mining claim. The original location notice and amended location notice(s), if any, for the GAMMA NO. 91 lode mining claim are recorded in the Official Records of Graham County, Arizona, and filed with the Bureau of Land Management, Department of Interior, as follows:

Name of Claim	Date	Recorded Doc	Page	BLM Serial Number
GAMMA NO. 91	12/6/1957	51	463	AMC 67892
GAMMA NO. 91	2/20/1962	81	464	AMC 67892

All of the requirements of law relating to the location of mining claims have been or will be timely complied with by this relocation, but the locator by this relocation does not waive or abandon any rights it may have under and by virtue of said original location.

Relocated, dated and posed on the ground this 19TH day of JULY, 1988. Time: 12:33 P.M.

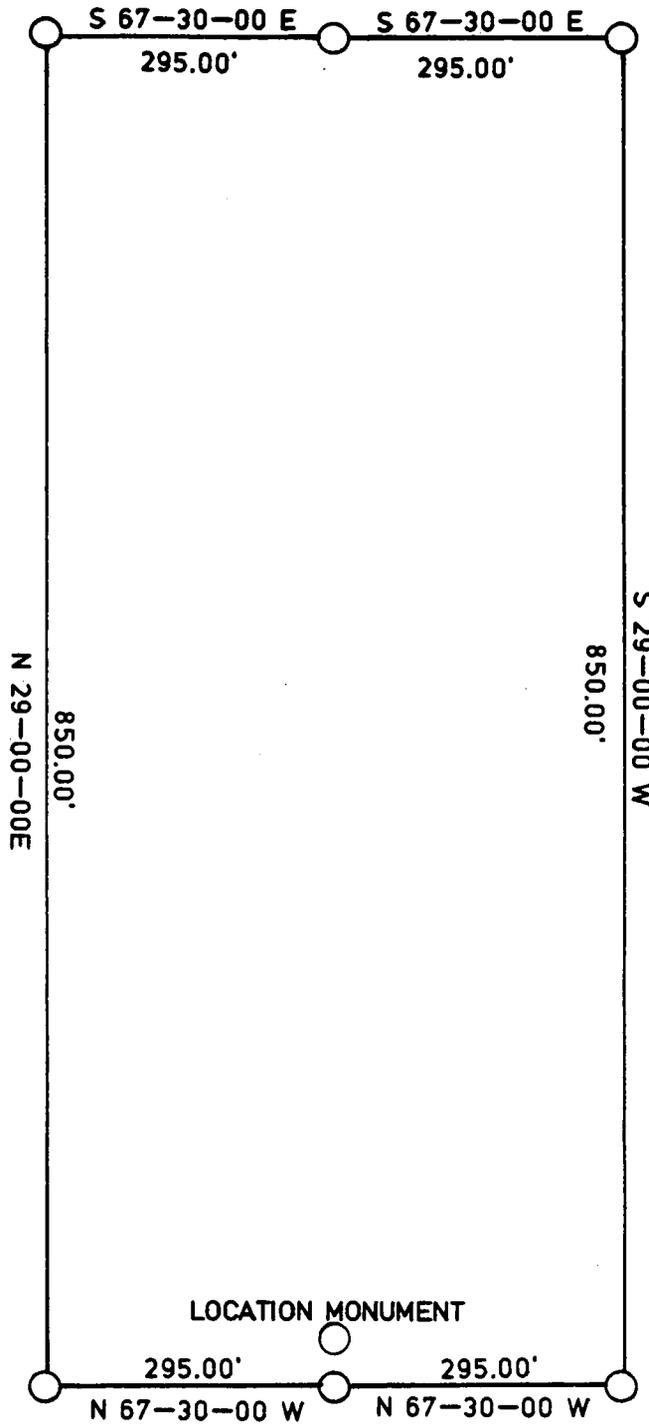
PHELPS DODGE CORPORATION
 Owner

By [Signature]
 Agent

[Signature]
 Witness

A MC 289516

RECEIVED
 B.L.M. AZ STATE OFFICE
 OCT 13 1988
 7:45 A.M.
 PHOENIX, ARIZONA



A-M-C 289516

LOCATION MONUMENT LOCATED APPROXIMATELY 163.28 FEET SOUTH AND 100.27 FEET WEST FROM THE N4 CORNER OF SEC. 18, T 6 S, R 26 E, G&SRM, GRAHAM COUNTY, ARIZONA.
 THE LOCATION MONUMENT, CENTER END MONUMENTS AND CORNER MONUMENTS ARE MARKED 2"X2"X5' WOODEN POSTS.

TITLE <u>GAMMA 91R</u> <u>LODE CLAIM</u> <u>NOTICE OF RELOCATION</u>	PHELPS DODGE CORPORATION ENGINEERING AND GEOLOGICAL SERVICES MORENCI BRANCH Date _____	Drawn by _____
		Scale NONE
		No. _____

RECEIVED
 B.L.M. AZ STATE OFFICE
 OCT 13 1988
 7:45 A.M.
 PHOENIX, ARIZONA



ARIZONA
NOTICE OF RELOCATION
(Lode Claim)

STATE OF ARIZONA, County of Graham, ss Fee \$ 9.00 No. 4100
I hereby certify that the within instrument was filed and recorded at
request of Phelps Dodge 10-11-88 11:15 AM
In Book No. 410 Page 357-8 and indexed in Mining
Witness my hand and official seal this day and year hereinaid.
SHIRLEY ANGLE
COUNTY RECORDER BY Shirley Angle Deputy

Notice is hereby given that Phelps Dodge Corporation, whose mailing address in P. O. Box 187, Morenci, AZ 85540, by its undersigned agent, makes this relocation of the BETA 81R lode mining claim in the Lone Star Mining District, County of Graham, State of Arizona.

The general course of the claim is from North to South, and said claim is locted within the NE & SE Quarter(s) of Section 18, Township 6 South, Range 27 East, Gila and Salt River Meridian, Arizona.

This Notice is posted upon a location monument on the centerline of the claim, said monument being located approximately 2664.58 feet South and 1518.75 feet East from the N 1/4 corner of Section 18, Township 6 South, Range 27 East, G&SRM, Arizona. This claim is 1500 feet in length, running 6 feet in a Northerly direction and 1494 feet in a Southerly direction from said location monument and 600 feet in width (300 feet on either side of the centerline of the claim), forming a claim in the shape of a parallelogram.

Starting at the location monument, thence N20°20'00"E 5.00 feet to the North center end of the claim, thence S67°30'00"E 290.00 feet to the NE corner, thence S20°20'00"W 1490.00 feet, to the SE corner, thence N67°30'00"W 290.00 feet to the South center end, thence N67°30'00"W 290.00 feet to to the SW corner, thence N20°20'00'E 1490.00 feet to the NW corner, thence S67°30'00"E 290.00 feet to the North center end.

The location monument is in Section 18, Township 6 South, Range 27 East, G&SRM, Graham County, Arizona.

The undersigned claims the ground as depicted on the attached map or sketch.

This claim has been monumented in accordance with State and Federal law.

This claim is intended as a relocation of the BETA #81 lode mining claim, covering all or a part ot the same ground included in the BETA #81 lode mining claim. The original location notice and amended location notice(s), if any, for the BETA #81 lode mining claim are recorded in the Official Records of Graham County, Arizona, and filed with the Bureau of Land Management, Department of Interior, as follows:

Name of Claim	Date	Recorded Doc	Page	BLM Serial Number
BETA #81	3/27/1957	46	338	AMC 67864

All of the requirements of law relating to the location of mining claims have been or will be timely complied with by this relocation, but the locator by this relocation does not waive or abandon any rights it may have under and by virtue of said original location.

Relocated, dated and posed on the ground this 20th day of July, 1988. Time: 8:25 A.M.

PHELPS DODGE CORPORATION
Owner

By Ray E. Jensen
Agent

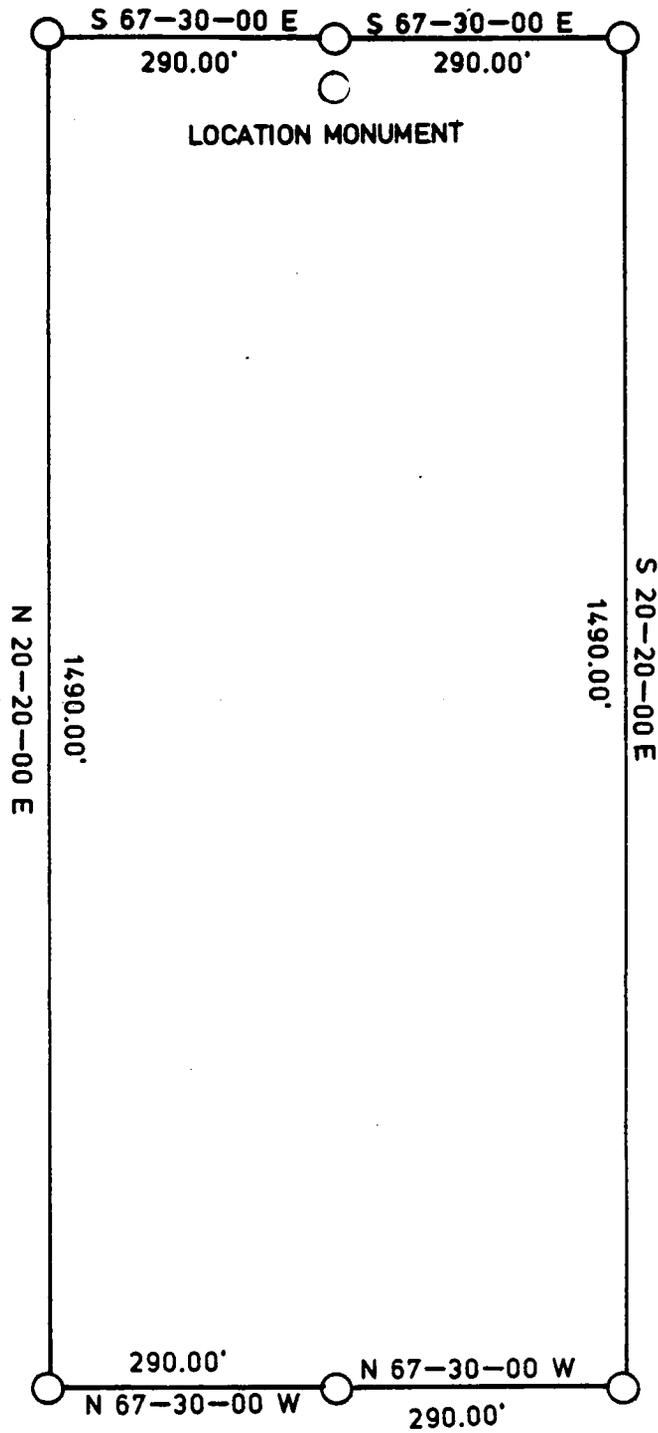
Roderic B. Nelson
Witness

RECEIVED
B.L.M. AZ STATE OFFICE

OCT 13 1988

7:45 A.M.
PHOENIX, ARIZONA

A MC 289517



A MC 289517

LOCATION MONUMENT LOCATED APPROXIMATELY 2664.58 FEET SOUTH AND 1518.75 FEET EAST FROM THE N4 CORNER OF SEC. 18, T 6 S, R 26 E, G&SRM, GRAHAM COUNTY, ARIZONA. THE LOCATION MONUMENT, CENTER END MONUMENTS AND CORNER MONUMENTS ARE MARKED 2'X2'X5' WOODEN POSTS.

TITLE BETA 81R LODE CLAIM NOTICE OF RELOCATION	PHELPS DODGE CORPORATION ENGINEERING AND GEOLOGICAL SERVICES MORENCI BRANCH	Drawn by
		Scale NONE
		No.
	Date	

RECEIVED
B.L.M. AZ STATE OFFICE
OCT 13 1988
7:45 A.M.
PHOENIX, ARIZONA



ARIZONA
GRAHAM COUNTY ARIZONA
NOTICE OF RELOCATION
(Lode Claim)

STATE OF ARIZONA, County of Graham, ss Fee \$ 9.00 No. 4103
I hereby certify that the within instrument was filed and recorded at
request of Phelps Dodge 10-11-88 11:15 AM
In Docket No. 410 Page 363-4 and indexed in MINIT
Witness my hand and official seal the day and year aforesaid.
SHIRLEY ANGLE
COUNTY RECORDER BY Shirley Angle Deputy

Notice is hereby given that Phelps Dodge Corporation, whose mailing address in P. O. Box 187, Morenci, AZ 85540, by its undersigned agent, makes this relocation of the BETA 85R lode mining claim in the Lone Star Mining District, County of Graham, State of Arizona.

The general course of the claim is from North to South, and said claim is located within the NE & SE Quarter(s) of Section 18, Township 6 South, Range 27 East, Gila and Salt River Meridian, Arizona.

This Notice is posted upon a location monument on the centerline of the claim, said monument being located approximately 2219.19 feet South and 939.37 feet East from the N 1/4 corner of Section 18, Township 6 South, Range 27 East, G&SRM, Arizona. This claim is 1500 feet in length, running 6 feet in a Northerly direction and 1494 feet in a Southerly direction from said location monument and 600 feet in width (300 feet on either side of the centerline of the claim), forming a claim in the shape of a parallelogram.

Starting at the location monument, thence N20°20'00"E 5.00 feet to the North center end of the claim, thence S67°30'00"E 277.88 feet to the NE corner, thence S20°20'00"W 1490.00 feet, to the SE corner, thence N67°30'00"W 277.88 feet to the South center end, thence N67°30'00"W 298.00 feet to to the SW corner, thence N20°20'00'E 1490.00 feet to the NW corner, thence S67°30'00"E 298.00 feet to the North center end.

The location monument is in Section 18, Township 6 South, Range 27 East, G&SRM, Graham County, Arizona.

The undersigned claims the ground as depicted on the attached map or sketch.

This claim has been monumented in accordance with State and Federal law.

This claim is intended as a relocation of the BETA #85 lode mining claim, covering all or a part of the same ground included in the BETA #85 lode mining claim. The original location notice and amended location notice(s), if any, for the BETA #85 lode mining claim are recorded in the Official Records of Graham County, Arizona, and filed with the Bureau of Land Management, Department of Interior, as follows:

Name of Claim	Date	Recorded Doc	Page	BLM Serial Number
BETA #85	3/27/1957	46	342	AMC 67868
BETA NO. 85	5/23/1962	83	138	AMC 67868

All of the requirements of law relating to the location of mining claims have been or will be timely complied with by this relocation, but the locator by this relocation does not waive or abandon any rights it may have under and by virtue of said original location.

Relocated, dated and posed on the ground this 20th day of July, 1988. Time: 10:48 AM.

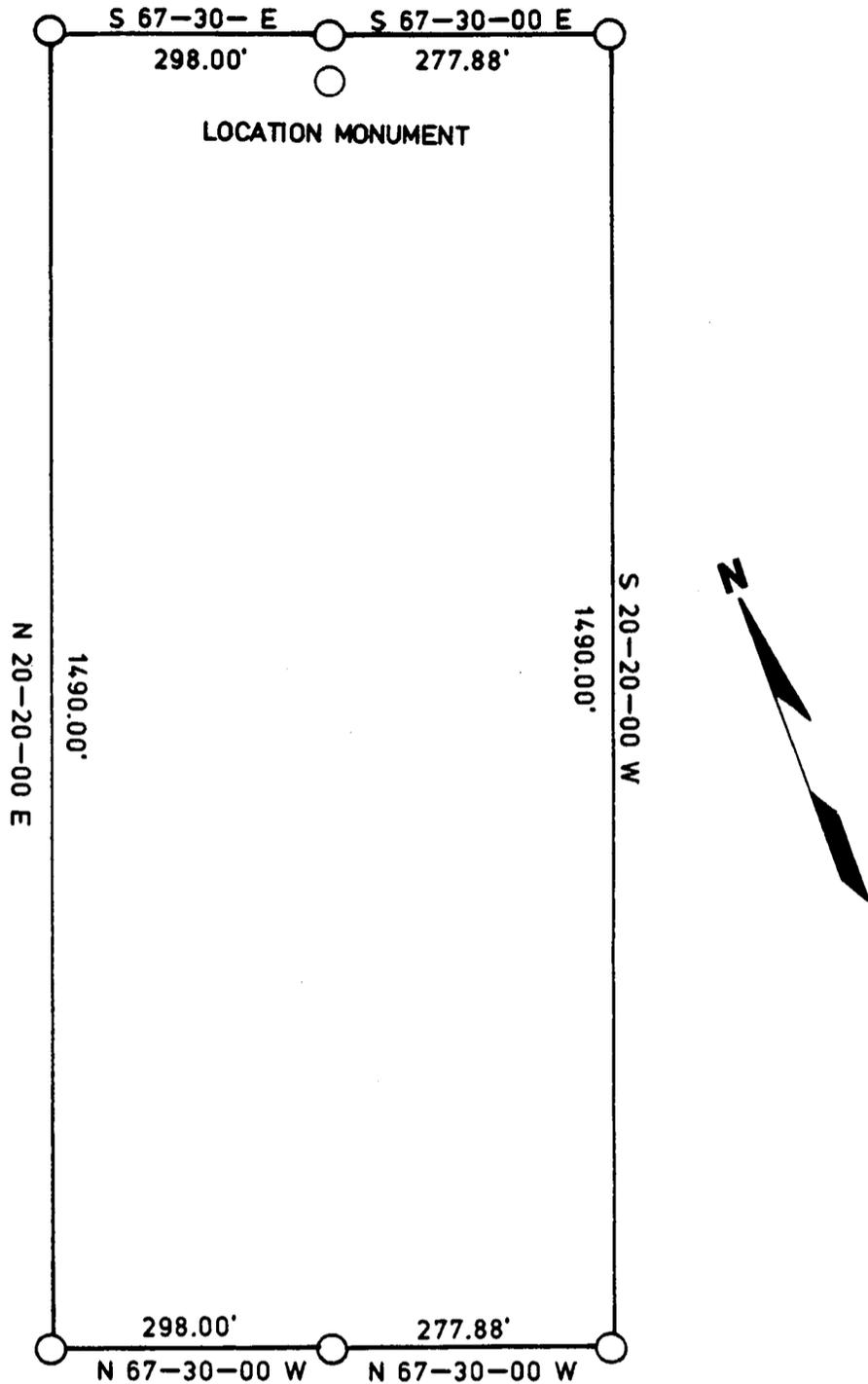
PHELPS DODGE CORPORATION
Owner

By Ray E. Therman
Agent

Gordon B. Adams
Witness

RECEIVED
B.L.M. AZ STATE OFFICE
OCT 13 1988
7:45 A.M.
PHOENIX, ARIZONA

A MC 289518



A MC 289518

LOCATION MONUMENT LOCATED APPROXIMATELY 2219.19 FEET SOUTH AND 939.37' FEET EAST FROM THE N4 CORNER OF SEC. 18, T 6 S, R 26 E, G&SRM, GRAHAM COUNTY, ARIZONA.

THE LOCATION MONUMENT, CENTER END MONUMENTS AND CORNER MONUMENTS ARE MARKED 2"X2"X5' WOODEN POSTS.

TITLE BETA 85R
LODE CLAIM
NOTICE OF RELOCATION

PHELPS DODGE CORPORATION
ENGINEERING AND GEOLOGICAL
SERVICES
 MORENCI BRANCH Date _____

Drawn by _____
 Scale NONE
 No. _____

RECEIVED
 B.L.M. AZ STATE OFFICE

OCT 13 1988

7:45 A.M.
 PHOENIX, ARIZONA



STATE OF ARIZONA, County of Graham, ss Fee \$ 9.00 No. 4105
 I hereby certify that the within instrument was filed and recorded at
 request of Phelps Dodge 10-11-88 11:15 AM
 In Docket No. 410 Page 367-8 and indexed in Mining
 Witness my hand and official seal the day and year aforesaid.
 SHIRLEY ANGLE
 COUNTY RECORDER BY Shirley Angle Deputy

ARIZONA
 NOTICE OF RELOCATION
 (Lode Claim)

Notice is hereby given that Phelps Dodge Corporation, whose mailing address in P. O. Box 187, Morenci, AZ 85540, by its undersigned agent, makes this relocation of the BETA 87R lode mining claim in the Lone Star Mining District, County of Graham, State of Arizona.

The general course of the claim is from North to South, and said claim is locted within the NE Quarter(s) of Section 18, Township 6 South, Range 27 East, Gila and Salt River Meridian, Arizona.

This Notice is posted upon a location monument on the centerline of the claim, said monument being located approximately 1991.11 feet South and 388.74 feet East from the N 1/4 corner of Section 18, Township 6 South, Range 27 East, G&SRM, Arizona. This claim is 1500 feet in length, running 6 feet in a Northerly direction and 1494 feet in a Southerly direction from said location monument and 600 feet in width (300 feet on either side of the centerline of the claim), forming a claim in the shape of a parallelogram.

Starting at the location monument, thence N20°20'00"E 5.00 feet to the North center end of the claim, thence S67°30'00"E 298.00 feet to the NE corner, thence S20°20'00"W 1490.00 feet, to the SE corner, thence N67°30'00"W 298.00 feet to the South center end, thence N67°30'00"W 298.00 feet to to the SW corner, thence N20°20'00'E 1490.00 feet to the NW corner, thence S67°30'00"E 298.00 feet to the North center end.

The location monument is in Section 18, Township 6 South, Range 27 East, G&SRM, Graham County, Arizona.

The undersigned claims the ground as depicted on the attached map or sketch.

This claim has been monumented in accordance with State and Federal law.

This claim is intended as a relocation of the BETA #87 lode mining claim, covering all or a part ot the same ground included in the BETA #87 lode mining claim. The original location notice and amended location notice(s), if any, for the BETA #87 lode mining claim are recorded in the Official Records of Graham County, Arizona, and filed with the Bureau of Land Management, Department of Interior, as follows:

Name of Claim	Date	Recorded Doc	Page	BLM Serial Number
BETA #87	12/6/1957	51	474	AMC 67870

All of the requirements of law relating to the location of mining claims have been or will be timely complied with by this relocation, but the locator by this relocation does not waive or abandon any rights it may have under and by virtue of said original location.

Relocated, dated and posed on the ground this 20th day of July, 1988. Time: 12:07 P.M.

PHELPS DODGE CORPORATION
 Owner

By Ray E. Thresher
 Agent
Norden A. Helmer
 Witness

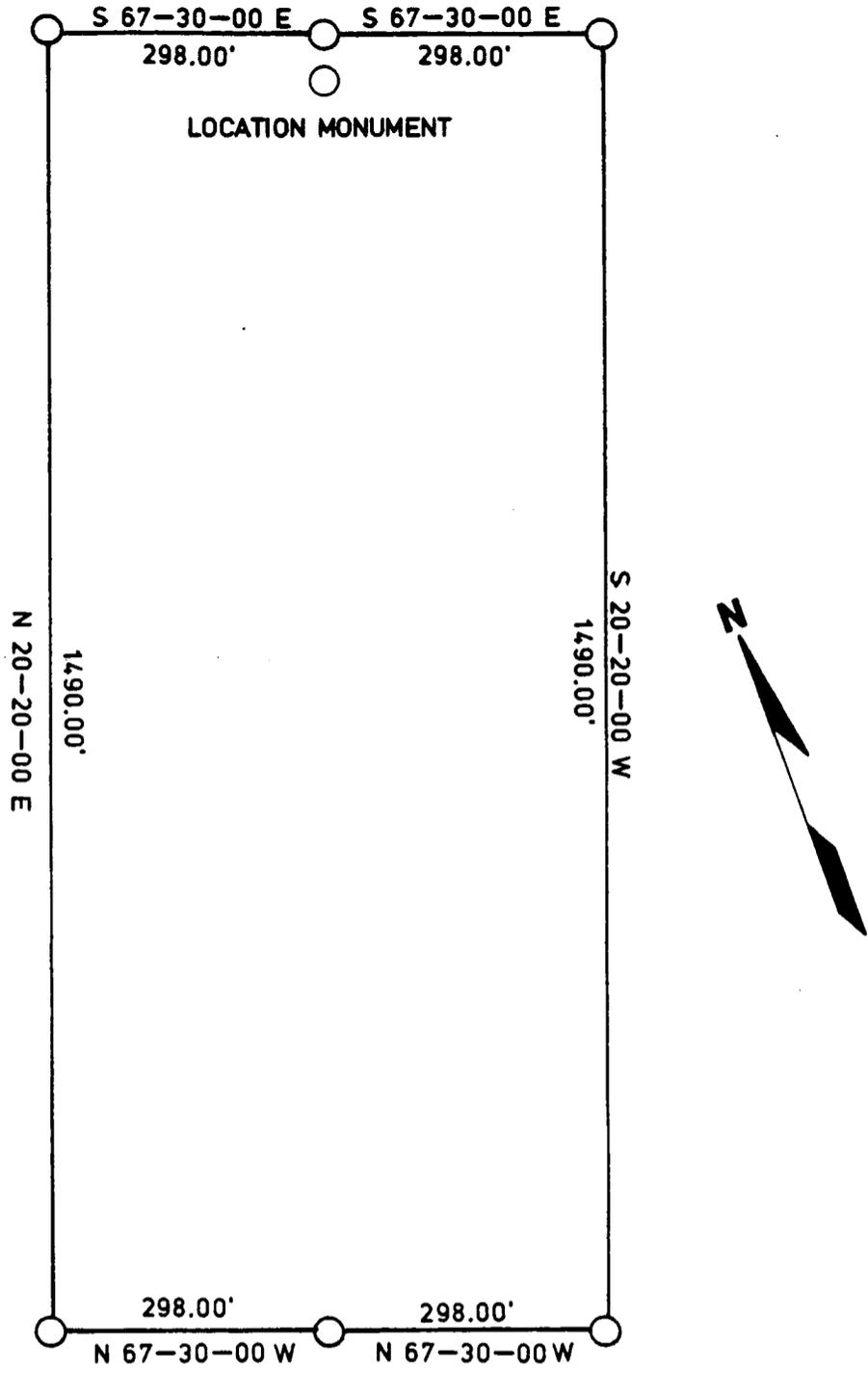
RECEIVED
 B.L.M. AZ STATE OFFICE

OCT 13 1988

7:45 A.M.
 PHOENIX, ARIZONA

A MC 289519

A MC 289519



LOCATION MONUMENT LOCATED APPROXIMATELY 1991.11 FEET SOUTH AND 388.74 FEET EAST FROM THE N4 CORNER OF SEC. 18, T 6 S, R 26 E, G&SRM, GRAHAM COUNTY, ARIZONA.
 THE LOCATION MONUMENT, CENTER END MONUMENTS AND CORNER MONUMENTS ARE MARKED 2"X2"X5' WOODEN POSTS.

TITLE <u>BETA 87R</u> <u>LODE CLAIM</u> <u>NOTICE OF RELOCATION</u>	PHELPS DODGE CORPORATION ENGINEERING AND GEOLOGICAL SERVICES MORENCI BRANCH Date _____	Drawn by
		Scale NONE
		No.

RECEIVED
 B.L.M. AZ STATE OFFICE
 OCT 13 1988
 7:45 A.M.
 PHOENIX, ARIZONA



ARIZONA
NOTICE OF RELOCATION
(Lode Claim)

STATE OF ARIZONA, County of Graham Fee \$ 9.00 No. _____
I hereby certify that the within instrument was filed and recorded at
request of Phelps Dodge 10-11-88 11:15 AM
In Docket No. 410 Page 371-2 and indexed in Mining
Witness my hand and official seal this day and year aforesaid.
SHIRLEY ANGLE
COUNTY RECORDER

Notice is hereby given that Phelps Dodge Corporation, whose
mailing address in P. O. Box 187, Morenci, AZ 85540, by its
authorized agent, makes this relocation of the BETA 89R lode
claim in the Lone Star Mining District, County of Graham,
State of Arizona.

The general course of the claim is from North to South, and
said claim is located within the NE Quarter(s) of Section 18,
Township 6 South, Range 27 East, Gila and Salt River Meridian,
Arizona.

This Notice is posted upon a location monument on the
centerline of the claim, said monument being located approxi-
mately 1775.32 feet South and 132.22 feet West from the N 1/4
corner of Section 18, Township 6 South, Range 27 East, G&SRM,
Arizona. This claim is 1500 feet in length, running 6 feet in a
northerly direction and 1494 feet in a southerly direction from
said location monument and 600 feet in width (300 feet on either
side of the centerline of the claim), forming a claim in the
shape of a parallelogram.

Starting at the location monument, thence N20°20'00"E 5.00
feet to the North center end of the claim, thence S67°30'00"E
265.89 feet to the NE corner, thence S20°20'00"W 1490.00 feet, to
the SE corner, thence N67°30'00"W 265.89 feet to the South center
end, thence N67°30'00"W 290.00 feet to the SW corner, thence
N20°20'00"E 1490.00 feet to the NW corner, thence S67°30'00"E
290.00 feet to the North center end.

The location monument is in Section 18, Township 6 South,
Range 27 East, G&SRM, Graham County, Arizona.

The undersigned claims the ground as depicted on the
attached map or sketch.

This claim has been monumented in accordance with State and
Federal law.

This claim is intended as a relocation of the BETA #89 lode
mining claim, covering all or a part of the same ground included
in the BETA #89 lode mining claim. The original location notice
and amended location notice(s), if any, for the BETA #89 lode
mining claim are recorded in the Official Records of Graham
County, Arizona, and filed with the Bureau of Land Management,
Department of Interior, as follows:

Name of Claim	Date	Recorded Doc	Page	BLM Serial Number
BETA #89	3/27/1957	46	346	AMC 67872

All of the requirements of law relating to the location of
mining claims have been or will be timely complied with by this
relocation, but the locator by this relocation does not waive or
abandon any rights it may have under and by virtue of said
original location.

Relocated, dated and posed on the ground this 20th day of
July, 1988. Time: 12:43 P.M.

PHELPS DODGE CORPORATION
Owner

By Ray E. Thessier
Agent
Sarda B. Palma
Witness

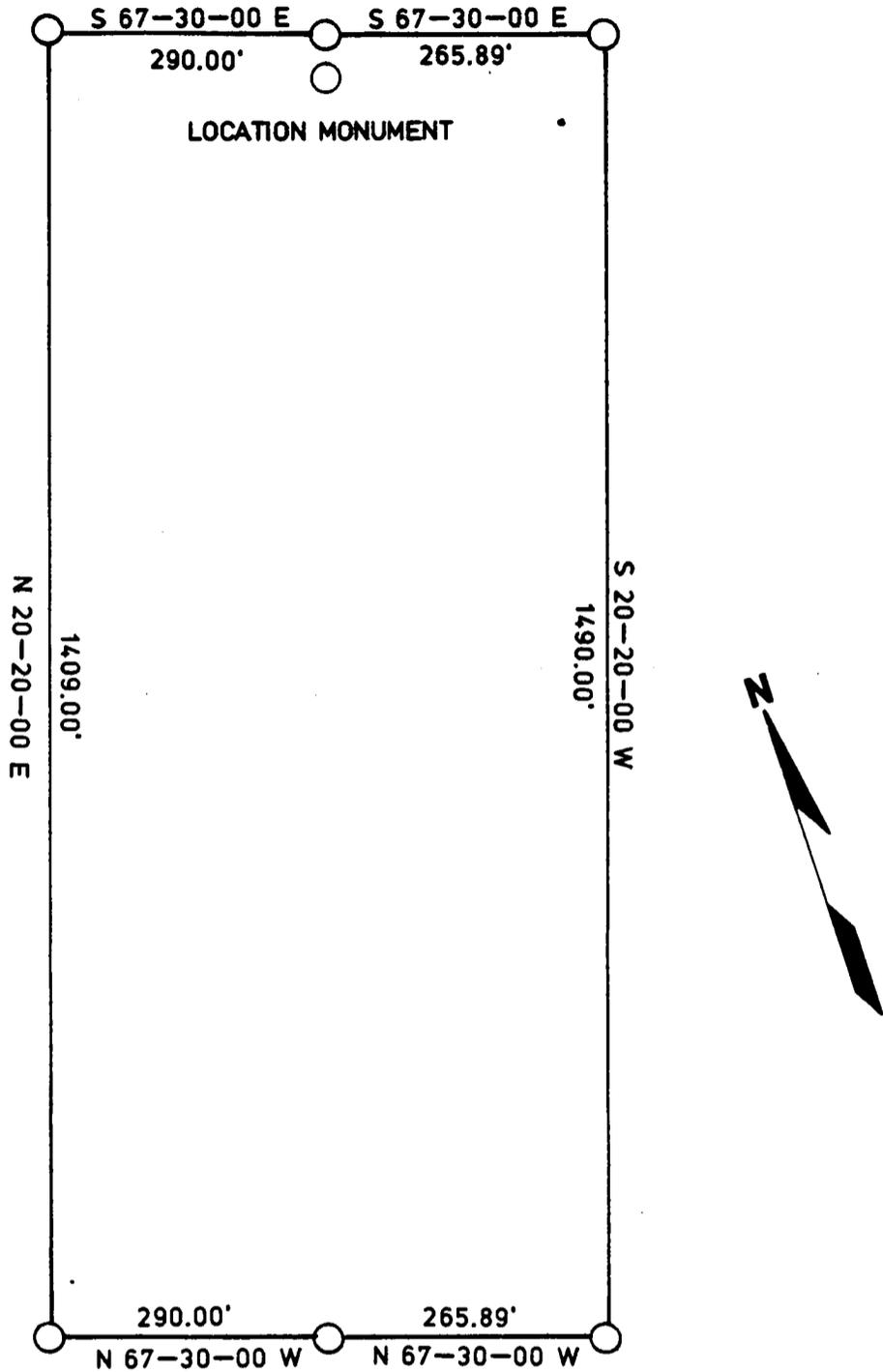
A MC 289520

RECEIVED
B.L.M. AZ STATE OFFICE

OCT 13 1988

7:45 A.M.
PHOENIX, ARIZONA

A MC 289520



LOCATION MONUMENT LOCATED APPROXIMATELY 1775.32' FEET SOUTH AND 132.22 FEET WEST FROM THE N4 CORNER OF SEC. 18, T 6 S, R 26 E, G&SRM, GRAHAM COUNTY, ARIZONA.

THE LOCATION MONUMENT, CENTER END MONUMENTS AND CORNER MONUMENTS ARE MARKED 2"X2"X5' WOODEN POSTS.

TITLE	BETA 89R	PHELPS DODGE CORPORATION ENGINEERING AND GEOLOGICAL SERVICES MORENCI BRANCH	Drawn by
	LODE CLAIM		Scale NONE
	NOTICE OF RELOCATION		No.
		Date	

RECEIVED
B.L.M. AZ STATE OFFICE

OCT 13 1988

7:45 A.M.
PHOENIX, ARIZONA



ARIZONA
NOTICE OF RELOCATION
(Lode Claim)

STATE OF ARIZONA, County of Graham, ss Fee \$ 9.00 No. 4108
I hereby certify that the within instrument was filed and recorded at
request of Phelps Dodge 10-11-88 11:15 AM
In Book No. 410 Page 373-4 and indexed in Mining
Witness my hand and official seal this day and year aforesaid:
SHIRLEY ANGLE
COUNTY RECORDER BY Shirley Angle Deputy

Notice is hereby given that Phelps Dodge Corporation, whose mailing address in P. O. Box 187, Morenci, AZ 85540, by its undersigned agent, makes this relocation of the BETA 90R lode mining claim in the Lone Star Mining District, County of Graham, State of Arizona.

The general course of the claim is from North to South, and said claim is located within the NW & NE Quarter(s) of Section 18, Township 6 South, Range 27 East, Gila and Salt River Meridian, Arizona.

This Notice is posted upon a location monument on the centerline of the claim, said monument being located approximately 1765.94 feet South and 128.75 feet West from the N 1/4 corner of Section 18, Township 6 South, Range 27 East, G&SRM, Arizona. This claim is 1500 feet in length, running 6 feet in a Southerly direction and 1494 feet in a Northerly direction from said location monument and 600 feet in width (300 feet on either side of the centerline of the claim), forming a claim in the shape of a parallelogram.

Starting at the location monument, thence S20°20'00"W 5.00 feet to the South center end of the claim, thence N67°30'00"W 290.00 feet to the SW corner, thence N20°20'00"E 1492.66 feet, to the NW corner, thence S67°30'00"E 290.00 feet to the North center end, thence S67°30'00"E 265.89 feet to the NE corner, thence S20°20'00'W 1492.66 feet to the SE corner, thence N67°30'00"W 265.89 feet to the South center end.

The location monument is in Section 18, Township 6 South, Range 27 East, G&SRM, Graham County, Arizona.

The undersigned claims the ground as depicted on the attached map or sketch.

This claim has been monumented in accordance with State and Federal law.

This claim is intended as a relocation of the BETA #90 lode mining claim, covering all or a part of the same ground included in the BETA #90 lode mining claim. The original location notice and amended location notice(s), if any, for the BETA #90 lode mining claim are recorded in the Official Records of Graham County, Arizona, and filed with the Bureau of Land Management, Department of Interior, as follows:

Name of Claim	Date	Recorded Doc	Page	BLM Serial Number
BETA #90	3/27/1957	46	347	AMC 67873

All of the requirements of law relating to the location of mining claims have been or will be timely complied with by this relocation, but the locator by this relocation does not waive or abandon any rights it may have under and by virtue of said original location.

Relocated, dated and posed on the ground this 20th day of July, 1988. Time: 12:40 P.M.

PHELPS DODGE CORPORATION
Owner

By Ray E. Theriault
Agent

Sandra B. Helmer
Witness

RECEIVED
B.L.M. AZ STATE OFFICE

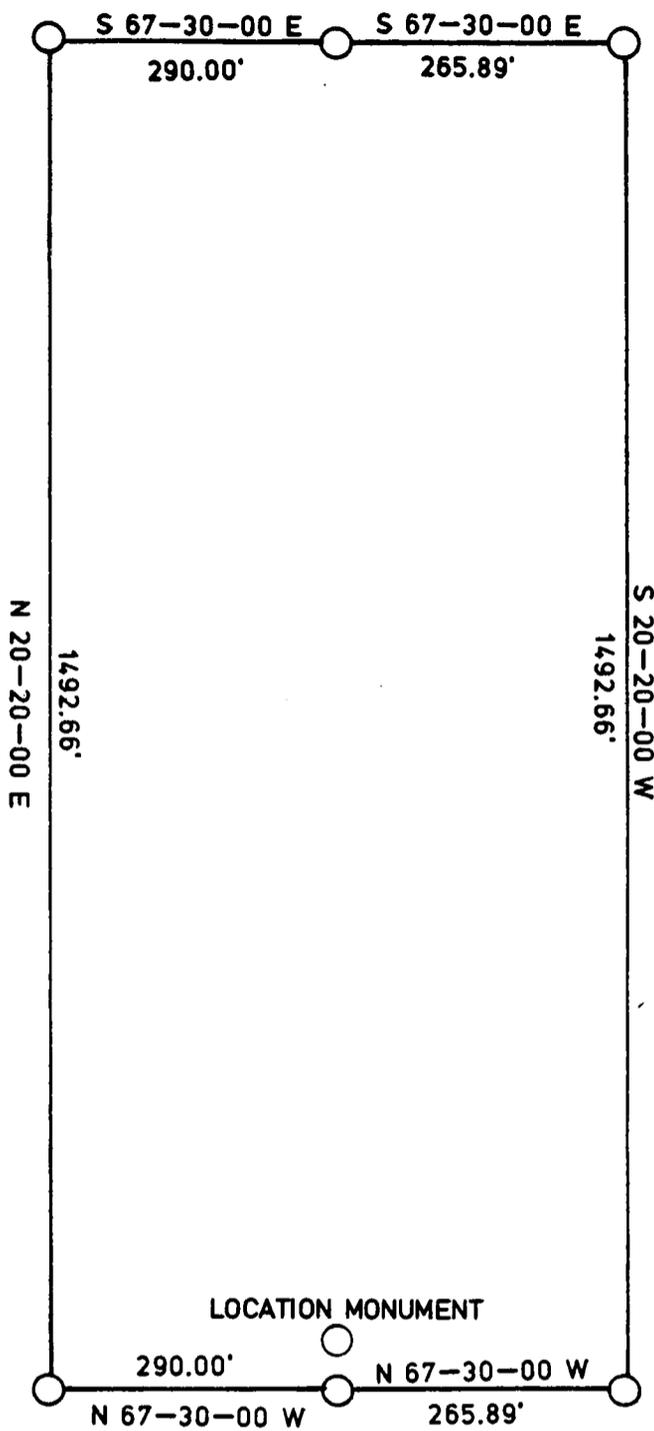
OCT 13 1988

7:45 A.M.
PHOENIX, ARIZONA

BOOK 410 PAGE 373

A MC 289521

A MC 289521



LOCATION MONUMENT LOCATED APPROXIMATELY 1765.94 FEET SOUTH AND 128.75 FEET WEST FROM THE N4 CORNER OF SEC.18, T 6 S, R 26 E, G&SRM, GRAHAM COUNTY, ARIZONA.

THE LOCATION MONUMENT, CENTER END MONUMENTS AND CORNER MONUMENTS ARE MARKED 2"X2"X5' WOODEN POSTS.

TITLE BETA 90R
LODE CLAIM
NOTICE OF RELOCATION

PHELPS DODGE CORPORATION
ENGINEERING AND GEOLOGICAL
SERVICES
 MORENCI BRANCH Date _____

Drawn by _____
 Scale NONE
 No. _____

RECEIVED
 B.L.M. AZ STATE OFFICE

OCT 13 1988

7:45 A.M.
 PHOENIX, ARIZONA



ARIZONA
NOTICE OF RELOCATION
(Lode Claim)

STATE OF ARIZONA, County of Graham, ss Fee \$ 9.00 No. 4109
I hereby certify that the within instrument was filed and recorded at
request of Phelps Dodge 10-11-88 11:15 AM
In District No. 410 Page 375-6 and indexed in Minin
Witness my hand and official seal this day and year aforesaid:
SHIRLEY ANGLE
COUNTY RECORDER BY *Shirley Angle* Deputy

Notice is hereby given that Phelps Dodge Corporation, whose mailing address in P. O. Box 187, Morenci, AZ 85540, by its undersigned agent, makes this relocation of the BETA 92R lode mining claim in the Lone Star Mining District, County of Graham, State of Arizona.

The general course of the claim is from North to South, and said claim is located within the NW & NE Quarter(s) of Section 18, Township 6 South, Range 27 East, Gila and Salt River Meridian, Arizona.

This Notice is posted upon a location monument on the centerline of the claim, said monument being located approximately 1543.99 feet South and 664.60 feet West from the N 1/4 corner of Section 18, Township 6 South, Range 27 East, G&SRM, Arizona. This claim is 1500 feet in length, running 6 feet in a Southerly direction and 1494 feet in a Northerly direction from said location monument and 600 feet in width (300 feet on either side of the centerline of the claim), forming a claim in the shape of a parallelogram.

Starting at the location monument, thence S20°20'00"W 5.00 feet to the South center end of the claim, thence N67°30'00"W 290.00 feet to the SW corner, thence N20°20'00"E 1492.66 feet, to the NW corner, thence S67°30'00"E 290.00 feet to the North center end, thence S67°30'00"E 290.00 feet to to the NE corner, thence S20°20'00'W 1492.66 feet to the SE corner, thence N67°30'00"W 290.00 feet to the South center end.

The location monument is in Section 18, Township 6 South, Range 27 East, G&SRM, Graham County, Arizona.

The undersigned claims the ground as depicted on the attached map or sketch.

This claim has been monumented in accordance with State and Federal law.

This claim is intended as a relocation of the BETA #92 lode mining claim, covering all or a part of the same ground included in the BETA #92 lode mining claim. The original location notice and amended location notice(s), if any, for the BETA #92 lode mining claim are recorded in the Official Records of Graham County, Arizona, and filed with the Bureau of Land Management, Department of Interior, as follows:

Name of Claim	Date	Recorded Doc	Page	BLM Serial Number
BETA #92	3/27/1957	46	349	AMC 67874

All of the requirements of law relating to the location of mining claims have been or will be timely complied with by this relocation, but the locator by this relocation does not waive or abandon any rights it may have under and by virtue of said original location.

Relocated, dated and posed on the ground this 21st day of July, 1988. Time: 11:40 A.M.

PHELPS DODGE CORPORATION
Owner

By Ray E. Thomson
Agent

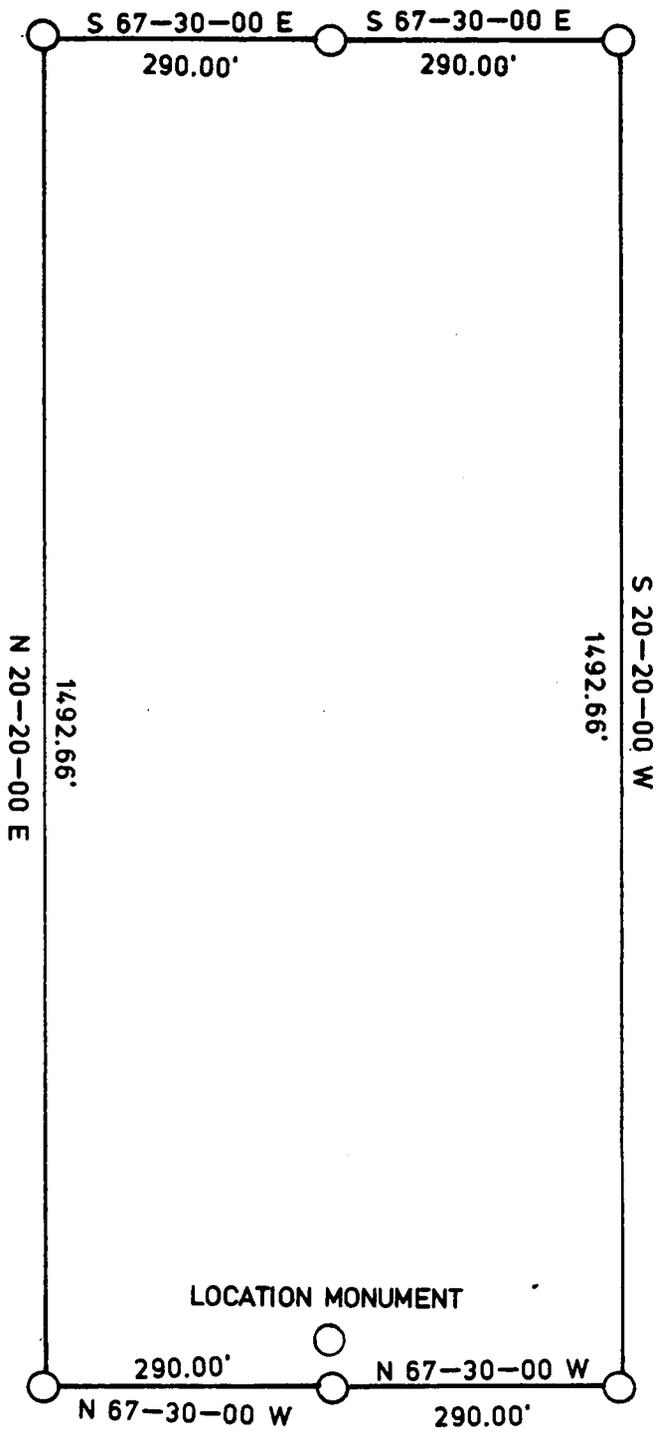
Roderic B. Halme
Witness

A MC 289522

RECEIVED
B.L.M. AZ STATE OFFICE

OCT 13 1988

7:45 A.M.
PHOENIX, ARIZONA



LOCATION MONUMENT LOCATED APPROXIMATELY 1543.99 FEET SOUTH AND 664.60 FEET WEST FROM THE N4 CORNER OF SEC. 18, T 6 S, R 26 E, G&SRM, GRAHAM COUNTY, ARIZONA.

THE LOCATION MONUMENT, CENTER END MONUMENTS AND CORNER MONUMENTS ARE MARKED 2"X2"X5' WOODEN POSTS.

TITLE BETA 92R
LODE CLAIM
NOTICE OF RELOCATION

PHELPS DODGE CORPORATION
ENGINEERING AND GEOLOGICAL
SERVICES
 MORENCI BRANCH Date _____

Drawn by _____
 Scale NONE
 No. _____

RECEIVED
 B.L.M. AZ STATE OFFICE

OCT 13 1988

7:45 A.M.
 PHOENIX, ARIZONA

A

M

C

2

8

9

5

2

3

THRU

2

8

9

5

28

DEAD



ARIZONA
NOTICE OF RELOCATION
(Lode Claim)

STATE OF ARIZONA, County of Graham, ss Fee \$ 9.00 4110 No. _____
 Instrument was filed and recorded at
 Phelps Dodge 10-11-88 11:15 AM
 In Book 410 Page 377-8 and indexed in Mining
 Witness my hand and official seal this day and year first.
 SHIRLEY ANGLE
 COUNTY RECORDER BY *Shirley Angle* Deputy

Notice is hereby given that Phelps Dodge Corporation, whose mailing address in P. O. Box 187, Morenci, AZ 85540, by its undersigned agent, makes this relocation of the BETA 94R lode mining claim in the Lone Star Mining District, County of Graham, State of Arizona.

The general course of the claim is from North to South, and said claim is locted within the NW Quarter(s) of Section 18, Township 6 South, Range 27 East, Gila and Salt River Meridian, Arizona.

This Notice is posted upon a location monument on the centerline of the claim, said monument being located approximately 1375.69 feet South and 1071.10 feet West from the N 1/4 corner of Section 18, Township 6 South, Range 27 East, G&SRM, Arizona. This claim is 360 feet in length, running 6 feet in a Southerly direction and 354 feet in a Northerly direction from said location monument and 320 feet in width (160 feet on either side of the centerline of the claim), forming a claim in the shape of a parallelogram.

Starting at the location monument, thence S20°20'00"W 5.00 feet to the South center end of the claim, thence N67°30'00"W 150.00 feet to the SW corner, thence N20°20'00"E 350.00 feet, to the NW corner, thence S67°30'00"E 150.00 feet to the North center end, thence S67°30'00"E 150.00 feet to to the NE corner, thence S20°20'00'W 350.00 feet to the SE corner, thence N67°30'00"W 150.00 feet to the South center end.

The location monument is in Section 18, Township 6 South, Range 27 East, G&SRM, Graham County, Arizona.

The undersigned claims the ground as depicted on the attached map or sketch.

This claim has been monumented in accordance with State and Federal law.

This claim is intended as a relocation of the BETA #92 lode mining claim, covering all or a part ot the same ground included in the BETA #92 lode mining claim. The original location notice and amended location notice(s), if any, for the BETA #92 lode mining claim are recorded in the Official Records of Graham County, Arizona, and filed with the Bureau of Land Management, Department of Interior, as follows:

Name of Claim	Date	Recorded Doc	Page	BLM Serial Number
BETA #92	3/27/1957	46	349	AMC 67874

All of the requirements of law relating to the location of mining claims have been or will be timely complied with by this relocation, but the locator by this relocation does not waive or abandon any rights it may have under and by virtue of said original location.

Relocated, dated and posed on the ground this 21st day of July, 1988. Time: 11:50 A.M.

PHELPS DODGE CORPORATION
Owner

By Ray E. Thessier
Agent
Arden S. Helmer
Witness

RECEIVED
B.L.M. AZ STATE OFFICE

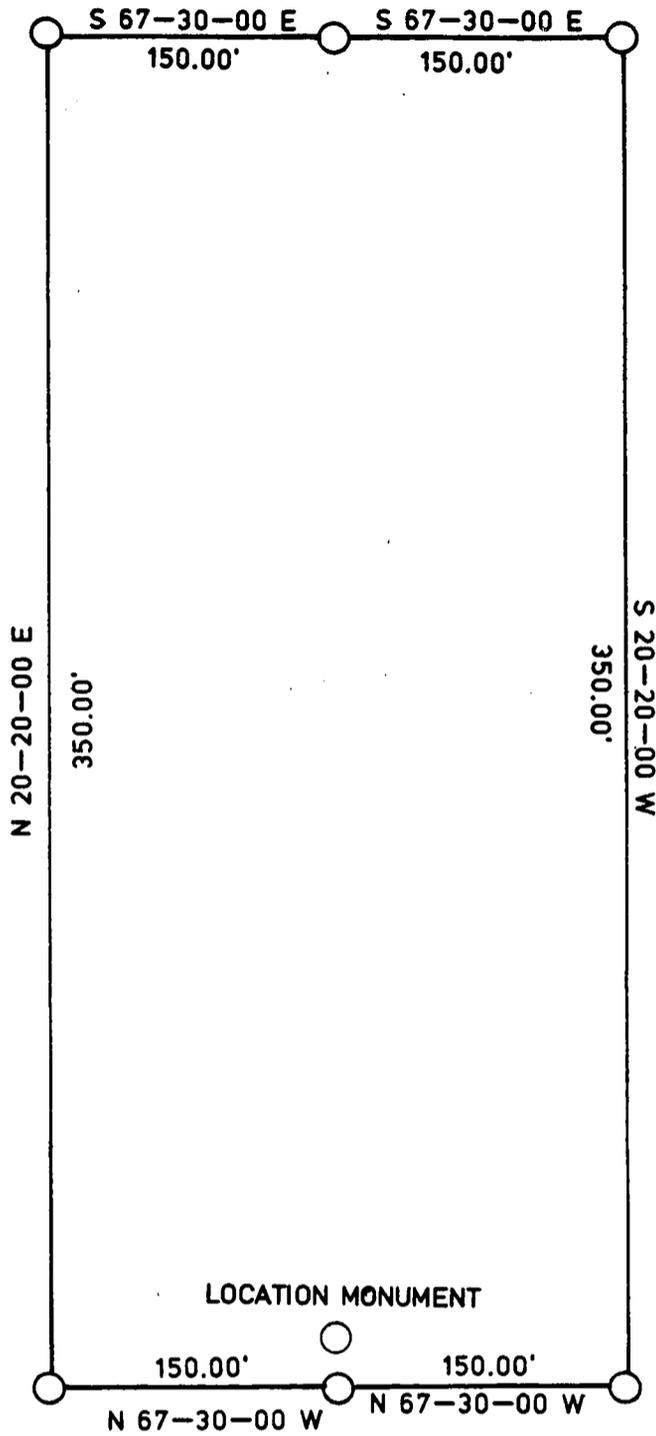
OCT 13 1988

7:45 A.M.
PHOENIX, ARIZONA

BOOK 410 PAGE 377

A MC 289523

A MC 289529



LOCATION MONUMENT LOCATED APPROXIMATELY 1375.69 FEET SOUTH AND 1071.10 FEET WEST FROM THE N4 CORNER OF SEC. 18, T 6 S, R 26 E, G&SRM, GRAHAM COUNTY, ARIZONA.

THE LOCATION MONUMENT, CENTER END MONUMENTS AND CORNER MONUMENTS ARE MARKED 2"X2"X5' WOODEN POSTS.

TITLE <u>BETA 94R</u> <u>LODE CLAIM</u> <u>NOTICE OF RELOCATION</u>	PHELPS DODGE CORPORATION ENGINEERING AND GEOLOGICAL SERVICES MORENCI BRANCH Date _____	Drawn by _____
		Scale NONE
		No. _____

RECEIVED
B.L.M. AZ STATE OFFICE

OCT 13 1988

7:45 A.M.
PHOENIX, ARIZONA

ARIZONA
NOTICE OF RELOCATION
(Lode Claim)

Notice is hereby given that Phelps Dodge Corporation, whose mailing address in P. O. Box 187, Morenci, AZ 85540, by its undersigned agent, makes this relocation of the Consolidated Metals No 6 R lode mining claim in the Lone Star Mining District, County of Graham, State of Arizona.

The general course of the claim is from North to South, and said claim is locted within the NE & SE Quarter's of Section 12, Township 7 South, Range 26 East, Gila and Salt River Meridian, Arizona.

This Notice is posted upon a location monument on the centerline of the claim, said monument being located approximately 641.63 feet North and 423.96 feet West from the E 1/4 corner of Section 12, Township 6 South, Range 26 East, G&SRM, Arizona. This claim is 1500 feet in length, running 1495 feet in a southerly direction and 5 feet in a northerly direction from said location monument and 600 feet in width (300 feet on either side of the centerline of the claim), forming a claim in the shape of a parallelogram.

Starting at the location monument, thence N 0°55'30"W 5.00 feet to the North center end of the claim, thence N88°01'30E 300.00 feet to the NE corner, thence S 0°55'30"E 1499.50 feet, to the SE corner, thence S88°01'30"W 300.00 feet to the South center end, thence S88°01'30"W 300.00 feet to to the SW corner, thence N 0°55'30'W 1499.50 feet to the NW corner, thence N88°01'30"E 300.00 feet to the North center end.

The location monument is in Section 12, Township 6 South, Range 26 East, G&SRM, Graham County, Arizona.

The undersigned claims the ground as depicted on the attached map or sketch.

This claim has been monumented in accordance with State and Federal law.

This claim is intended as a relocation of the Consolidated Metals No. 6 lode mining claim, covering all or a part ot the same ground included in the Consolidated Metals No. 6 lode mining claim. The original location notice and amended location notice(s), if any, for the Consolidated Metals No. 6 lode mining claim are recorded in the Official Records of Graham County, Arizona, and filed with the Bureau of Land Management, Department of Interior, as follows:

Name of Claim	Recorded Date	Doc Page	BLM Serial Number
Consolidated Metals No. 6	2/3/1940	31 583	AMC 67621

All of the requirements of law relating to the location of mining claims have been or will be timely complied with by this relocation, but the locator by this relocation does not waive or abandon any rights it may have under and by virtue of said original location.

Relocated, dated and posed on the ground this 27th day of August, 1988. Time: 10:32 AM.

PHELPS DODGE CORPORATION
Owner

By Ray E. Thurman
Agent

Sada B. Holme
Witness

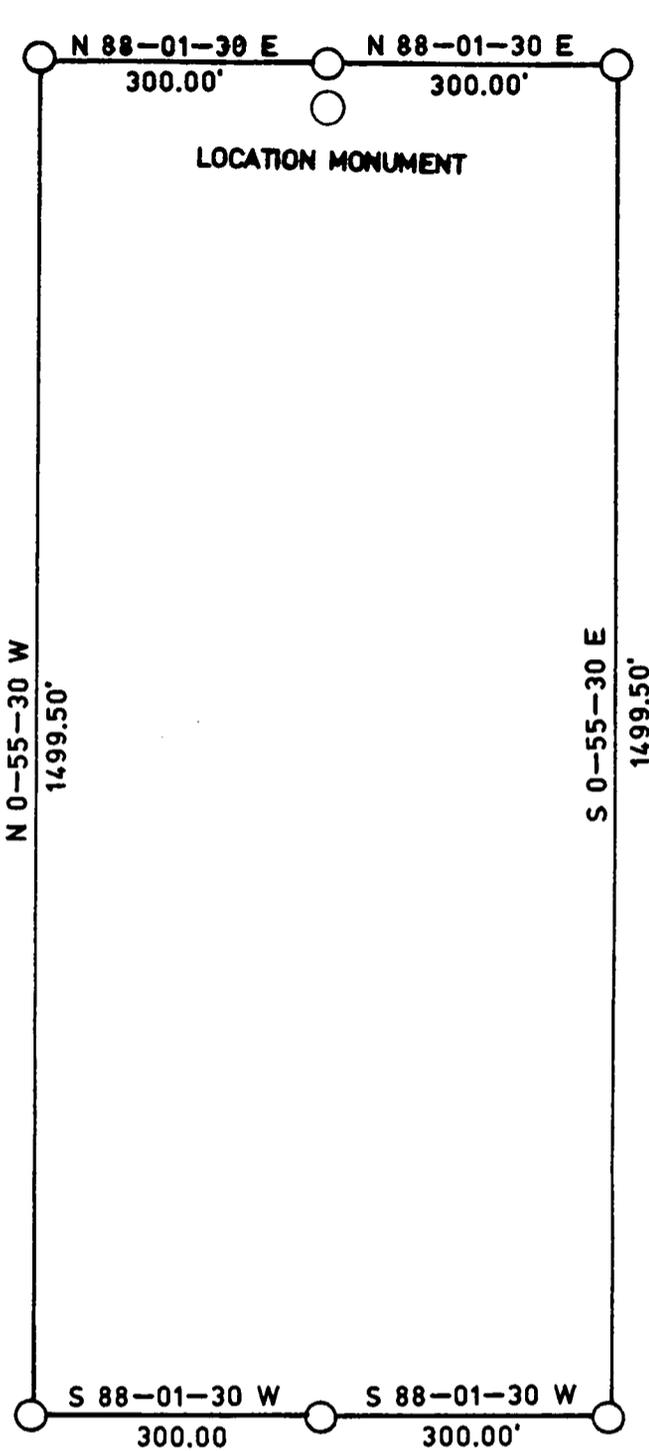
STATE OF ARIZONA, County of Graham, ss Fee \$ 9.00 No. 4136
I hereby certify that the within instrument was filed and recorded at request of PD 10-11-88 11:15 AM
In Docket No. 410 Page 429-30 and indexed in Mining
Witness my hand and official seal the day and year aforesaid.
SHIRLEY ANGLE
COUNTY RECORDER BY Shirley Angle



DOCKET 410 PAGE 429

RECEIVED
BLM AZ STATE OFFICE
OCT 13 1988
7:45 A.M.
PHOENIX, ARIZONA

A MC 289524



A MC 289524

LOCATION MONUMENT LOCATED APPROXIMATELY 641.63 FEET NORTH AND 423.96 FEET WEST FROM THE E 1/4 CORNER OF SEC. 12, T 6 S, R 26 E, G&SRM, GRAHAM COUNTY, ARIZONA.

THE LOCATION MONUMENT, CENTER END MONUMENTS AND CORNER MONUMENTS ARE MARKED 2"X2"X5' WOODEN POSTS.

TITLE CONSOLIDATED METALS NO. 6R
LODE CLAIM
NOTICE OF RELOCATION

PHELPS DODGE CORPORATION
ENGINEERING AND GEOLOGICAL
SERVICES
 MORENCI BRANCH Date _____

Drawn by _____
 Scale NONE
 No. _____

RECEIVED
 B.L.M. AZ STATE OFFICE

OCT 13 1988

7:45 A.M.
 PHOENIX, ARIZONA

ARIZONA
NOTICE OF RELOCATION
(Lode Claim)

Notice is hereby given that Phelps Dodge Corporation, whose mailing address in P. O. Box 187, Morenci, AZ 85540, by its undersigned agent, makes this relocation of the Consolidated Metals No 7 R lode mining claim in the Lone Star Mining District, County of Graham, State of Arizona.

The general course of the claim is from North to South, and said claim is locted within the NE & SE Quarter's of Section 12, Township 7 South, Range 26 East, Gila and Salt River Meridian, Arizona.

This Notice is posted upon a location monument on the centerline of the claim, said monument being located approximately 620.96 feet North and 1023.60 feet West from the E 1/4 corner of Section 12, Township 6 South, Range 26 East, G&SRM, Arizona. This claim is 1500 feet in length, running 1495 feet in a southerly direction and 5 feet in a northerly direction from said location monument and 600 feet in width (300 feet on either side of the centerline of the claim), forming a claim in the shape of a parallelogram.

Starting at the location monument, thence N 0°55'30"W 5.00 feet to the North center end of the claim, thence N88°01'30E 300.00 feet to the NE corner, thence S 0°55'30"E 1499.50 feet, to the SE corner, thence S88°01'30"W 300.00 feet to the South center end, thence S88°01'30"W 300.00 feet to to the SW corner, thence N 0°55'30'W 1499.50 feet to the NW corner, thence N88°01'30"E 300.00 feet to the North center end.

The location monument is in Section 12, Township 6 South, Range 26 East, G&SRM, Graham County, Arizona.

The undersigned claims the ground as depicted on the attached map or sketch.

This claim has been monumented in accordance with State and Federal law.

This claim is intended as a relocation of the Consolidated Metals No. 7 lode mining claim, covering all or a part ot the same ground included in the Consolidated Metals No. 7 lode mining claim. The original location notice and amended location notice(s), if any, for the Consolidated Metals No.7 lode mining claim are recorded in the Official Records of Graham County, Arizona, and filed with the Bureau of Land Management, Department of Interior, as follows:

Name of Claim	Recorded Date	Doc Page	BLM Serial Number
Consolidated Metals No. 7	2/3/1940	31 584	AMC 67622

All of the requirements of law relating to the location of mining claims have been or will be timely complied with by this relocation, but the locator by this relocation does not waive or abandon any rights it may have under and by virtue of said original location.

Relocated, dated and posed on the ground this 8th day of August, 1988. Time: 10:18 AM.

PHELPS DODGE CORPORATION
Owner

By Ray E. Hession
Agent

Irada A. Holman
Witness

RECEIVED
B.L.M. AZ STATE OFFICE

STATE OF ARIZONA, County of Graham, ss Fee \$ 9.00 No. 4137

I hereby certify that the within instrument was filed and recorded at request of Phelps Dodge 10-11-88 11:15 AM

In Docket No. 410 Page 431-2 and indexed in Mining

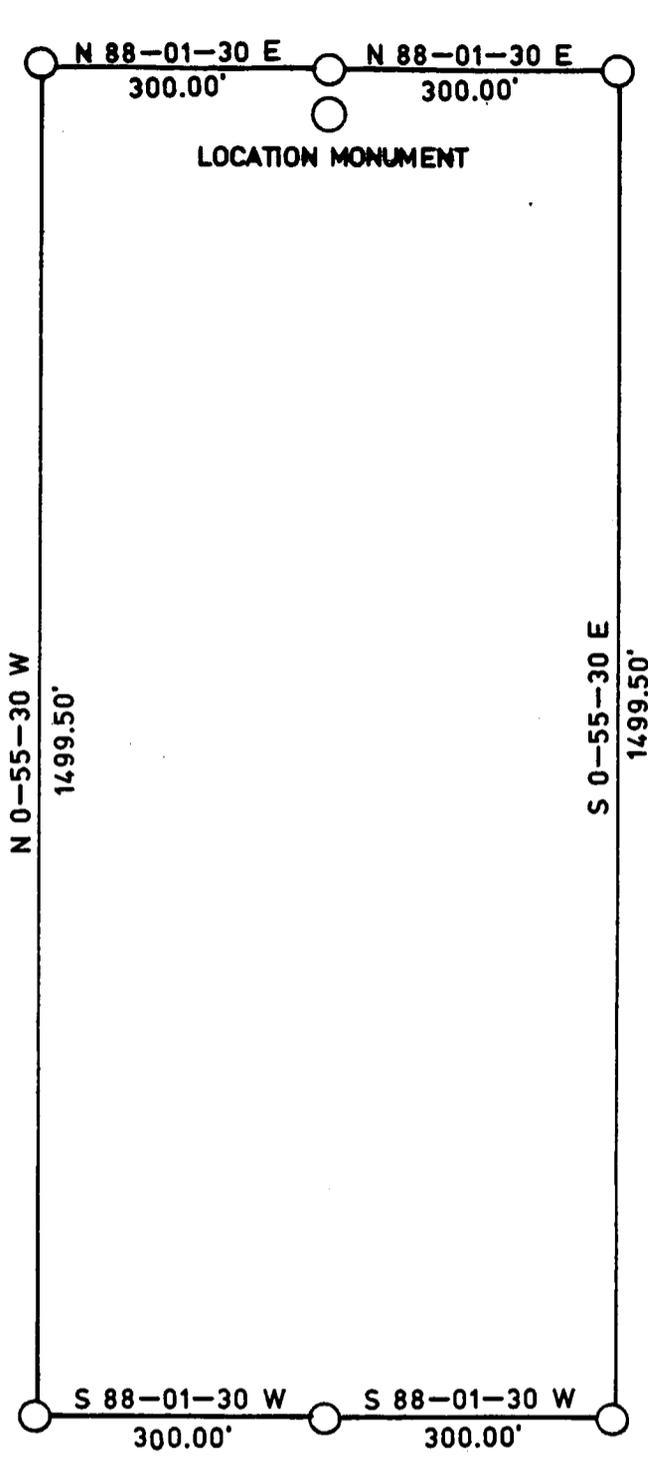
Witness my hand and official seal the day and year aforesaid.

SHIRLEY ANGLE
COUNTY RECORDER BY Shirley Angle



DECKET 410 PAGE 431 OCT 13 1988
7:45 A.M.
PHOENIX, ARIZONA

A MC 289525



A MC 289525

LOCATION MONUMENT LOCATED APPROXIMATELY 620.96 FEET NORTH AND 1023.60 FEET WEST FROM THE E 1/4 CORNER OF SEC. 12, T 6 S, R 26 E, G&SRM, GRAHAM COUNTY, ARIZONA.

THE LOCATION MONUMENT, CENTER END MONUMENTS AND CORNER MONUMENTS ARE MARKED 2"X2"X5' WOODEN POSTS.

TITLE CONSOLIDATED METALS NO. 7R
LODE CLAIM
NOTICE OF RELOCATION

PHELPS DODGE CORPORATION
ENGINEERING AND GEOLOGICAL
SERVICES
 MORENCI BRANCH Date _____

Drawn by _____
 Scale NONE
 No. _____

RECEIVED
 B.L.M. AZ STATE OFFICE
 OCT 13 1988
 7:45 A.M.
 PHOENIX, ARIZONA

ARIZONA
NOTICE OF RELOCATION
(Lode Claim)

Notice is hereby given that Phelps Dodge Corporation, whose mailing address in P. O. Box 187, Morenci, AZ 85540, by its undersigned agent, makes this relocation of the Knob Hill No. 20R lode mining claim in the Lone Star Mining District, County of Graham, State of Arizona.

The general course of the claim is from North to South, and said claim is located within the SW Quarter of Section 12, Township 7 South, Range 26 East, Gila and Salt River Meridian, Arizona.

This Notice is posted upon a location monument on the centerline of the claim, said monument being located approximately 1122.94 feet North and 220.89 feet West from the S 1/4 corner of Section 12, Township 6 South, Range 26 East, G&SRM, Arizona. This claim is 1500 feet in length, running 1495 feet in a southerly direction and 5 feet in a northerly direction from said location monument and 600 feet in width (300 feet on either side of the centerline of the claim), forming a claim in the shape of a parallelogram.

Starting at the location monument, thence N 0°10'00"W 5.00 feet to the North center end of the claim, thence N89°00'00"E 300.00 feet to the NE corner, thence S 0°10'00"E 1495.00 feet, to the SE corner, thence S89°00'00"W 300.00 feet to the South center end, thence S89°00'00"W 300.00 feet to the SW corner, thence N 0°10'00'W 1495.00 feet to the NW corner, thence N89°00'00"E 300.00 feet to the North center end.

The location monument is in Section 12, Township 6 South, Range 26 East, G&SRM, Graham County, Arizona.

The undersigned claims the ground as depicted on the attached map or sketch.

This claim has been monumented in accordance with State and Federal law.

This claim is intended as a relocation of the Knob Hill No. 20 lode mining claim, covering all or a part of the same ground included in the Knob Hill No. 20 lode mining claim. The original location notice and amended location notice(s), if any, for the Knob Hill No. 20 lode mining claim are recorded in the Official Records of Graham County, Arizona, and filed with the Bureau of Land Management, Department of Interior, as follows:

Name of Claim	Recorded Date	Doc Page	BLM Serial Number
Knob Hill No. 20	8/6/1956	42 63	AMC 67643

All of the requirements of law relating to the location of mining claims have been or will be timely complied with by this relocation, but the locator by this relocation does not waive or abandon any rights it may have under and by virtue of said original location.

Relocated, dated and posed on the ground this 9th day of August, 1988. Time: 11:44 AM.

PHELPS DODGE CORPORATION
Owner

By Ray E. Therman
Agent

Shirley Angle
Witness

10-11-88 11:15 A.M.

STATE OF ARIZONA, County of Graham, ss Fee \$ 9.00 No. 4153

I hereby certify that the within instrument was filed and recorded at request of Phelps Dodge Corp

In Docket No. 410 Page 463-4 and indexed in Mining

Witness my hand and official seal the day and year aforesaid.

SHIRLEY ANGLE
COUNTY RECORDER BY Shirley Angle

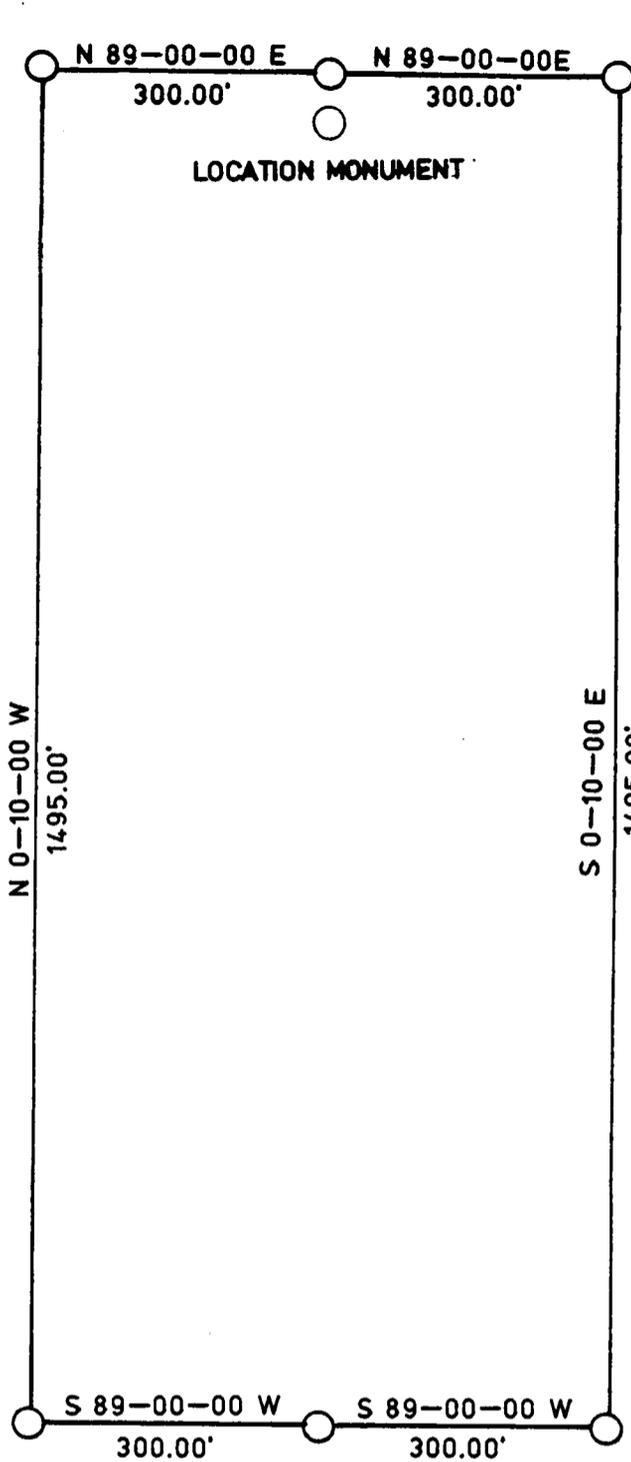


RECEIVED
B.L.M. AZ STATE OFFICE

OCT 13 1988

DOCKET 410 PAGE 463 7:45 A.M.
PHOENIX, ARIZONA

A MC 289526



A MC 289526

LOCATION MONUMENT LOCATED APPROXIMATELY 1122.94 FEET NORTH AND 220.89 FEET WEST FROM THE S 1/4 CORNER OF SEC. 12, T 6 S, R 26 E, G&SRM, GRAHAM COUNTY, ARIZONA.

THE LOCATION MONUMENT, CENTER END MONUMENTS AND CORNER MONUMENTS ARE MARKED 2"X2"X5' WOODEN POSTS.

TITLE KNOB HILL NO. 20R
 LODE CLAIM
 NOTICE OF RELOCATION

PHELPS DODGE CORPORATION
ENGINEERING AND GEOLOGICAL
SERVICES
 MORENCI BRANCH Date

Drawn by
 Scale NONE
 No.

RECEIVED
 B.L.M. AZ STATE OFFICE

OCT 13 1988

7:45 A.M.
 PHOENIX, ARIZONA

ARIZONA
NOTICE OF RELOCATION
(Lode Claim)

Notice is hereby given that Phelps Dodge Corporation, whose mailing address in P. O. Box 187, Morenci, AZ 85540, by its undersigned agent, makes this relocation of the Knob Hill No. 22R lode mining claim in the Lone Star Mining District, County of Graham, State of Arizona.

The general course of the claim is from North to South, and said claim is located within the SW Quarter of Section 12, Township 7 South, Range 26 East, Gila and Salt River Meridian, Arizona.

This Notice is posted upon a location monument on the centerline of the claim, said monument being located approximately 1112.47 feet North and 820.80 feet West from the S 1/4 corner of Section 12, Township 6 South, Range 26 East, G&SRM, Arizona. This claim is 1500 feet in length, running 1495 feet in a southerly direction and 5 feet in a northerly direction from said location monument and 600 feet in width (300 feet on either side of the centerline of the claim), forming a claim in the shape of a parallelogram.

Starting at the location monument, thence N 0°10'00"W 5.00 feet to the North center end of the claim, thence N89°00'00"E 300.00 feet to the NE corner, thence S 0°10'00"E 1495.00 feet, to the SE corner, thence S89°00'00"W 300.00 feet to the South center end, thence S89°00'00"W 300.00 feet to the SW corner, thence N 0°10'00"W 1495.00 feet to the NW corner, thence N89°00'00"E 300.00 feet to the North center end.

The location monument is in Section 12, Township 6 South, Range 26 East, G&SRM, Graham County, Arizona.

The undersigned claims the ground as depicted on the attached map or sketch.

This claim has been monumented in accordance with State and Federal law.

This claim is intended as a relocation of the Knob Hill No. 22 lode mining claim, covering all or a part of the same ground included in the Knob Hill No. 22 lode mining claim. The original location notice and amended location notice(s), if any, for the Knob Hill No. 22 lode mining claim are recorded in the Official Records of Graham County, Arizona, and filed with the Bureau of Land Management, Department of Interior, as follows:

Name of Claim	Recorded Date	Doc Page	BLM Serial Number
Knob Hill No. 22	8/6/1956	42 65	AMC 67644

All of the requirements of law relating to the location of mining claims have been or will be timely complied with by this relocation, but the locator by this relocation does not waive or abandon any rights it may have under and by virtue of said original location.

Relocated, dated and posed on the ground this 9th day of August, 1988. Time: 11:58 AM.

PHELPS DODGE CORPORATION
Owner

10-11-88 11:15 A.M.

STATE OF ARIZONA, County of Graham, ss Fee \$ 9.00 No. 4154

I hereby certify that the within instrument was filed and recorded at request of Phelps Dodge Corp

In Docket No. 410 Page 465-6 and indexed in Mining

Witness my hand and official seal the day and year aforesaid.

SHIRLEY ANGLE

COUNTY RECORDER BY [Signature]

BY

Agent [Signature]

Witness [Signature]



RECEIVED


B.L.M. AZ STATE OFFICE

OCT 13 1988

DOCKET 410 PAGE 465

7:45 A.M.
PHOENIX, ARIZONA

A MC 289527



A MC 289527

LOCATION MONUMENT LOCATED APPROXIMATELY 1112.47 FEET NORTH AND 820.80 FEET WEST FROM THE S 1/4 CORNER OF SEC. 12, T 6 S, R 26 E, G&SRM, GRAHAM COUNTY, ARIZONA.

THE LOCATION MONUMENT, CENTER END MONUMENTS AND CORNER MONUMENTS ARE MARKED 2"X2"X5' WOODEN POSTS.

TITLE KNOB HILL NO. 22R LODE CLAIM NOTICE OF RELOCATION	PHELPS DODGE CORPORATION ENGINEERING AND GEOLOGICAL SERVICES MORENCI BRANCH Date _____	Drawn by
		Scale NONE
		No.

RECEIVED
 B.L.M. AZ STATE OFFICE
 OCT 13 1988
 7:45 A.M.
 PHOENIX, ARIZONA

ARIZONA
NOTICE OF RELOCATION
(Lode Claim)

Notice is hereby given that Phelps Dodge Corporation, whose mailing address in P. O. Box 187, Morenci, AZ 85540, by its undersigned agent, makes this relocation of the Lulu Belle R lode mining claim in the Lone Star Mining District, County of Graham, State of Arizona.

The general course of the claim is from North to South, and said claim is located within the SW Quarter of Section 12, Township 7 South, Range 26 East, Gila and Salt River Meridian, Arizona.

This Notice is posted upon a location monument on the centerline of the claim, said monument being located approximately 1102.00 feet North and 1420.71 feet West from the S 1/4 corner of Section 12, Township 6 South, Range 26 East, G&SRM, Arizona. This claim is 1500 feet in length, running 1495 feet in a southerly direction and 5 feet in a northerly direction from said location monument and 600 feet in width (300 feet on either side of the centerline of the claim), forming a claim in the shape of a parallelogram.

Starting at the location monument, thence N 0°10'00"W 5.00 feet to the North center end of the claim, thence N89°00'00E 300.00 feet to the NE corner, thence S 0°10'00"E 1495.00 feet, to the SE corner, thence S89°00'00"W 300.00 feet to the South center end, thence S89°00'00"W 300.00 feet to to the SW corner, thence N 0°10'00'W 1495.00 feet to the NW corner, thence N89°00'00"E 300.00 feet to the North center end.

The location monument is in Section 12, Township 6 South, Range 26 East, G&SRM, Graham County, Arizona.

The undersigned claims the ground as depicted on the attached map or sketch.

This claim has been monumented in accordance with State and Federal law.

This claim is intended as a relocation of the lulu Belle lode mining claim, covering all or a part of the same ground included in the Lulu Belle lode mining claim. The original location notice and amended location notice(s), if any, for the Lulu Belle lode mining claim are recorded in the Official Records of Graham County, Arizona, and filed with the Bureau of Land Management, Department of Interior, as follows:

Name of Claim	Recorded Date	Doc Page	BLM Serial Number
Lulu Belle	5/24/1956	40 256	AMC 67652

All of the requirements of law relating to the location of mining claims have been or will be timely complied with by this relocation, but the locator by this relocation does not waive or abandon any rights it may have under and by virtue of said original location.

Relocated, dated and posed on the ground this 9th day of August, 1988. Time: 12:09 PM.

PHELPS DODGE CORPORATION
Owner

By Ray E. Thurman
Agent

Edmond B. Adams
Witness

RECEIVED
B.L.M. AZ STATE OFFICE

10-11-88 11:15 A.M.


STATE OF ARIZONA, County of Graham, as Fee \$ 9.00 No. 4155
I hereby certify that the within instrument was filed and recorded at request of Phelps Dodge Corp
In Docket No. 410 Page 467-8 and indexed in Mining
Witness my hand and official seal this day and year aforesaid.
SHIRLEY ANGLE
COUNTY RECORDER BY Shirley Angle



DOCKET 410 PAGE 467

OCT 13 1988
7:45 A.M.
PHOENIX, ARIZONA

A MC 289528



A MC 289528

LOCATION MONUMENT LOCATED APPROXIMATELY 1102.00 FEET NORTH AND 1420.71 FEET WEST FROM THE S 1/4 CORNER OF SEC. 12, T 6 S, R 26 E, G&SRM, GRAHAM COUNTY, ARIZONA.

THE LOCATION MONUMENT, CENTER END MONUMENTS AND CORNER MONUMENTS ARE MARKED 2"X2"X5' WOODEN POSTS.

TITLE	LULU BELLE R	PHELPS DODGE CORPORATION ENGINEERING AND GEOLOGICAL SERVICES MORENCI BRANCH Date _____	Drawn by
	LODE CLAIM		Scale NONE
	NOTICE OF RELOCATION		No.

RECEIVED
B.L.M. AZ STATE OFFICE

OCT 13 1988

7:45 A.M.
PHOENIX, ARIZONA

6S-26E
 NO-ORCA

IN DISPLAY

** U.S. DEPARTMENT OF THE INTERIOR ** BUREAU OF LAND MANAGEMENT ** ARIZONA STATE OFFICE ** GEOGRAPHIC CROSS REFERENCE ** 10/14/88 **

 GEOGRAPHIC STATE: ARIZONA MERIDIAN: 14 TOWNSHIP: 6-0S RANGE: 27-0E

SEC	SUBDIVISION	MTR X-REFERENCE	NUMBER/TYPER/DISPOSITION/ACRES	PROPRIETOR	INTEREST/RELATIONSHIP
35	LOT 3	14 4 OS 23 OE	SER #: AZA 001949	GRAHAM CNTY ED SUPV	100.00000 PERMITTEE
36	LOT 4,5	14 5 OS 23 OE	TYPE : 281099 TO BE DEFINED		
		14 5 OS 24 OE	DPSN : CLOSED 04/11/86		
		14 6 OS 24 OE	ACRES: 01873.000		
		14 6 OS 25 OE			
		14 6 OS 28 OE			
		14 7 OS 25 OE			
		14 7 OS 26 OE			
		14 7 OS 27 OE			
		14 7 OS 28 OE			
7	LOT 9,12	14 6 OS 26 OE	SER #: AZA 008927FD	BLM SAFFORD DO	100.00000 ADMIN MGT ENT
18	LOT 5-9		TYPE : 220100 EX-BLM SEC 206,		
			DPSN : CLOSED 09/18/87		
			ACRES: 00487.380		
20	S2NW,N2SW,SE	14 5 OS 29 OE	SER #: AZA 009015	AZ T ECTR C PUR COO	100.00000 HOLDER

25	W2, W2S	14	5	OS	30	OE	TYPE :	285002	ROW-POWER TRANS
29	E2	14	6	OS	24	OE	DPSN :	AUTHORIZED	04/29/77
33	NE	14	6	OS	24	OE	ACRES :	00360.430	
34	SWSNW, SW	14	6	OS	27	OE			
		14	6	OS	30	OE			
		14	7	OS	27	OE			
		14	7	OS	28	OE			

14	W2NE, SENE, NW, S2	SER #:	AZA	011759	RYAN JERRY	100.00000	LESSEE
14	LOT 1	TYPE :	311111	O&G LSE NONCOMP			
23	ALL	DPSN :	CLOSED	12/01/86			
24	ALL	ACRES :	02555.470				
25	S2N2, S2						
25	LOT 1-4						

22	ALL	SER #:	AZA	011760	RYAN JERRY	100.00000	LESSEE
26	ALL	TYPE :	311111	O&G LSE NONCOMP			
27	ALL	DPSN :	CLOSED	08/01/86			
34	ALL	ACRES :	02476.870				

17	S2, E2NE	SER #:	AZA	011761	RYAN JERRY	100.00000	LESSEE
17	LOT 1, 3-5	TYPE :	311111	O&G LSE NONCOMP			
20	ALL	DPSN :	CLOSED	08/01/86			
21	ALL	ACRES :	01807.800				
*17	LOT 2; WDN						

28	ALL	SER #:	AZA	011762	RYAN JERRY	100.00000	LESSEE
29	ALL	TYPE :	311111	O&G LSE NONCOMP			
33	ALL	DPSN :	CLOSED	12/01/86			
		ACRES :	01920.000				

* = REJECTED/SEGREGATED/ASSIGNED-OUT

CASE TYPE: ALL DISPO: ALL

14 6-OS 27-OE

** U.S. DEPARTMENT OF THE INTERIOR ** BUREAU OF LAND MANAGEMENT ** ARIZONA STATE OFFICE ** GEOGRAPHIC CROSS REFERENCE ** 10/14/88 **

GEOGRAPHIC STATE: ARIZONA MERIDIAN: 14 TOWNSHIP: 6-OS RANGE: 27-OE

SEC	SUBDIVISION	MTR X-REFERENCE	NUMBER/TYPE/DISPOSITION/ACRES	PROPRIETOR	INTEREST/RELATIONSHIP			
35	S2SEW, NENWSW, N2SEW		SER #:	AZA	011857	US WEST COMM RW DEPT	100.00000	HOLDER
*35	S2SEW		TYPE :	280002	ROW-TITLE V NONE			
			DPSN :	AUTHORIZED	09/29/80			
			ACRES :	00000.320				
11	W2W2, SESW, SWSE		SER #:	AZA	016799	CHUDNOW JAMES M	100.00000	LESSEE
11	LOT 4		TYPE :	311111	O&G LSE NONCOMP			
12	SWSW		DPSN :	CLOSED	01/02/85			
13	W2W2, SESW, S2SE		ACRES :	00835.670				
35	N2N2, SWNW, NWSW							
11	NWSE, NESW, E2NW		SER #:	AZA	017116	CHUDNOW JAMES M	50.00000	LESSEE
11	LOT 3		TYPE :	311111	O&G LSE NONCOMP	MESSINGER JOHN L	50.00000	LESSEE
12	N2SW, SESW		DPSN :	CLOSED	01/02/85			
13	E2NW, NESW, N2SE, NE		ACRES :	00723.970				
35	SEW							
35	LOT 4							
3	S2N2, S2		SER #:	AZA	017679	SC OC OG R		

9 S2NE, SENW, E2SW, SE
 7 LOT 1-7
 10 ALL
 15 ALL
 16 SESE

TYPE : 311111 O&G LSE NONCOMP
 DPSN : CLOSED 11/01/84
 ACRES: 02548.920

35 SENW, N2NESW, E2NWSW
 *35 S2SENWSW

SER #: AZA 019088
 TYPE : 280002 ROW-TITLE V NONE
 DPSN : AUTHORIZED 02/21/84
 ACRES: 00000.300

SAFFORD CITY OF 100.00000 HOLDER

2 S2N2, S2
 2 LOT 1-4
 36 NE, N2NW

 14 4 OS 23 OE
 14 4 OS 27 OE
 14 5 OS 22 OE
 14 5 OS 23 OE
 14 5 OS 26 OE
 14 5 OS 27 OE
 14 6 OS 22 OE
 14 6 OS 23 OE
 14 6 OS 24 OE
 14 7 OS 23 OE
 14 7 OS 24 OE
 14 24 OS 32 OE

SER #: AZA 022436PT
 TYPE : 221006 EX-STATE SEC 206
 DPSN : AUTHORIZED 04/11/88
 ACRES: 23154.260

BLM ARIZONA SO 100.00000 ADMIN MGT ENT

35 S2SENWSW

SER #: AZA 022634
 TYPE : 271000 SALE-PUBLIC LAND
 DPSN : AUTHORIZED 12/21/87
 ACRES: 00005.000

HIVELY LOWELL 100.00000 PATENTEE

* = REJECTED/SEGREGATED/ASSIGNED-OUT

CASE TYPE: ALL DISPO: ALL

14 6-OS 27-OE

** U.S. DEPARTMENT OF THE INTERIOR ** BUREAU OF LAND MANAGEMENT ** ARIZONA STATE OFFICE ** GEOGRAPHIC CROSS REFERENCE ** 10/14/88 **

GEOGRAPHIC STATE: ARIZONA
 MERIDIAN: 14 TOWNSHIP: 6-OS RANGE: 27-OE

SEC	SUBDIVISION	MTR X-REFERENCE	NUMBER/TYPE/DISPOSITION/ACRES	PROPRIETOR	INTEREST/RELATIONSHIP
34	SESESW		SER #: AZA 022710	GRAHAM CNTY BD SUPV	100.00000 HOLDER
35	S2SESW, S2SESW, N2SESW		TYPE : 280002 ROW-TITLE V NONE		
*35	S2SESW		DPSN : AUTHORIZED 05/19/87		
			ACRES: 00004.000		
35	S2SESW		SER #: AZA 022932	HIVELY LOWELL	100.00000 PARTY-IN-INTE
			TYPE : 923920 TRESPASS-OCCUPAN		
			DPSN : CLOSED 11/23/87		
			ACRES: 00005.000		
36	SESE	14 5 OS 29 OE	SER #: AZPHX 0086643	SOUTHERN PACIFIC CO	100.00000 HOLDER
		14 5 OS 30 OE	TYPE : 281099 TO BE DEFINED		
		14 6 OS 28 OE	DPSN : AUTHORIZED 01/25/05		
		14 6 OS 29 OE	ACRES: 01000.412		
		14 6 OS 30 OE			
		14 6 OS 31 OE			
		14 7 OS 26 OE			
		14 7 OS 27 OE			
		14 7 OS 28 OE			
		14 8 OS 31 OE			
		14 8 OS 32 OE			

* = REJECTED/SEGREGATED/ASSIGNED-OUT

CASE TYPE: ALL DISPO: ALL

14 6-05 27-0E

** U.S. DEPARTMENT OF THE INTERIOR ** BUREAU OF LAND MANAGEMENT ** ARIZONA STATE OFFICE ** GEOGRAPHIC CROSS REFERENCE ** 10/14/88 **

GEOGRAPHIC STATE: ARIZONA MERIDIAN: 14 TOWNSHIP: 6-05 RANGE: 27-0E

SEC	SUBDIVISION	MTR X-REFERENCE	NUMBER/TYPER/DISPOSITION/ACRES	PROPRIETOR	INTEREST/RELATIONSHIP
35	LOT 3	14 4 OS 23 OE	SER #: AZA 001949	GRAHAM CNTY BD SUPV	100.00000 PERMITTEE
36	LOT 4,5	14 5 OS 23 OE	TYPE : 281099 TO BE DEFINED		
		14 5 OS 24 OE	DPSN : CLOSED 04/11/86		
		14 6 OS 24 OE	ACRES: 01873.000		
		14 6 OS 25 OE			
		14 6 OS 28 OE			
		14 7 OS 25 OE			
		14 7 OS 26 OE			
		14 7 OS 27 OE			
		14 7 OS 28 OE			
7	LOT 9,12	14 6 OS 26 OE	SER #: AZA 008927FD	BLM SAFFORD DO	100.00000 ADMIN MGT ENT
18	LOT 5-9		TYPE : 220100 EX-BLM SEC 206,		
			DPSN : CLOSED 09/18/87		
			ACRES: 00487.380		
20	S2NW,N2SW,SE	14 5 OS 29 OE	SER #: AZA 009015	AZ ELECTRIC PWR COOP	100.00000 HOLDER
28	W2,W2SE	14 5 OS 30 OE	TYPE : 285002 ROW-POWER TRANS		
29	E2	14 6 OS 26 OE	DPSN : AUTHORIZED 04/29/77		
33	NE	14 6 OS 28 OE	ACRES: 00360.430		
34	SWSNW,SW	14 6 OS 29 OE			
		14 6 OS 30 OE			
		14 7 OS 27 OE			

14	W2NE,SENE,NW,S2	SER #:	AZA 011759	RYAN JERRY	100.00000	LESSEE
14	LOT 1	TYPE :	311111 O&G LSE NONCOMP			
23	ALL	DPSN :	CLOSED 12/01/86			
24	ALL	ACRES:	02555.470			
25	S2N2,S2					
25	LOT 1-4					
22	ALL	SER #:	AZA 011760	RYAN JERRY	100.00000	LESSEE
26	ALL	TYPE :	311111 O&G LSE NONCOMP			
27	ALL	DPSN :	CLOSED 08/01/86			
34	ALL	ACRES:	02476.870			
17	S2,E2NE	SER #:	AZA 011761	RYAN JERRY	100.00000	LESSEE
17	LOT 1,3-5	TYPE :	311111 O&G LSE NONCOMP			
20	ALL	DPSN :	CLOSED 08/01/86			
21	ALL	ACRES:	01807.800			
*17	LOT 2;WDN					
28	ALL	SER #:	AZA 011762	RYAN JERRY	100.00000	LESSEE
29	ALL	TYPE :	311111 O&G LSE NONCOMP			
33	ALL	DPSN :	CLOSED 12/01/86			
		ACRES:	01920.000			

* = REJECTED/SEGREGATED/ASSIGNED-OUT

CASE TYPE: ALL DISPO: ALL

14 6-08 27-0E

** U.S. DEPARTMENT OF THE INTERIOR ** BUREAU OF LAND MANAGEMENT ** ARIZONA STATE OFFICE ** GEOGRAPHIC CROSS REFERENCE ** 10/14/88 **

GEOGRAPHIC STATE: ARIZONA MERIDIAN: 14 TOWNSHIP: 6-08 RANGE: 27-0E

SEC	SUBDIVISION	MTR X-REFERENCE	NUMBER/TYPE/DISPOSITION/ACRES	PROPRIETOR	INTEREST/RELATIONSHIP		
35	S2SESW,NENSW,N2SESW		SER #:	AZA 011857	US WEST COMM RW DEPT	100.00000	HOLDER
*35	S2SESW		TYPE :	280002 ROW-TITLE V NONE			
			DPSN :	AUTHORIZED 09/29/80			
			ACRES:	00000.320			
11	W2W2,SESW,SWSE		SER #:	AZA 016799	CHUDNOW JAMES M	100.00000	LESSEE
11	LOT 4		TYPE :	311111 O&G LSE NONCOMP			
12	SWSW		DPSN :	CLOSED 01/02/85			
13	W2W2,SESW,S2SE		ACRES:	00835.670			
35	N2N2,SWNW,NWSW						
11	NWSE,NESW,E2NW		SER #:	AZA 017116	CHUDNOW JAMES M	50.00000	LESSEE
11	LOT 3		TYPE :	311111 O&G LSE NONCOMP	MESSINGER JOHN L	50.00000	LESSEE
12	N2SW,SESW		DPSN :	CLOSED 01/02/85			
13	E2NW,NESW,N2SE,NE		ACRES:	00723.970			
35	SESW						
35	LOT 4						
3	S2N2,S2		SER #:	AZA 017679	SCHOCK ROGER	100.00000	LESSEE
3	LOT 1-4		TYPE :	311111 O&G LSE NONCOMP			
9	S2NE,SESW,E2SW,SE		DPSN :	CLOSED 11/01/84			
9	LOT 1-7		ACRES:	02548.920			
10	ALL						
15	ALL						
16	SESE						

35 SENW,N2NESW N2NWSW
*35 S2SENWSW

SER #: AZA 019088
TYPE : 280002 ROW-TITLE V NONE
DPSN : AUTHORIZED 02/21/84
ACRES: 00000.300

SAFFORD CITY OF

100.00000 HOLDER

2 S2N2,S2
2 LOT 1-4
36 NE,N2NW

14 4 OS 23 OE
14 4 OS 27 OE
14 5 OS 22 OE
14 5 OS 23 OE
14 5 OS 26 OE
14 5 OS 27 OE
14 6 OS 22 OE
14 6 OS 23 OE
14 6 OS 24 OE
14 7 OS 23 OE
14 7 OS 24 OE
14 24 OS 32 OE

SER #: AZA 022436PT
TYPE : 221006 EX-STATE SEC 206
DPSN : AUTHORIZED 04/11/88
ACRES: 23154.260

BLM ARIZONA SO

100.00000 ADMIN MGT ENT

35 S2SENWSW

SER #: AZA 022634
TYPE : 271000 SALE-PUBLIC LAND
DPSN : AUTHORIZED 12/21/87
ACRES: 00005.000

HIVELY LOWELL

100.00000 PATENTEE

* = REJECTED/SEGREGATED/ASSIGNED-OUT

CASE TYPE: ALL DISPO: ALL

14 6-OS 27-OE

** U.S. DEPARTMENT OF THE INTERIOR ** BUREAU OF LAND MANAGEMENT ** ARIZONA STATE OFFICE ** GEOGRAPHIC CROSS REFERENCE ** 10/14/88 **

GEOGRAPHIC STATE: ARIZONA MERIDIAN: 14 TOWNSHIP: 6-OS RANGE: 27-OE

SEC	SUBDIVISION	MTR X-REFERENCE	NUMBER/TYPE/DISPOSITION/ACRES	PROPRIETOR	INTEREST/RELATIONSHIP
34	SESESW		SER #: AZA 022710	GRAHAM CNTY BD SUPV	100.00000 HOLDER
35	S2SENW,S2SENW,N2SENWSW		TYPE : 280002 ROW-TITLE V NONE		
*35	S2SENWSW		DPSN : AUTHORIZED 05/19/87		
			ACRES: 00004.000		
35	S2SENWSW		SER #: AZA 022932	HIVELY LOWELL	100.00000 PARTY-IN-INTE
			TYPE : 923920 TRESPASS-OCCUPAN		
			DPSN : CLOSED 11/23/87		
			ACRES: 00005.000		
36	SESE	14 5 OS 29 OE	SER #: AZPHX 0086643	SOUTHERN PACIFIC CO	100.00000 HOLDER
		14 5 OS 30 OE	TYPE : 281099 TO BE DEFINED		
		14 6 OS 28 OE	DPSN : AUTHORIZED 01/25/05		
		14 6 OS 29 OE	ACRES: 01000.412		
		14 6 OS 30 OE			
		14 6 OS 31 OE			
		14 7 OS 26 OE			
		14 7 OS 27 OE			
		14 7 OS 31 OE			
		14 8 OS 31 OE			
		14 8 OS 32 OE			

* = REJECTED/SEGREGATED/ASSIGNED-OUT

CASE TYPE: ALL DISPO: ALL

14 6-OS 27-OE

** U.S. DEPARTMENT OF THE INTERIOR ** BUREAU OF LAND MANAGEMENT ** ARIZONA STATE OFFICE ** GEOGRAPHIC CROSS REFERENCE ** 10/14/88 **

GEOGRAPHIC STATE: ARIZONA MERIDIAN: 14 TOWNSHIP: 7-OS RANGE: 26-OE

SEC	SUBDIVISION	MTR X-REFERENCE	NUMBER/TYPE/DISPOSITION/ACRES	PROPRIETOR	INTEREST/RELATIONSHIP
9	LOT 17,18	14 4 OS 23 OE 14 5 OS 23 OE 14 5 OS 24 OE 14 6 OS 24 OE 14 6 OS 25 OE 14 6 OS 27 OE 14 6 OS 28 OE 14 7 OS 25 OE 14 7 OS 27 OE 14 7 OS 28 OE	SER #: AZA 001949 TYPE : 281099 TO BE DEFINED DPSN : CLOSED 04/11/86 ACRES: 01873.000	GRAHAM CNTY BD SUPV	100.00000 PERMITTEE
10	NE, NENW		SER #: AZA 003633 TYPE : 285002 ROW-POWER TRANS DPSN : AUTHORIZED 04/23/69 ACRES: 00003.090	GRAHAM CNTY ELECTRIC	100.00000 HOLDER
11	NW				
3	SWSW, E2SW, SE		SER #: AZA 004481 TYPE : 274000 SALE-REC & PUB P DPSN : AUTHORIZED 11/23/70 ACRES: 00640.000	SAFFORD CITY OF	100.00000 PATENTEE
10	NE, NENW				
11	NW				
25	SWNW, SW, SWSE		SER #: AZA 008898 TYPE : 281099 TO BE DEFINED DPSN : AUTHORIZED 05/04/76 ACRES: 00222.660	GRAHAM CNTY BD SUPV	100.00000 HOLDER
26	SWNW, W2SW				
27	SENE, E2SE				
35	NENE				
17	ALL		SER #: AZA 011733 TYPE : 311111 O&G LSE NONCOMP DPSN : CANCELLED 11/01/85	RY <input type="checkbox"/> ERRY	100.000 LESSEE
18	E2, E2W2				
18	LOT 1-4				

17 E2, E2W2 ACRES: 02440.120
 19 LOT 1-4
 20 ALL

5 S2N2, S2 SER #: AZA 011734 RYAN JERRY 100.00000 LESSEE
 5 LOT 1-4 TYPE : 311111 O&G LSE NONCOMP
 6 S2NE, SENW, E2SW, SE DPSN : CLOSED 10/01/86
 6 LOT 1-9 ACRES: 02396.630
 7 E2, E2W2
 7 LOT 1-4
 8 ALL

11 N2, N2SW, NESE 14 7 OS 27 OE SER #: AZA 011782 AMOCO PRODUCTION CO 100.00000 LESSEE
 12 N2, N2S2, SWSE TYPE : 311111 O&G LSE NONCOMP
 DPSN : CLOSED 04/01/86
 ACRES: 02504.580

 CASE TYPE: ALL DISPO: ALL

14 7-OS 26-OE

** U.S. DEPARTMENT OF THE INTERIOR ** BUREAU OF LAND MANAGEMENT ** ARIZONA STATE OFFICE ** GEOGRAPHIC CROSS REFERENCE ** 10/14/88 **

 GEOGRAPHIC STATE: ARIZONA MERIDIAN: 14 TOWNSHIP: 7-OS RANGE: 26-OE

SEC	SUBDIVISION	MTR X-REFERENCE	NUMBER/TYPE/DISPOSITION/ACRES	PROPRIETOR	INTEREST/RELATIONSHIP
25	N2S2	14 4 OS 22 OE	SER #: AZA 011860	US WEST COMM RW DEPT	100.00000 HOLDER
26	SWNW	14 4 OS 23 OE	TYPE : 280002 ROW-TITLE V NONE		
27	S2N2	14 5 OS 23 OE	DPSN : AUTHORIZED 06/16/82		
		14 6 OS 24 OE	ACRES: 00055.440		
		14 7 OS 25 OE			
		14 7 OS 27 OE			
		14 7 OS 28 OE			
		14 7 OS 29 OE			
		14 8 OS 29 OE			
		14 8 OS 30 OE			
		14 8 OS 31 OE			
1	S2N2, S2		SER #: AZA 014625	AMAREX INC	100.00000 LESSEE
1	LOT 1-4		TYPE : 311111 O&G LSE NONCOMP		
3	S2NE, SENW, E2SW, SWSW, SE		DPSN : CLOSED 05/01/85		
3	LOT 1-3		ACRES: 03405.260		
4	SENW, NESW				
4	LOT 3				
10	NE, NENW				
26	W2SW				
26	SWNW				
27	S2				
27	S2N2				
30	LOT 1-4				
34	ALL				
35	ALL				
25	S2, SWNW		SER #: AZA 016360	ESTANCIA PETRO CORP	100.00000 LESSEE
			TYPE : 311111 O&G LSE NONCOMP		
			DPSN : CLOSED 04/01/86		
			ACRES: 00216.000		

26	W2W2	14	8	OS	26	OE	SER #:	AZA	019981	GRAHAM CNTY BD SUPV	100.00000	HOLDER
27	E2E2						TYPE :	282201	ROW-ROADS UNDER			
34	E2E2						DPSN :	AUTHORIZED	12/31/84			
35	W2W2						ACRES:	00001.000				
25	NESE	14	4	OS	22	OE	SER #:	AZA	023213	HERBERT MELVIN	100.00000	PERMITTEE
26	SWNW	14	4	OS	23	OE	TYPE :	290000	LEASES AND PERMI			
		14	5	OS	22	OE	DPSN :	AUTHORIZED	02/24/88			
		14	5	OS	23	OE	ACRES:	00005.000				
		14	5	OS	24	OE						
		14	6	OS	25	OE						
		14	7	OS	27	OE						

CASE TYPE: ALL DISPO: ALL

14 7-OS 26-OE

** U.S. DEPARTMENT OF THE INTERIOR ** BUREAU OF LAND MANAGEMENT ** ARIZONA STATE OFFICE ** GEOGRAPHIC CROSS REFERENCE ** 10/14/88 **

GEOGRAPHIC STATE: ARIZONA MERIDIAN: 14 TOWNSHIP: 7-OS RANGE: 26-OE

SEC	SUBDIVISION	MTR	X-REFERENCE	NUMBER/TYPE/DISPOSITION/ACRES	PROPRIETOR	INTEREST/RELATIONSHIP
4	SESW, S2SE	14	6 OS 28 OE	SER #: AZAR 0002060	SAFFORD CITY OF	100.00000 HOLDER
9	N2NE	14	7 OS 27 OE	TYPE : 287300 ROW-WATER PLANTS		
10	N2N2, SENE			DPSN : AUTHORIZED 10/08/51		
11	S2NE, NESE			ACRES: 00127.500		
12	N2S2					
12	NENW, W2NW, NWSW			SER #: AZAR 0003389	SAFFORD CITY OF	100.00000 HOLDER
				TYPE : 281099 TO BE DEFINED		
				DPSN : AUTHORIZED 06/19/52		
				ACRES: 00007.440		
12	NWNE, E2NW, N2SW			SER #: AZAR 0003390	SAFFORD CITY OF	100.00000 HOLDER
				TYPE : 285002 ROW-POWER TRANS		
				DPSN : AUTHORIZED 06/19/52		
				ACRES: 00013.650		
27	W2SW	14	8 OS 26 OE	SER #: AZAR 0032465	GRAHAM CNTY BD SUPV	100.00000 HOLDER
34	NWNW, W2SW			TYPE : 281099 TO BE DEFINED		
				DPSN : AUTHORIZED 05/27/63		
				ACRES: 00021.000		
17	NW, E2SW	14	6 OS 25 OE	SER #: AZPHX 0080240	SAFFORD CITY OF	100.00000 HOLDER
18	S2N2	14	6 OS 28 OE	TYPE : 287300 ROW-WATER PLANTS		
20	N2N2NE, W2	14	7 OS 25 OE	DPSN : AUTHORIZED 07/07/42		
21	N2N2N2	14	7 OS 27 OE	ACRES: 00254.500		
22	N2N2N2	14	7 OS 28 OE			
23	N2N2N2	14	8 OS 25 OE			
24	N2N2N2					
10	N2N2NE, N2N2NENW			SER #: AZPHX 0081452	US INT COMM RW DEPT	100.00000 HOLDER
11	N2N2NW			TYPE : 286202 ROW-TELEPHONE-TE		
				DPSN : AUTHORIZED 08/20/45		
				ACRES: 00006.060		

31	SESE	14	8	OS	26	OE	SER #:	AZPHX 0084911	EL PASO NATURAL GAS	100.0000	HOLDER
		14	9	OS	26	OE	TYPE :	288100 ROW-O&G PIPELINE			
		14	10	OS	26	OE	DPSN :	AUTHORIZED 08/09/49			
							ACRES:	00066.550			
1	S2NE, SENW, SE, E2SW	14	7	OS	27	OE	SER #:	AZPHX 0085504	SAFFORD CITY OF	100.00000	PATENTEE
1	LOT 1,2,3						TYPE :	264000 AIRPORT CONVEYAN			
							DPSN :	AUTHORIZED 02/17/56			
							ACRES:	00629.660			
31	SESE	14	7	OS	25	OE	SER #:	AZPHX 0085919	GRAHAM CNTY ELECTRIC	100.00000	HOLDER
34	S2S2S2	14	7	OS	27	OE	TYPE :	281099 TO BE DEFINED			
35	S2S2S2	14	8	OS	26	OE	DPSN :	AUTHORIZED 10/18/49			
		14	8	OS	27	OE	ACRES:	00134.300			

CASE TYPE: ALL DISPO: ALL

14 7-OS 26-OE

** U.S. DEPARTMENT OF THE INTERIOR ** BUREAU OF LAND MANAGEMENT ** ARIZONA STATE OFFICE ** GEOGRAPHIC CROSS REFERENCE ** 10/14/88 **

GEOGRAPHIC STATE: ARIZONA MERIDIAN: 14 TOWNSHIP: 7-OS RANGE: 26-DE

SEC	SUBDIVISION	MTR	X-REFERENCE	NUMBER/TYPE/DISPOSITION/ACRES	PROPRIETOR	INTEREST/RELATIONSHIP
13	N2S2	14	5 OS 29 OE	SER #:	AZPHX 0086643	SOUTHERN PACIFIC CO 100.00000 HOLDER
14	N2S2	14	5 OS 30 OE	TYPE :	281099 TO BE DEFINED	
15	N2S2	14	6 OS 27 OE	DPSN :	AUTHORIZED 01/25/05	
16	SWNE, N2SE	14	6 OS 28 OE	ACRES:	01000.412	
		14	6 OS 29 OE			
		14	6 OS 30 OE			
		14	6 OS 31 OE			
		14	7 OS 27 OE			
		14	7 OS 31 OE			
		14	8 OS 31 OE			
		14	8 OS 32 OE			

TOWNSHIP 6 SOUTH RANGE 27 EAST OF THE GILA AND SALT RIVER MERIDIAN, ARIZONA

SECTION	SUBDIVISION																ACRES	KIND OF ENTRY -OR- PURPOSE OF ORDER	SERIAL FILE -OR- ORDER NUMBER	DATE OF ACTION	DATE POSTED	REMARKS E. G. DATE CLOSED, TERMINATED, REJECTED OR RESCINDED			
	NE 1/4				NW 1/4				SW 1/4				SE 1/4										LOTS	OTHER DESCRIPTION	
	N	E	W	S	N	E	W	S	N	E	W	S	N	E	W	S									
17	x								x	x	x	x	x	x	x	x	1,3,4,5								
20																		A11							
21																		A11	1807.80	OG Lse.	A 11761	10/22/1979		Eff. 11/1/1979; Term Nov 1985; OG Sim June 1986;	
22																		A11							
26		x	x						x	x	x	x	x	x	x	x	1,2,3,4								
27																		A11							
34	x	x	x	x	x	x	x	x	x	x	x	x	x	x	x	x			2476.87	OG Lse.	A 11760	1/9/1980		Eff. 2/1/1980; Term 2/1/1986; OG Sim June 1986;	
35																		SW 1/4 SE 1/4 NW 1/4		R/W Buried Telephone Line	A 11857	9/29/1980			
14	x	x	x	x	x	x	x	x	x	x	x	x	x	x	x	x	1								
23																		A11							
24																		A11							
25		x	x						x	x	x	x	x	x	x	x	1,2,3,4		2555.47	OG Lse.	A 11759	5/29/1981		Eff. 6/1/1981; Term. 6/1/1986; OG Sim. Oct. 1986;	
28																		A11							
29																		A11							
33																		A11	1920.00	OG Lse.	A 11762	5/29/1981		Eff. 6/1/1981; Term. 6/1/1986; OG Sim. Oct 1986;	
11									x	x			x	x			4								
12																									
13									x	x			x	x											
35	x	x			x	x													835.67	OG Lse.	A 16799	9/28/1981		Eff. 10/1/1981; Term. 10/1/1983 OG Sim. Oct 1, 1984	
11									x	x							3								
12													x	x											
13	x	x	x	x					x	x															
35																	4		723.97	OG Lse.	A 17116	11/20/1981		Eff. 12/1/1981; Term. 12/1/1983 OG Sim. Oct 1, 1984	
3		x	x						x	x	x	x	x	x	x	x	1 thru 4								
9		x	x						x	x			x	x	x	x	1,2,3,5,6,7								
10																		A11							
15																		A11							
16																x			2548.92	OG Lse.	A 17679	3/25/1982		Eff. 4/1/1982; Term. 4/1/1983 OG Sim. Aug. 1984	
35									x	x										R/W Water pipeline	A 19088	2/21/1984	3/29/1984		
34																		SE 1/4 SE 1/4 SW 1/4							
35													x					SW 1/4 SE 1/4 NW 1/4, N 1/2 SE 1/4 NW 1/4	4.0	R/W Road	A-22710	5/19/1987	6/1/1988	Perpetual	
35																		S 1/2 SE 1/4 NW 1/4 SW 1/4		Notice of Realty Action (PS)	A-22634	10/14/1987	11/25/1987	Segregates public lands from the operation of the public land laws and the mining laws. Seg to term. 11/13/1989;	
35																		S 1/2 SE 1/4 NW 1/4 SW 1/4	5.00	Patent (PS)	02-88-0018	12/21/1987	2/11/1988	(A-22634)	
2		x	x						x	x	x	x	x	x	x	x	1 thru 4								
36	x	x	x	x	x	x												Ld TP 45 23E		Deed of Recon. to U.S.	A 22436	4/11/1988	8/2/1988		

U.S. GOVERNMENT PRINTING OFFICE: 1977-1-284-017

B.L.M. AZ STATE OFFICE
1988 NOV 16 PM 3:52
PHOENIX, ARIZONA

TOWNSHIP 6 SOUTH RANGE 27 EAST OF THE GILA AND SALT RIVER MERIDIAN, ARIZONA

Continued from page 1

SECTION OR TRACT	SUBDIVISION								ACRES	KIND OF ENTRY -OR- PURPOSE OF ORDER	SERIAL FILE -OR- ORDER NUMBER	DATE OF ACTION	DATE POSTED	REMARKS E. G. DATE CLOSED, TERMINATED, REJECTED OR RESCINDED		
	NE 1/4		NW 1/4		SW 1/4		SE 1/4								LOTS	OTHER DESCRIPTION
	NE	NW	SW	SE	NE	NW	SW	SE								
FOR ORDERS EFFECTING DISPOSAL OR USE OF UNIDENTIFIED LANDS WITHDRAWN FOR CLASSIFICATION, MINERALS, WATER, AND/OR OTHER PUBLIC PURPOSES, AND INDIAN TREATIES, REFER TO INDEX OF MISCELLANEOUS DOCUMENTS																
5																
8									MS 4455	121.330	ME Pat.	1220671	6/19/1961	6/26/1961		
5																
6																
7																
8									MS 4475	20.625	ME Pat.	1220672	6/19/1961	6/26/1961		
									ENTIRE TOWNSHIP	4S 19E	SDO Opening Uncl.Lands to					
											ST Apln.	AR 035111	6/5/1963	7/20/1965	Eff. 6/13/1963; Rev. 0. 7/20/1965	
5									MS 4456	20.661	ME Pat.	02-64-0086	12/20/1963	12/20/1963		
4																
5									MS 4457	41.2999	ME Pat.	02-64-0087	12/20/1963	12/20/1963		
5																
6									MS 4456	40.252	ME Pat.	02-64-0148	2/7/1964	2/7/1964		
6																
7									MS 4590	6S 26E	ME Pat.	02-64-0212	4/24/1964	4/24/1964		
									ENTIRE TOWNSHIP	4S 19E	0.Rev. Opening Uncl.Lands					
											to ST Apln. 0. 6/5/1963	AR 035111	7/20/1965	7/20/1965		
7											A11					
8											A11					
18											A11					
19											A11					
30											A11					
31											A11; 5S 25E	0. Proposed Cl. X	A 450	11/28/1966	12/2/1966	Public lands; segregates from approp. under mining laws; subject to valid existing rights; Pub. F.R. 12/8/1966; 0. Cl. 3/8/1968
1																
2																
3																
4																
5																
6																
7																
8																
9																
10																
11																
12																
13																
14																
15																
16																
17																
18																
19																
20																
21																
22																
23																
24																
25																
26																
27																

DLM, AZ STATE OFFICE
1968 NOV 15 PM 3:58
PHOENIX, ARIZONA

TOWNSHIP 6 SOUTH RANGE 26 EAST OF THE GILA AND SALT RIVER MERIDIAN, ARIZONA

SECTION	SUBDIVISION								ACRES	KIND OF ENTRY -OR- PURPOSE OF ORDER	SERIAL FILE -OR- ORDER NUMBER	DATE OF ACTION	DATE POSTED	REMARKS E. G. DATE CLOSED, TERMINATED, REJECTED OR RESCINDED			
	NE 1/4	NW 1/4	SW 1/4	SE 1/4	LOTS	OTHER DESCRIPTION											
	NE	NW	SW	SE	NE	NW	SW	SE							FOR ORDERS EFFECTING DISPOSAL OR USE OF UNIDENTIFIED LANDS WITHDRAWN FOR CLASSIFICATION, MINERALS, WATER, AND/OR OTHER PUBLIC PURPOSES, AND INDIAN TREATIES, REFER TO INDEX OF MISCELLANEOUS DOCUMENTS		
										All Secs. 16 & 36		Territorial Res.	Act of Cong.	2/24/1863	Extends and continues in force Acts of 9/9/1850 & 7/22/1854		
										ENTIRE TOWNSHIP		EO Enlgmt. San Carlos Division					
												of White Mtn. Ind. Res.		12/14/1872	Rest. EO 8/5/1873		
										ENTIRE TOWNSHIP		EO Rest. San Carlos Division					
												of White Mtn. Ind. Res. EO					
														12/14/1872	8/5/1873		
31								9,15,16	96.64		HE Pat.	834		1/7/1898			
										All Secs. 2,16,32 & 36		SG	Act of Cong.	6/20/1910	Title to State fixed by Proc. 2/14/1912; subj. to prior rights		
31								10,11,14	118.54		HE	PHX 024207		1/28/1914	Canc. 2/17/1920		
2								MS 3299	5S 26E	186.03	ME Pat.	860102		4/21/1922			
31								14	38.54		HE	PHX 056482		3/7/1924	Canc. 6/5/1929		
										All Secs. 2,16,32, & 36		SG	Act of Cong.	1/25/1927	Extends Act of 6/20/1910 to Min. Lands; subj. to prior rights		
31								See Remarks							3,4,5,6,11,12,13		
30								x x x x		451.10	ASRHE	PHX 065985		7/22/1930	Canc. 12/2/1938		
32										All							
36	x	x	x							See Remarks		SX QCD to U.S.	PHX 077291	10/21/1940	Other Tps.: 8S 28E, 7S 28E		
36	x									6S 24E		SX QCD to U.S.	PHX 078048	12/11/1940			
										Deficiency; 16N 20E	22.72	IL Base	212	1/17/1941			
16										All; See Remarks		SX QCD to U.S.	PHX 075765	2/24/1941	Other Tps.: 7N 11W, 7N 12W; 0. Opening to entry 9/18/1981		
31										See Remarks		R/W Mat. Site	PHX 083830	7/11/1947	1/26/1965	S 1/2 NE 1/4 SE 1/4, N 1/2 NE 1/4 SW 1/4; ReI. 1/26/1965	
31								x x				R/W Hwy.	PHX 083829	8/5/1947	Proof of Construction 12/10/1963		
2										All; 27N 4E	626.08	IL Base	226	4/22/1949			
26								x x x x x x x x									
27								x x x x x x x x									
34										All	630.54						
35										All; See Remarks	635.68	OG Lse.	AR 02384	12/1/1951	Other Tps.: 6S 27E, 7S 27E; ReI. 9/24/1954		
31								4	40.82		SLUP	AR 05134		10/1/1953	Term. 9/30/1958		
31								19	4.83		ST Pat.	1168404		1/24/1957			
35										All; 7S 26E	635.68	OG Lse.	AR 016489	6/1/1957	Term. 6/1/1961 3 PM		
32								1	37.68								
33								13,14	75.09	7S 26E	75.09	PS Pat.	1186124	9/8/1958			
32								x x x x									
29								x x x x									
30								x									
31								x									
31								4	440.82		Public Purpose Pat.	1195550		5/14/1959	Excl. of sec. 32, not open to mining; subject to mineral leasing act		
33										See Remarks	69.87	FLUP #13 Graham Co. Hwy. Dept.	AR 026064	7/6/1960	8/3/1965	SW 1/4 NE 1/4 of lot 7, NE 1/4 NE 1/4 of lot 1; Expires 8/1/1965; Exp 8/1/1965	
2								x				R/W Radio Sta. & Access Road	AR 029939	7/24/1961			
35	x	x	x	x	x	x	x	x	x x	1,2,3,4	7S 26E	635.68	OG Lse.	AR 030897	8/3/1961	8/21/1971	Eff. 9/1/1961; Exp. 8/31/1971
										ENTIRE TOWNSHIP		4S 19E				SDO Opening Uncl. Lands to	
												ST Apin.	AR 035111	6/5/1963	7/20/1965	Eff. 6/13/1963; Rev. 0. 7/20/1965	
32								3,4	8S 26E	76.10		O. Cl. BLM Rec. & PP	AR 032854	8/27/1963	9/15/1966	Canc. 9/15/1966	
1																	
12								MS 4590	6S 27E	562.989		ME Pat.	02-64-0212	4/24/1964	4/24/1964		
										ENTIRE TOWNSHIP		4S 19E				O. Rev. Opening Uncl. Lands	
												to ST Apin. 0. 6/5/1963	AR 035111	7/20/1965	7/20/1965		
31								See Remarks			33.71	O. Cl. PS BLM Motion	AR 034709	8/19/1966	1/17/1967	Lots 17,18,20,21,22,23, and 24; 1st Pub. 8/19/1966; Lands segregated; Pat. 1/17/1967	
1								x x									
4								x									
5	x	x	x	x	x	x	x	x									
6												All					
7												All					

U.S. GOVERNMENT PRINTING OFFICE: 1971-1-14-47

B.L.M. AZ STATE OFFICE
808 NOV 16 PM 3:58
PHOENIX, ARIZONA

TOWNSHIP 6 SOUTH RANGE 26 EAST OF THE GILA AND SALT RIVER MERIDIAN, ARIZONA

SECTION	SUBDIVISION																ACRES	KIND OF ENTRY -OR- PURPOSE OF ORDER	SERIAL FILE -OR- ORDER NUMBER	DATE OF ACTION	DATE POSTED	REMARKS E. G. DATE CLOSED, TERMINATED, REJECTED OR RESCINDED		
	NE 1/4				NW 1/4				SW 1/4				SE 1/4										LOTS	OTHER DESCRIPTION
	NE	NW	SW	SE	NE	NW	SW	SE	NE	NW	SW	SE	NE	NW	SW	SE								
FOR ORDERS EFFECTING DISPOSAL OR USE OF UNIDENTIFIED LANDS WITHDRAWN FOR CLASSIFICATION, MINERALS, WATER, AND/OR OTHER PUBLIC PURPOSES, AND INDIAN TREATIES, REFER TO INDEX OF MISCELLANEOUS DOCUMENTS																								
1							x				x	x					See Remarks						Lots 3 thru 10,13,14,16,17,18;	
5																	1							
12					x	x	x	x									5 thru 13							
31																	See Remarks	1460.37	OG Lse.	A 15917	8/3/1981		Lots 1 thru 8, 10 thru 13,17 thru 24. Effective 9/1/1981; Term 9/1/1984; OG Sim. Feb. 1985	
1													x					40.00	OG Lse.	A 16368	8/4/1981		Eff. 9/1/1981; Term. 9/1/1983 OG Sim. 8/84	
34																	1 thru 16	6S 25E	OG Lse.	A 11720	5/29/1981		Eff. 6/1/1981	
17							x	x	x	x	x	x												
18	x	x	x	x	x	x			x	x	x	x	x	x	x	x	1 thru 4							
19	x	x	x	x	x	x			x	x	x	x	x	x	x	x	1 thru 4							
20																		All						
28	x	x	x	x	x	x	x	x	x	x	x	x	x	x	x	x		2464.08	OG Lse.	A 11729	5/29/1981		Eff. 6/1/1981	
16																		All	0. Opening to entry	PHX 075765	9/18/1981			
3							x	x									6							
10					x	x			x	x	x													
11													x											
14					x	x			x	x	x							5S 26E	OG Lse.	A 16797	9/28/1981		Eff. 10/1/1981; Term. 10/1/1983 OG Sim. 8/84	
3							x				x						3							
10					x		x		x	x														
11							x	x	x															
14					x		x		x	x								5S 26E	OG Lse.	A 17115	11/20/1981		Eff. 12/1/1981; Term. 12/1/1983 OG Sim. Oct 1, 1984	
32																	3,4	76.1	0. Cl. Rec. & PP	A 17415	11/10/1981	12/18/1981	Cl. Term. 6/27/1983, suitable for disposal;	
4	x	x			x	x	x	x	x	x	x	x	x	x	x	x	1 thru 4							
5							x		x	x	x	x	x	x	x	x								
8	x	x	x	x									x	x	x	x			See Remarks				E 1/2 NW 1/4, E 1/2 NW 1/4, W 1/2 NW 1/4, W 1/2 NE 1/4 SW 1/4, E 1/2 NW 1/4 SW 1/4;	
9																		All						
17	x	x	x	x	x	x	x	x					x	x	x	x		2467.32	OG Lse.	A 17678	4/8/1982		Eff. 5/1/1982; Term. 5/2/1983 OG Sim. Sep. 1983	
32																	3,4	76.10	Notice of Realty Action - SX	A 19271	7/9/1984	8/30/1984	Seg. from mining; to terminate 7/8/1986	
4	x	x			x	x	x	x	x	x	x	x	x	x	x	x	1 thru 4							
5							x		x	x	x	x	x	x	x	x								
8	x	x	x	x									x	x	x	x			See Remarks				E 1/2 NW 1/4, E 1/2 NW 1/4, W 1/2 NW 1/4, W 1/2 NE 1/4 SW 1/4, E 1/2 NW 1/4 SW 1/4;	
9																		All						
17	x	x	x	x	x	x	x	x					x	x	x	x		2467.32	OG Lse.	A 19205	7/17/1984	8/7/1984	Eff. 8/1/1984; Relinq. 1/28/85; OG Sim. Oct 1985;	
2							x																	
3																			See Remarks				N 1/2 SE 1/4 SE 1/4, SW 1/4 NE 1/4 SE 1/4, S 1/2 NW 1/4 SE 1/4, N 1/2 SW 1/4;	
4	x	x			x		x												See Remarks				NE 1/4 NE 1/4 SE 1/4;	
5																	1	6.151	R/W Powerline	A-20635	3/13/1985	10/29/1985	To Terminate 3/12/2005;	
32																	3,4		SX Patent	02-85-0055	6/28/1985	1/3/1986	(A 18943 & A 19271)	
32	x	x	x	x			x		x	x							5, 510		Ld Tp 4S 23E	WD to U.S.	A-21088	7/30/1987	3/15/1988	
31	x	x	x	x			x		x	x							5, 12	6.41	R/W Road	A-22944	9/14/1987	5/18/1988	Perpetual. In par. 11, 12 the mineral estate will be opened to location under the	
32	x	x	x	x			x		x	x							5		Ld Tp 4S 23E	Opening Order	A-21081	12/10/1987	3/28/1988	At 10:am on January 11, 1988 the mineral estate will be opened to location under the United States mining laws and to mineral leasing laws.

U.S. GEOLOGICAL SURVEY

B.L.M. AZ STATE OFFICE
 8300 NOV 16 PM 3:57
 PHOENIX, ARIZONA